Oscar Leeser Mayor

Tommy Gonzalez City Manager



CITY COUNCIL
Brian Kennedy, District 1
Alexsandra Annello, District 2
Cassandra Hernandez, District 3
Joe Molinar, District 4
Isabel Salcido, District 5
Art Fierro, District 6
Henry Rivera, District 7
Chris Canales, District 8

NOTICE OF WORK SESSION OF THE EL PASO CITY COUNCIL

January 30, 2023 COUNCIL CHAMBERS, CITY HALL, 300 N. CAMPBELL AND VIRTUALLY 9:05 AM

Teleconference phone number 1-915-213-4096
Toll free number: 1-833-664-9267
Conference ID: 483-688-916#

Notice is hereby given that a Work Session of the City Council of the City of El Paso will be conducted on January 30, 2023 at 9:05 A.M. Members of the public may view the meeting via the following means:

Via the City's website. http://www.elpasotexas.gov/videos Via television on Citv15.

YouTube: https://www.youtube.com/user/cityofelpasotx/videos

In compliance with the requirement that the City provide two-way communication for members of the public, members of the public may communicate with Council during public comment, and regarding agenda items by calling the following number:

1-915-213-4096 or Toll free number: 1-833-664-9267

At the prompt please enter Conference ID: 483-688-916#

The public is strongly encouraged to sign up to speak on items on this agenda before the start of this meeting on the following link:

https://elpasotx.seamlessdocs.com/f/SpeakerSignUpFormItem

The following members of City Council will be present via video conference:

A quorum of City Council must participate in the meeting.

AGENDA

| 1. | Presentation and discussion by the COVID-19 Response and Recovery Cross-Functional Team providing information on key activities, efforts, and processes | | | | | |
|----|---|--|---------------|--|--|--|
| | 1. | Overview (Tommy Gonzalez) | | | | |
| | 2. | City Attorney Overview (Karla Nieman) a) State Disaster Declaration b) Emergency Ordinances c) Greg Abbott, in his official capacity as Governor of Texas v. City of El Paso & Statewide Mask Mandate Litigation d) Additional Updates | | | | |
| | 3. | Team Lead Report: a) Health Focus (Hector Ocaranza, M.D.) i. COVID-19 update ii. Influenza Update iii. RSV Update | | | | |
| | 4. | City Manager Wrap-up (Tommy Gonzalez) | | | | |
| | All Dis | stricts anager's Office, Chief Mario M. D'Agostino, (915) 212-5605 | | | | |
| 2. | | ssion and action on an Emergency Ordinance re-enacting Emergency ance No. 019035 extending a Disaster Declaration due to a Public Health gency. | 23-109 | | | |
| | All Dis | stricts anager's Office, Chief Mario D'Agostino, (915) 212-5605 | | | | |
| 3. | Discussion and action on an Emergency Ordinance re-enacting Emergency Ordinance No. 019036 instituting emergency measures, as re-enacted, restated and amended by Emergency Ordinance No. 019151; and further re-enacted and amended by Emergency Ordinance Nos. 019156, 019169, 019191 and 019284; penalty as provided in section 8. | | <u>23-110</u> | | | |
| | All Districts City Manager's Office, Chief Mario D'Agostino, (915) 212-5605 | | | | | |
| 4. | Ordina | esion and action on an Emergency Ordinance re-enacting Emergency ance No. 019241; allowing temporary uses on the public right of way and be property by suspending various City Ordinances; Penalty as provided in an 6. | <u>23-176</u> | | | |
| | | All Districts Capital Improvement Department, Sam Rodriguez, (915) 212-0065 | | | | |
| 5. | | ssion and action on an Emergency Ordinance extending Emergency ance No. 019333 authorizing the City Manager to assign humanitarian and | <u>23-179</u> | | | |

public safety crisis resulting from a mass migration through El Paso.

All Districts

City Manager's Office, Chief Mario D'Agostino, (915) 212-5605

6. Presentation, discussion and action by the City Manager's Office and Office of Emergency Management providing information on key activities, efforts, and processes related to the migrant crisis and processes related to the migrant crisis:

23-178

- 1. That the City Council ratify the expenditure of \$602,175.78 associated with 2023-0305 Migrant Shelter Operations from December 28, 2022 through January 17, 2023; and
- 2. That the City Manager or designee be granted broad authority to take all action and execute all documents necessary to effectuate the intent of the Resolution.

All Districts

City Manager's Office, Chief Mario D'Agostino, (915) 212-5605 Fire, Chief Jonathan P. Killings, (915) 493-5609

7. Discussion and action on a Resolution for City Council to approve the Community Progress Bond 3-Year Rollout that includes projects identified in Exhibit "A" which includes the Top 50 arterials and discussion of the Residential Streets to undergo resurfacing. [POSTPONED FROM 01-17-2023]

23-93

All Districts

Capital Improvement Department, Yvette Hernandez, (915) 212-0065

8. Presentation, discussion and action on the 88th Regular Session of the Texas State Legislature.

23-174

All Districts

Economic and International Development, Lindsey Adams, (915) 212-1622 Economic and International Development, Elizabeth Triggs, (915) 212-0094

9. Update on strategic plan efforts in economic development, specifically in implementing ways to expand El Paso's tax base, increase wages, provide quality job growth, and create high-paying career pathways through the development of a regional advanced manufacturing industry cluster, including an update on the development of the El Paso Makes: Innovation Factory for an Advanced Manufacturing District located at the El Paso International Airport.

23-146

District 3

Economic and International Development, Elizabeth K. Triggs, (915) 212-1617 Airport, Sam Rodriguez, (915) 212-7301

10. Discussion and action on a Resolution that the Director of Aviation for the City of El Paso International Airport is authorized to sign a letter of support directed to the Secretary of the Department of Transportation providing that the City of El Paso strongly supports the Department of Transportation approval of the Joint Application for Approval of and Antitrust Immunity for Commercial Alliance Agreement proposal submitted by Allegiant Air and Viva Aerobus regarding

<u>23-157</u>

transborder air service between the United States and Mexico for the region of El Paso.

All Districts

Airport, Sam Rodriguez, (915) 212-7301

EXECUTIVE SESSION

The following members of City Council will be present via video conference:

The City Council of the City of El Paso may retire into EXECUTIVE SESSION pursuant to Section 3.5A of the El Paso City Charter and the Texas Government Code, Chapter 551, Subchapter D, to discuss any of the following: (The items listed below are matters of the sort routinely discussed in Executive Session, but the City Council of the City of El Paso may move to Executive Session any of the items on this agenda, consistent with the terms of the Open Meetings Act and the Rules of City Council.) The City Council will return to open session to take any final action and may also, at any time during the meeting, bring forward any of the following items for public discussion, as appropriate.

| Section 551.071 | CONSULTATION WITH ATTORNEY |
|-----------------|--|
| Section 551.072 | DELIBERATION REGARDING REAL PROPERTY |
| Section 551.073 | DELIBERATION REGARDING PROSPECTIVE GIFTS |
| Section 551.074 | PERSONNEL MATTERS |
| Section 551.076 | DELIBERATION REGARDING SECURITY DEVICES OR SECURITY AUDITS |
| Section 551.087 | DELIBERATION REGARDING ECONOMIC DEVELOPMENT NEGOTIATIONS |
| Section 551.089 | DELIBERATION REGARDING SECURITY DEVICES OR SECURITY AUDITS; CLOSED |
| | MEETING |

Goal 6: Set the Standard for Sound Governance and Fiscal Management

Discussion and action on the following:

| EX1. | Rojo, Rocio Guadalupe v. City of El Paso. Matter No. 20-1036-3347.001 (551.071) | <u>23-156</u> |
|------|--|---------------|
| | City Attorney's Office, Rolando Morales, (915) 212-0033 | |
| EX2. | Holguin, Annaelisa v. City of El Paso. Matter No. 18-1007-2255 (551.071) | <u>23-160</u> |
| | City Attorney's Office, Carlos GomezBaca, (915) 212-0033 | |
| EX3. | Economic Incentives for a Distribution Company located in the City of El Paso (23-1007-3025) (551.087) | <u>23-164</u> |
| | Economic and International Development, Elizabeth Triggs, (915) 212-0095 | |
| EX4. | Economic Incentives for Company Expansion and Headquarters to be located in the City of El Paso (23-1007-3023) (551.087) | <u>23-166</u> |

Economic and International Development, Elizabeth Triggs, (915) 212-0095

EX5. Economic Incentives for the expansion of a Manufacturing Company located in the City of El Paso (23-1007-3024) (551.087)

Economic and International Development, Elizabeth Triggs, (915) 212-0095

EX6. Economic Incentives for an Infill Development located in Downtown El Paso. Matter No. 21-1007-2802 (551.087)

Economic and International Development, Elizabeth Triggs, (915) 212-0095

ADJOURN

NOTICE TO THE PUBLIC:

If you need Spanish Translation Services, you must email CityClerk@elpasotexas.gov at least 72 hours in advance of the meeting.

ALL REGULAR CITY COUNCIL AGENDAS ARE PLACED ON THE INTERNET THURSDAY PRIOR TO THE MEETING AT THE ADDRESS BELOW:

http://www.elpasotexas.gov/

Legislation Text

File #: 23-145, Version: 1

CITY OF EL PASO, TEXAS LEGISTAR AGENDA ITEM SUMMARY FORM

DISTRICT, DEPARTMENT, CONTACT INFORMATION:

Please choose District and Department from drop down menu. Please post exactly as example below. No Title's, No emails. Please use ARIAL 10 Font.

All Districts

City Manager's Office, Chief Mario M. D'Agostino, (915) 212-5605

AGENDA LANGUAGE:

This is the language that will be posted to the agenda. Please use ARIAL 11 Font.

Presentation and discussion by the COVID-19 Response and Recovery Cross-Functional Team providing information on key activities, efforts, and processes

- 1. Overview (Tommy Gonzalez)
- 2. City Attorney Overview (Karla Nieman)
 - a) State Disaster Declaration
 - b) Emergency Ordinances
 - c) Greg Abbott, in his official capacity as Governor of Texas v.
 City of El Paso & Statewide Mask Mandate Litigation
 - d) Additional Updates
- Team Lead Report:
 - a) Health Focus (Hector Ocaranza, M.D.)
 - i. COVID-19 update
 - ii. Influenza Update
 - iii. RSV Update
- 4. City Manager Wrap-up (Tommy Gonzalez)

CITY OF EL PASO, TEXAS AGENDA ITEM DEPARTMENT HEAD'S SUMMARY FORM

DEPARTMENT: City Manager's Office

AGENDA DATE: January 30, 2023

CONTACT PERSON NAME AND PHONE NUMBER: Deputy City Manager/Chief Mario M.

D'Agostino (915) 212-5605

DISTRICT(S) AFFECTED: All Districts

SUBJECT:

Presentation and discussion by the COVID-19 Response and Recovery Cross-Functional Team providing information on key activities, efforts, and processes.

- 1. Overview (Tommy Gonzalez)
- 2. City Attorney Overview (Karla Nieman)
 - a) State Disaster Declaration
 - b) Emergency Ordinances
 - c) Greg Abbott, in his official capacity as Governor of Texas v. City of El Paso & Statewide Mask Mandate Litigation
 - d) Additional Updates
- 3. Team Lead Report:
 - a) Health Focus (Hector Ocaranza, M.D.) i-COVID-19 ii-Influenza iii-RSV
- 4. City Manager Wrap-up (Tommy Gonzalez)

BACKGROUND / DISCUSSION:

The COVID-19 Response+ Recovery Cross-Functional Team is comprised of multi-disciplinary teams focused on the continued planning, development and implementation of actions supporting key impact areas. Ongoing updates will be provided to share key information and key upcoming items.

PRIOR COUNCIL ACTION: N/A

AMOUNT AND SOURCE OF FUNDING: N/A

BOARD / COMMISSION ACTION:

Enter appropriate comments or N/A

DEPARTMENT HEAD:



COVID-19 Response + Recovery

Cross-Functional Team Update

1.30.23

Table of Contents

- 1. Overview (Tommy Gonzalez)
- 2. City Attorney Overview (Karla Nieman)
 - a) State Disaster Declaration
 - **b) Emergency Ordinances**
 - c) Greg Abbott, in his official capacity as Governor of Texas v. City of El Paso & Statewide Mask Mandate Litigation
 - d) Additional Updates
- 3. Team Lead Report:
 - a) Health Focus (Hector Ocaranza, M.D.) i-COVID-19
 - ii-Influenza
 - iii-RSV
- 4. City Manager Wrap-up (Tommy Gonzalez)



1. Overview

Tommy Gonzalez



2. City Attorney Overview

January 30, 2023

Overview

City Attorney Overview

- 1. State Disaster Declaration
- 2. Emergency Ordinances
- 3. Greg Abbott, in his official capacity as Governor of Texas v. City of El Paso & Statewide Mask Mandate Litigation
- 4. Additional Updates



Karla Nieman



State Disaster Declaration

MARCH 13, 2020

Governor Abbott issues Disaster Declaration

JANUARY 15, 2023

Governor Abbott renewed COVID19 Disaster
Declaration

Governor Abbott renews COVID-19
Disaster Declaration

FEBRUARY 14, 2023*

*Anticipate Governor Abbott will renew his Disaster Declaration February 14, 2023.





Emergency Ordinances

| Ordinance | Adoption Date | Most Recent Re- enactment | Expires |
|---|---------------|------------------------------|----------|
| Disaster Declaration Ord. No. 019035 | 3/17/2020 | 1/3/2023 | 2/2/2023 |
| Emergency Measures Ord. No. 019036 | 3/17/2020 | 1/3/2023 | 2/2/2023 |
| Public Right of Way Ord. No. 019241 | 10/11/2021 | 1/3/2023 | 2/2/2023 |



Greg Abbott, in his official capacity as Governor of Texas v. City of El Paso & Statewide Mask Mandate Litigation

Texas Courts of Appeal

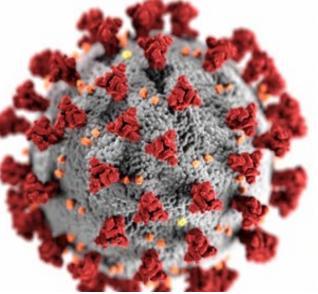




Additional Updates- Federal Emergency Declaration

- On January 11, 2023, HHS renewed its determination that a public health emergency exists.
- The determination is extended another 90 days.









Texas Supreme Court 59th Emergency Orders Regarding the COVID-19 State of Disaster

- On December 30, 2022, the Texas Supreme Court issued its 59th Emergency Order Regarding the COVID-19 State of Disaster
 - Continues allowing courts to use reasonable efforts to conduct proceedings remotely
 - Effective as of January 1, 2023 and remains until January 31, 2023











Texas Supreme Court 59th Emergency Orders regarding the COVID-19 State of Disaster

- · Currently, four of the five elected judges at the Municipal Court are requiring parties to be present at hearings
 - Court 1 and Temp court continue to allow virtual appearances
- The probate, county, and district courts will continue to use a mixture of virtual and in-person appearances depending on the type of hearing.
 - · All jury trials are done in-person







Additional Updates –COVID-19 Prosecution Update

Trial Settings on COVID-19 Citations through 1/25/2023 in all 5 Municipal Courts

433 Trial Settings

34 Trials (18 Guilty)

142 Pleas

55 Reset

49 Warrants

153 Dismissed





3. Team Lead Report



a. Health Focus

i- COVID-19 Update

ii- Influenza Update

iii- RSV Update

Hector I. Ocaranza, M.D.



COVID-19 Update

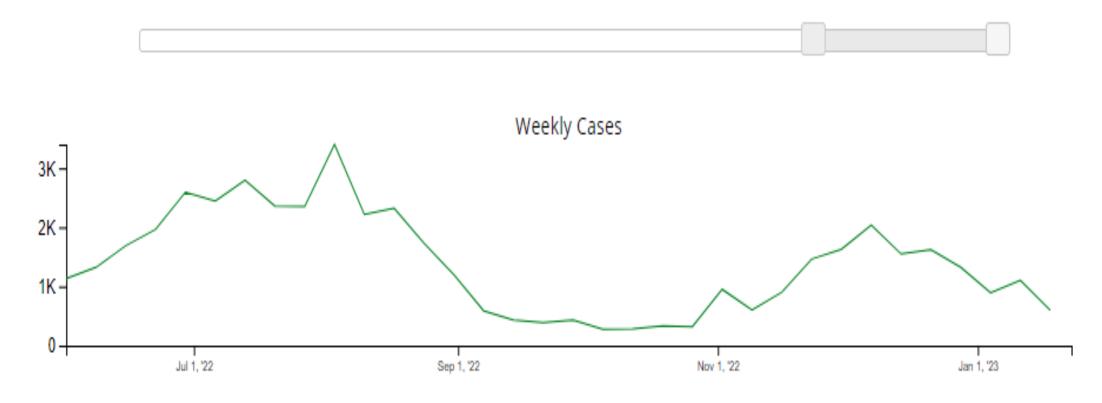
- Currently at Medium community Level
- New Cases not increasing after holidays, but number are only a small fraction
- Hospitalizations remain stable and not increasing
- Recommend testing those people who are symptomatic
- Strongly recommend and encourage people to get the bivalent booster as a way to prevent hospitalization
- COVID-19 Pandemic continues to evolve and will continue learning





Wed Jun 01 2022 - Tue, Jan 24th 2023

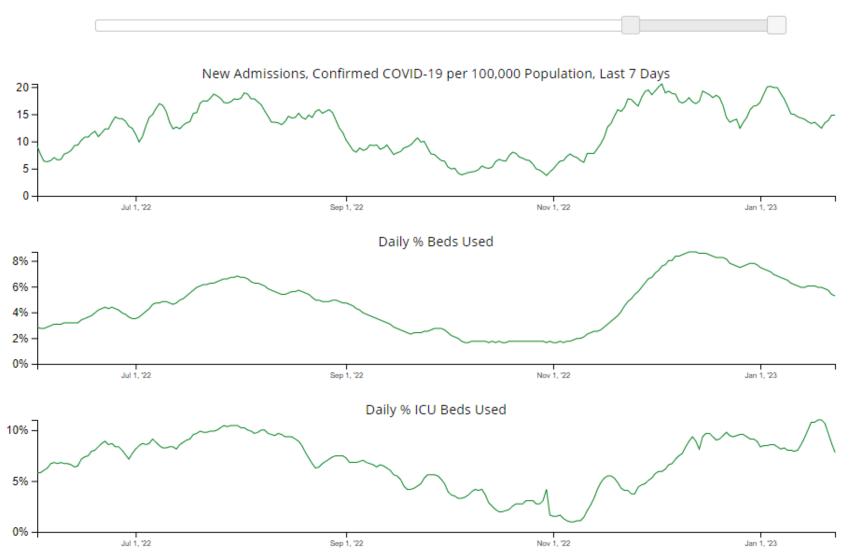
Use slider to update time series chart





Thu Jun 02 2022 - Tue, Jan 24th 2023

Use slider to update time series chart

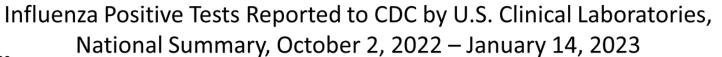


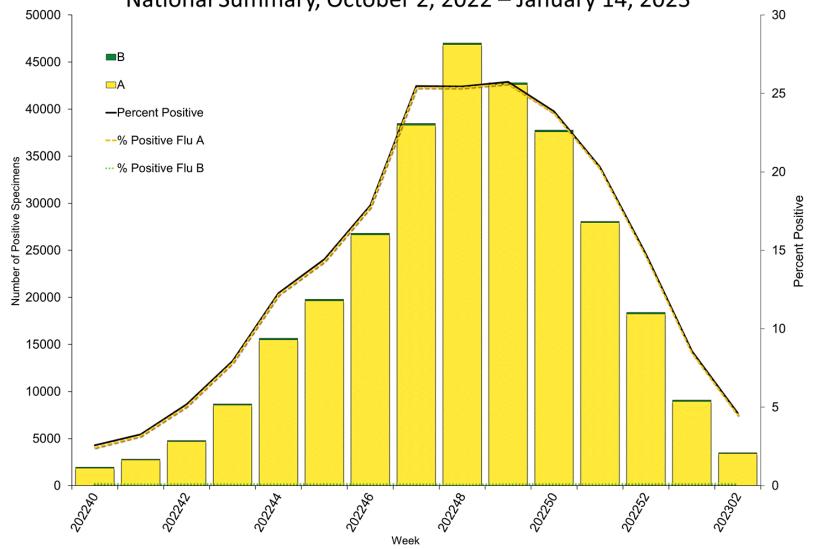


Influenza

- Continue seeing Influenza activity but is decreasing across the country and state
- Influenza A continue to be the predominant type
- Expecting to continue to see Influenza activity throughout our community but at slower pace
- Hospitals have been able to care for patients with respiratory conditions through available staffed beds
- Is best to stay healthy practicing prevention

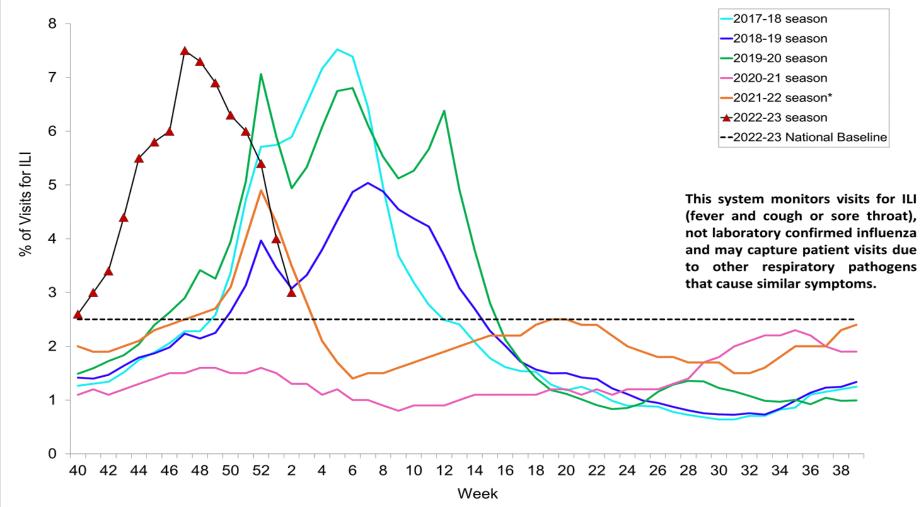






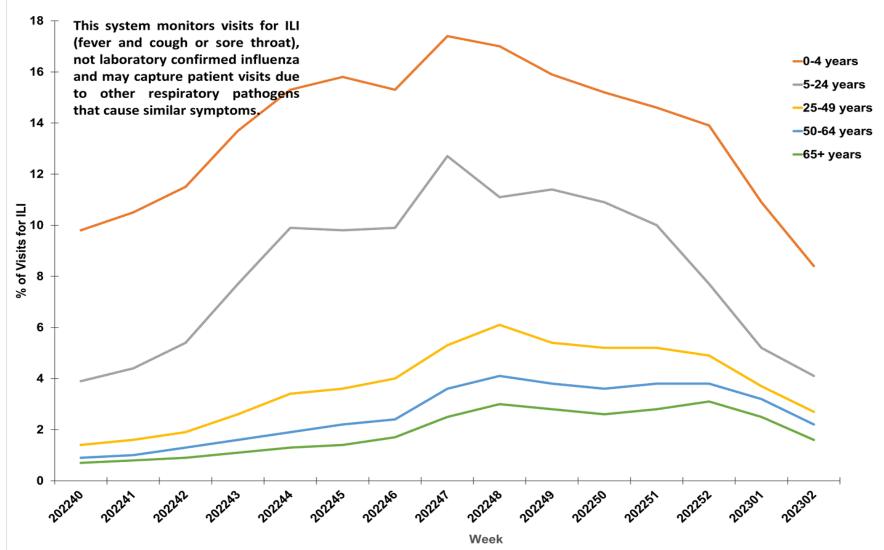


Percentage of Outpatient Visits for Respiratory Illness Reported By The U.S. Outpatient Influenza-like Illness Surveillance Network (ILINet), Weekly National Summary, 2022-2023* and Selected Previous Seasons



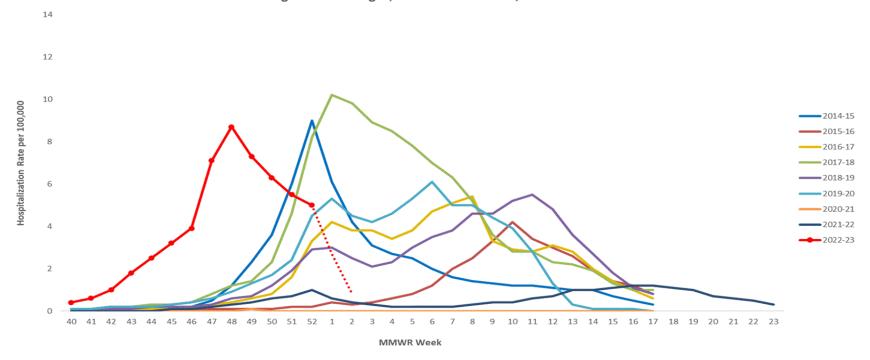


Percentage of Outpatient Visits for Respiratory Illness by Age Group Reported by the U.S. Outpatient Influenza-like Illness Surveillance Network (ILINet), Weekly National Summary, October 2, 2022-January 14, 2023*



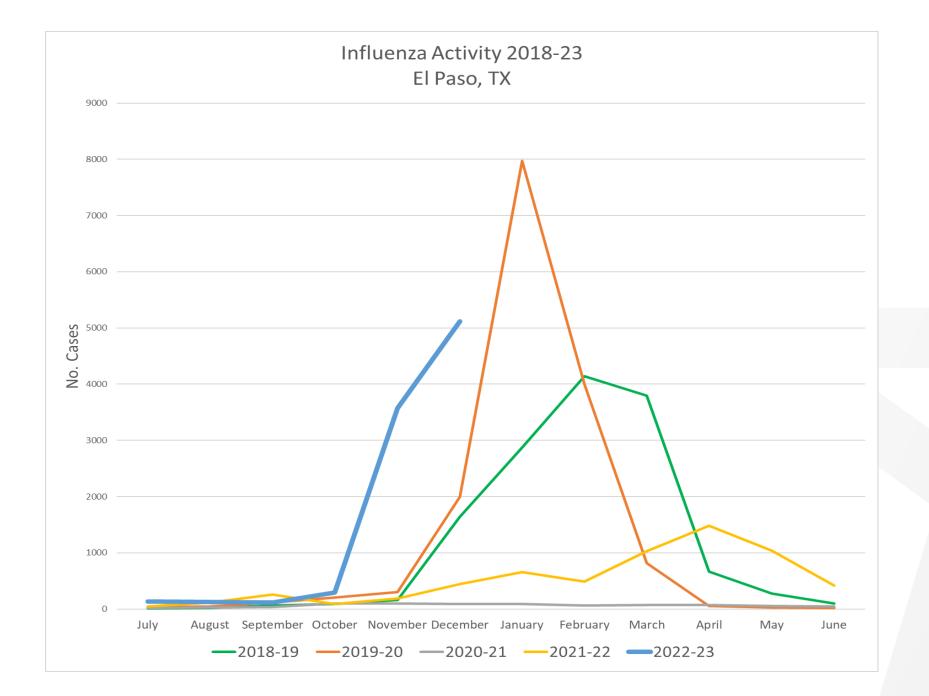






^{**}In this figure, weekly rates for all seasons prior to the 2022-23 season reflect end-of-season rates. For the 2022-23 season, rates for recent hospital admissions are subject to reporting delays and are shown as a dashed line for the current season. As hospitalization data are received each week, prior case counts and rates are updated accordingly.







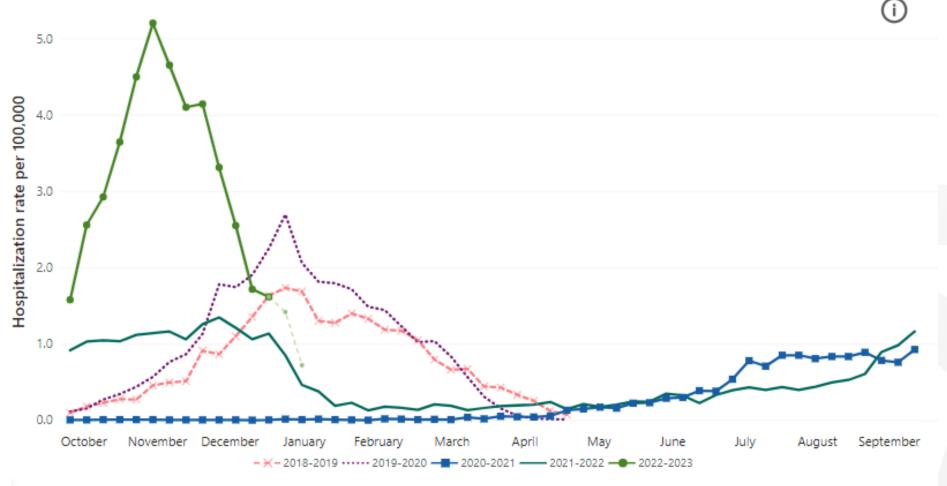


Respiratory Syncytial Virus (RSV)

- RSV activity has been declining
- Hospitalizations due to RSV also declined
- Expecting to continue to see RSV activity but at slower rates
- Very young children/infants and elderly continue to be the groups mostly affected
- Children at daycares are at higher risk
- Good hygiene is the best tool to prevent infections



Rates of RSV-Associated Hospitalization, all seasons



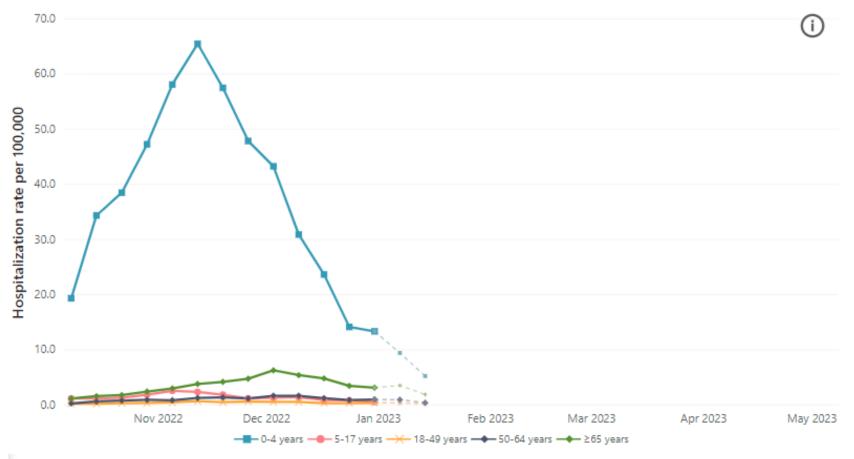
Surveillance Month

Data last updated: 01/18/2023 | **Accessibility:** Hover over graph area to display options such as show data as table and copy visual. Note: Al/AN, American Indian or Alaska Native; A/PI, Asian and Pacific Islander.



RSV Hospitalization by Age Group

Rates of RSV-Associated Hospitalization, 2022-2023 (All ages)



Surveillance Month

Data last updated: 01/18/2023 | Accessibility: Hover over graph area to display options such as show data as table and copy visual.





4. City Manager Wrap-up

Tommy Gonzalez



Thank you!

El Paso, TX

Legislation Text

File #: 23-109, Version: 1

CITY OF EL PASO, TEXAS LEGISTAR AGENDA ITEM SUMMARY FORM

DISTRICT, DEPARTMENT, CONTACT INFORMATION:

Please choose District and Department from drop down menu. Please post exactly as example below. No Title's, No emails. Please use ARIAL 10 Font.

All Districts

City Manager's Office, Chief Mario D'Agostino, (915) 212-5605

AGENDA LANGUAGE:

This is the language that will be posted to the agenda. Please use ARIAL 11 Font.

Discussion and action on an Emergency Ordinance re-enacting Emergency Ordinance No. 019035 extending a Disaster Declaration due to a Public Health Emergency.

CITY OF EL PASO, TEXAS AGENDA ITEM DEPARTMENT HEAD'S SUMMARY FORM

AGENDA DATE: January 30, 2023

PUBLIC HEARING DATE: January 30, 2023

CONTACT PERSON NAME AND PHONE NUMBER: Mario M. D'Agostino, DCM (915) 212-5605

DISTRICT(S) AFFECTED: All Districts

STRATEGIC GOAL: Goal 6. Set the standard for sound governance and fiscal management.

SUBGOAL: 6.8 Support transparent and inclusive government.

SUBJECT:

Discussion and action on an Emergency Ordinance re-enacting Emergency Ordinance no. 019035 extending a Disaster Declaration due to a Public Health Emergency.

BACKGROUND / DISCUSSION:

Emergency Ordinance No. 019423 which re-enacts Emergency Ordinance No. 019035 is set to expire on February 2, 2023;

PRIOR COUNCIL ACTION:

since March 2020, El Paso City Council has re-enacted Emergency Ordinance No. 019035 monthly, with the most recent re-enactment taking place on January 3, 2023; and

AMOUNT AND SOURCE OF FUNDING:

None.

HAVE ALL AFFECTED DEPARTMENTS BEEN NOTIFIED? ☑ YES ☐ NO

PRIMARY DEPARTMENT: Fire Department

SECONDARY DEPARTMENT: Department of Public Health

DEPARTMENT HEAD:

| ORDINANCE | NO. | |
|------------------|-----|--|
| | | |

AN EMERGENCY ORDINANCE RE-ENACTING EMERGENCY ORDINANCE NO. 019035 EXTENDING A DISASTER DECLARATION DUE TO A PUBLIC HEALTH EMERGENCY

WHEREAS, on March 13, 2020, the Governor of the State of Texas declared a state of disaster and the President of the United States of America declared a national emergency in relation to COVID-19; and

WHEREAS, on March 13, 2020, the Mayor signed a Local Emergency Declaration and requested the aid of the State Government pursuant to Texas Government Code Section 418.108; and

WHEREAS, pursuant to El Paso City Code Section 2.48.020(C), a local state of disaster declaration may not be continued or renewed for a period in excess of seven days except by or with the consent of City Council; and

WHEREAS, City Charter Section 3.10 allows for the City Council to adopt an emergency ordinance to meet a public emergency affecting life, health, property or the public peace; and

WHEREAS, on March 17, 2020, the City Council adopted Emergency Ordinance No. 019035, Extending a Disaster Declaration Due to a Public Health Emergency; and

WHEREAS, since March 2020, El Paso City Council has re-enacted Emergency Ordinance No. 019035 monthly, with the most recent re-enactment taking place on January 3, 2023; and

WHEREAS, despite local COVID-19 cases continuing to decline, the risk of contracting COVID-19 remains and new variants of the virus are expected to arise; and

WHEREAS, as of January 19, 2023, the number of new COVID-19 active cases reported in El Paso is 152 and the cumulative number is 306,516; and

WHEREAS, pursuant to City Charter Section 3.10, every emergency ordinance shall stand repealed automatically as of the 31st day following the date on which it was adopted, but may be re-enacted to continue a Disaster Declaration; and

WHEREAS, Emergency Ordinance No. 019423 which re-enacts Emergency Ordinance No. 019035 is set to expire on February 2, 2023;

WHEREAS, the condition necessitating a declaration of a state of disaster continues to exist.

NOW THEREFORE, BE IT ORDAINED BY THE CITY COUNCIL OF EL PASO, **TEXAS:**

- 1. That the state of disaster proclaimed for the City of El Paso by the Mayor on March 13, 2020, and extended by Emergency Ordinance No. 019035, is hereby re-enacted and shall continue for thirty (30) days unless re-enacted in accordance with City Charter Section 3.10 or until terminated by City Council, whichever is sooner.
- 2. This ordinance is adopted as an emergency measure with the unanimous vote of the City

| Council Representatives present and t Section 3.10. | Council Representatives present and the consent of the Mayor and pursuant to City Charter Section 3.10. | | |
|---|---|--|--|
| PASSED AND ADOPTED, this | PASSED AND ADOPTED, this day of January 2023. | | |
| | THE CITY OF EL PASO, TEXAS | | |
| ATTEST: | Oscar Leeser Mayor | | |
| Laura D. Prine City Clerk | | | |
| APPROVED AS TO FORM: | APPROVED AS TO CONTENT: | | |
| Karla M. Nieman City Attorney | Mario M. D'Agostino Deputy City Manager Public Health & Safety | | |

El Paso, TX

Legislation Text

File #: 23-110, Version: 1

CITY OF EL PASO, TEXAS LEGISTAR AGENDA ITEM SUMMARY FORM

DISTRICT, DEPARTMENT, CONTACT INFORMATION:

Please choose District and Department from drop down menu. Please post exactly as example below. No Title's, No emails. Please use ARIAL 10 Font.

All Districts

City Manager's Office, Chief Mario D'Agostino, (915) 212-5605

AGENDA LANGUAGE:

This is the language that will be posted to the agenda. Please use ARIAL 11 Font.

Discussion and action on an Emergency Ordinance re-enacting Emergency Ordinance No. 019036 instituting emergency measures, as re-enacted, restated and amended by Emergency Ordinance No. 019151; and further re-enacted and amended by Emergency Ordinance Nos. 019156, 019169, 019191 and 019284; penalty as provided in section 8.

CITY OF EL PASO, TEXAS AGENDA ITEM DEPARTMENT HEAD'S SUMMARY FORM

AGENDA DATE: January 30, 2023

PUBLIC HEARING DATE: January 30, 2023

CONTACT PERSON NAME AND PHONE NUMBER: Mario M. D'Agostino, DCM (915) 212-5605

DISTRICT(S) AFFECTED: All Districts

STRATEGIC GOAL: Goal 6. Set the standard for sound governance and fiscal management.

SUBGOAL: 6.8 Support transparent and inclusive government.

SUBJECT:

Discussion and action on an Emergency Ordinance re-enacting Emergency Ordinance no. 019036 instituting emergency measures, as re-enacted, restated and amended by Emergency Ordinance no. 019151; and further re-enacted and amended by Emergency Ordinance nos. 019156, 019169, 019191 and 019284; penalty as provided in section 8.

BACKGROUND / DISCUSSION:

the City Council desires to re-enact Emergency Ordinance No. 019036, as re-enacted, restated and amended on March 16, 2021 through Emergency Ordinance No. 019151, as further re-enacted and amended on March 29, 2021 through Emergency Ordinance No. 019156, as further re-enacted and amended on April 26, 2021 through Emergency Ordinance No. 019169, as further re-enacted and amended on May 24, 2021 through Emergency Ordinance No. 019191, as further re-enacted and amended on January 31, 2022 through Emergency Ordinance No. 019284, which shall remain in effect for thirty days or until otherwise terminated, re-enacted, or superseded by a conflicting El Paso Local Health Authority order, or state or federal law or order.

PRIOR COUNCIL ACTION:

Since March 2020, City Council has re-enacted Emergency Ordinance No. 019036 monthly, with the most recent re-enactment, re-statement and amendment taking place on March 16, 2021, and with the most recent re-enactment taking place on January 3, 2023; and

AMOUNT AND SOURCE OF FUNDING:

None.

| ************************************** | | |
|--|-----------------------------|--|
| SECONDARY DEPARTMENT: | Department of Public Health | |
| PRIMARY DEPARTMENT: | Fire Department | |
| HAVE ALL AFFECTED DEPARTMENTS BEEN NOTIFIED? ⊠ YES □NO | | |

DEPARTMENT HEAD:

M modi

| ORDINANCE NO | • |
|---------------------|---|
| | |

AN EMERGENCY ORDINANCE RE-ENACTING EMERGENCY ORDINANCE NO. 019036 INSTITUTING EMERGENCY MEASURES, AS RE-ENACTED, RESTATED AND AMENDED BY EMERGENCY ORDINANCE NO. 019151; AND FURTHER RE-ENACTED AND AMENDED BY EMERGENCY ORDINANCE NOS. 019156, 019169, 019191 AND 019284; PENALTY AS PROVIDED IN SECTION 8

WHEREAS, on March 13, 2020, the Governor of the State of Texas declared a state of disaster and the President of the United States of America declared a national emergency in relation to COVID-19; and

WHEREAS, by proclamation issued on March 13, 2020, the Mayor declared a local state of disaster for the City of El Paso resulting from a public health emergency; and

WHEREAS, on March 17, 2020, the City Council, pursuant to City Charter Section 3.10, adopted Emergency Ordinance No. 019036 to meet a public emergency affecting life, health, property or the public peace; and

WHEREAS, since March 2020, City Council has re-enacted Emergency Ordinance No. 019036 monthly, with the most recent re-enactment, re-statement and amendment taking place on March 16, 2021, and with the most recent re-enactment taking place on January 3, 2023; and

WHEREAS, pursuant to City Charter Section 3.10, every emergency ordinance shall stand repealed automatically as of the 31st day following the date on which it was adopted, but may be re-enacted if the emergency still exists; and

WHEREAS, a disaster continues to exist and requires that certain emergency measures be taken to meet a public emergency affecting life, health, property or the public peace; and

WHEREAS, the City Council desires to re-enact Emergency Ordinance No. 019036, as re-enacted, restated and amended on March 16, 2021 through Emergency Ordinance No. 019151, as further re-enacted and amended on March 29, 2021 through Emergency Ordinance No. 019156, as further re-enacted and amended on April 26, 2021 through Emergency Ordinance No. 019169, as further re-enacted and amended on May 24, 2021 through Emergency Ordinance No. 019191, as further re-enacted and amended on January 31, 2022 through Emergency Ordinance No. 019284, which shall remain in effect for thirty days or until otherwise terminated, re-enacted, or superseded by a conflicting El Paso Local Health Authority order, or state or federal law or order.

NOW THEREFORE, BE IT ORDAINED BY THE CITY COUNCIL OF EL PASO, TEXAS:

- 1. Emergency Ordinance No. 019036, as re-enacted, restated and amended by Emergency Ordinance No. 019151, and as further re-enacted and amended by Emergency Ordinance Nos. 019156, 019169, 019191, and 019284, penalty as provided in Section 8, is hereby re-enacted.
- 2. Emergency Ordinance No. 019036, as re-enacted, restated and amended by Emergency Ordinance No. 019151, and further re-enacted and amended by Emergency Ordinance Nos. 019156, 019169, 019191, and 019284, penalty as provided in Section 8, shall remain in full force and effect and continue for thirty (30) days unless re-enacted in accordance with City Charter Section 3.10 or until terminated by the City Council, whichever is sooner.

| Λ | .1: | TAT - | |
|-----|---------|-------|--|
| ()I | dinance | INO. | |

3. This ordinance is adopted as an emergency measure with the unanimous vote of the City Council Representatives present and the consent of the Mayor, pursuant to City Charter Section 3.10. PASSED AND ADOPTED, this ____ day of January 2023. THE CITY OF EL PASO, TEXAS Oscar Leeser Mayor ATTEST: Laura D. Prine City Clerk **APPROVED AS TO FORM:** APPROVED AS TO CONTENT: Karla M. Nieman Mario M. D'Agostino City Attorney Deputy City Manager Public Health & Safety

El Paso, TX

Legislation Text

File #: 23-176, Version: 1

CITY OF EL PASO, TEXAS LEGISTAR AGENDA ITEM SUMMARY FORM

DISTRICT, DEPARTMENT, CONTACT INFORMATION:

Please choose District and Department from drop down menu. Please post exactly as example below. No Title's, No emails. Please use ARIAL 10 Font.

All Districts

Capital Improvement Department, Sam Rodriguez, (915) 212-0065

AGENDA LANGUAGE:

This is the language that will be posted to the agenda. Please use ARIAL 11 Font.

Discussion and action on an Emergency Ordinance re-enacting Emergency Ordinance No. 019241; allowing temporary uses on the public right of way and private property by suspending various City Ordinances; Penalty as provided in Section 6.

CITY OF EL PASO, TEXAS AGENDA ITEM DEPARTMENT HEAD'S SUMMARY FORM

AGENDA DATE: January 30, 2023

PUBLIC HEARING DATE: N/A

CONTACT PERSON(S) NAME AND PHONE NUMBER: Sam Rodriguez, P.E., 212-0065

DISTRICT(S) AFFECTED: All Districts

STRATEGIC GOAL: Goal 6. Set the standard for sound governance and fiscal management

SUBGOAL: Subgoal 6.5. Deliver services timely and effectively with focus on continual improvement

SUBJECT:

Discussion and action on an Emergency Ordinance re-enacting Emergency Ordinance No. 019241; allowing temporary uses on the public right of way and private property by suspending various city ordinances; Penalty as provided in Section 6.

BACKGROUND / DISCUSSION:

This item is to support restaurants and similar establishments in their efforts to safely operate during the COVID-19 pandemic by further facilitating outdoor service and dining opportunities. To achieve this, this item would re-enact Emergency Ordinance No. 019241 for 30 days to continue the suspension of various sections of the El Paso City Code to facilitate temporary uses on the public right of way and private property and continue the pilot program.

PRIOR COUNCIL ACTION:

March 13, 2020, the Mayor declared a local state of disaster for the City of El Paso resulting from a public health emergency.

March 17, 2020, El Paso City Council adopted Emergency Ordinance No. 019035 extending the City's Disaster Declaration due to a Public Health Emergency. Also on, March 17, 2020, El Paso City Council reenacted its Emergency Ordinance extending the City's Disaster Declaration monthly, with the most recent extension taking place on August 31, 2020.

August 31, 2020, El Paso City Council adopted Emergency Ordinance No. 019091, which suspended various sections of the El Paso City Code to facilitate temporary uses on the public right of way and private property and established a pilot program.

September 28, 2020, El Paso City Council enacted an Emergency Ordinance Re-Enacting Emergency Ordinance No. 019091.

October 27, 2020, El Paso City Council enacted an Emergency Ordinance Re-Enacting Emergency Ordinance No. 019091. Also, City Council approved increasing the fine for all emergency directive violations from \$500 to \$1,000.

November 23, 2020, El Paso City Council enacted an Emergency Ordinance Re-Enacting Emergency Ordinance No. 019091, which included the amendment to increase the fine to \$1,000 (Ordinance No. 019119).

December 14, 2020, January 5, 2021, February 1, 2021, March 1, 2021, March 29, 2021, April 26, 2021, May 24, 2021, June 21, 2021, July 19, 2021, August 16, 2021, El Paso City Council enacted an Emergency Ordinance Re-Enacting Emergency Ordinance No. 019091.

October 11, 2021, El Paso City Council adopted Emergency Ordinance No. 019241, which suspended various sections of the El Paso City Code to facilitate temporary uses on the public right of way and private property and established a pilot program.

November 8, 2021, December 6, 2021, January 4, January 31, February 28, March 28, April 25, May 23, June 21, July 18, August 28, September 12, October 10, and November 7, December 5, 2022, and January 3, 2023. El Paso City Council enacted an Emergency Ordinance Re-Enacting Emergency Ordinance No. 019241.

AMOUNT AND SOURCE OF FUNDING: N/A

HAVE ALL AFFECTED DEPARTMENTS BEEN NOTIFIED? _X__ YES ___NO

PRIMARY DEPARTMENT: Capital Improvement Department

SECONDARY DEPARTMENT: Streets and Maintenance, Planning and Inspections

| ************************************** |
|--|

DEPARTMENT HEAD:

Gvette Hernandez

(If Department Head Summary Form is initiated by Purchasing, client department should sign also)

AN EMERGENCY ORDINANCE RE-ENACTING EMERGENCY ORDINANCE NO. 019241; ALLOWING TEMPORARY USES ON THE PUBLIC RIGHT OF WAY AND PRIVATE PROPERTY BY SUSPENDING VARIOUS CITY ORDINANCES; PENALTY AS PROVIDED IN SECTION 6.

WHEREAS, on March 13, 2020, the Governor of the State of Texas declared a state of disaster and the President of the United States of America declared a national emergency in relation to COVID-19; and

- **WHEREAS**, by proclamation issued on March 13, 2020, the Mayor declared a local state of disaster for the City of El Paso resulting from a public health emergency; and
- **WHEREAS**, on March 17, 2020, El Paso City Council adopted Emergency Ordinance No. 019035 extending the City's Disaster Declaration due to a Public Health Emergency; and
- WHEREAS, since March 2020, El Paso City Council has re-enacted Emergency Ordinance No. 019035, with the most recent re-enactment taking place on January 3, 2023; and
- **WHEREAS,** Governor Abbott has similarly renewed the State's COVID- 19 Disaster Declaration, with the most recent extension taking place on January 15, 2023; and
- **WHEREAS**, El Paso City Charter Section 3.10 allows City Council to adopt an emergency ordinance to meet a public emergency affecting life, health, property, or the public peace; and
- **WHEREAS**, the El Paso City Council desires to support restaurants and similar establishments in their efforts to safely operate during the COVID-19 pandemic by further facilitating outdoor service and dining opportunities; and
- WHEREAS, on October 11, 2021, City Council enacted an Emergency Ordinance Instituting Emergency Measures to Allow Temporary Uses on the Public Right of Way and Private Property by Suspending Various City Ordinances ("Emergency Ordinance No. 019241"); and
- **WHEREAS**, pursuant to City Charter Section 3.10, every emergency ordinance shall stand repealed automatically as of the 31st day following the date on which it was adopted, but may be re-enacted if the emergency still exists; and
- WHEREAS, City Council re-enacted Emergency Ordinance No. 019241, with the most recent re-enaction taking place on January 3, 2023 (Ord. No.019425) ("Re-enacting Ordinance"); and
- **WHEREAS**, a disaster continues to exist and requires that certain emergency measures be taken to meet a public emergency affecting life, health, property or the public peace; and

46

WHEREAS, City Council desires to re-enact its October 11, 2021, Emergency Ordinance No. 019241, which shall take effect immediately, and remain in effect until March 2, 2023 until otherwise terminated, re-enacted, or superseded by a conflicting El Paso Local Health Authority order, or state or federal law or order.

NOW THEREFORE, BE IT ORDAINED BY THE CITY COUNCIL OF EL PASO, TEXAS:

- 1. That Emergency Ordinance No. 019241, is re-enacted and shall remain in full force and continue for thirty (30) days unless re-enacted in accordance with City Charter Section 3.10 or until terminated by the City Council, whichever is sooner;
- 2. This ordinance is adopted as an emergency measure with the unanimous vote of the City Council Representatives present and the consent of the Mayor and pursuant to City Charter Section 3.10.

| PASSED AND ADOPTED, this day of | , 2023. |
|---------------------------------|-----------------------------------|
| | THE CITY OF EL PASO, TEXAS: |
| ATTEST: | Oscar Leeser Mayor |
| Laura D. Prine City Clerk | |
| APPROVED AS TO FORM: | APPROVED AS TO CONTENT: |
| Karla M. Nieman City Attorney | Yvette M. Hernandez City Engineer |

KMN | JSG



Mission

Deliver exceptional services to support a high quality of life and place for our community

Vision

Develop a vibrant regional economy, safe and beautiful neighborhoods and exceptional recreational, cultural and educational opportunities powered by a high performing government

☆ Values

Integrity, Respect, Excellence, Accountability, People



Sun City Safe [streets][business][foodcourt]







Sun City Safe Program:

1. Program Summary

2. Prototypes to pilot program

3. Program Updates

Strategic Goals:

Goal 1: Create an Environment Conducive to Strong Sustainable Economic Development

Goal 2: Set the Standard for a Safe and Secure City

Goal 6: *Set the standard for sound governance and fiscal management*









Proposed Pilot Program:

- Aligns with emergency order duration time, with sunset date or possible extension to be determined
- All eligible streets have been identified by CID planning and S&M that meet criteria
- All private properties may apply for inclusion
- All spaces proposed for public use need to submit for an application, whether private or publicly owned.









• [Streets]: Addressing any use of ROW for safe distancing practices; partial street closure + traffic lane reduction + more sidewalk space = shared streets.



• [Business]: Addressing any use of outdoor space within a private property for a business to offer for safe distancing practices; reduced parking requirements + outdoor seating = increased capacity



• **[Food Court]**: Addressing use of joint outdoor space for multiple restaurants or food trucks to offer their patrons;

closed ROW/shared parking lots + shared outdoor seating = shared increased capacity












- [Streets]: Use of ROW for safe distancing practices for private property owners:
 - Ped-Way (Pedestrian lane) for recreational use, pedestrian or bicycling commuting
 - ROW Cafe— for businesses to offer additional space for their patrons outside their establishment for a partial street closure of a block
 - Parking-parklets for businesses to use on-street parking spaces for additional outside space for patrons














- [Business]: Providing additional use of outdoor space within a private property for business owners
 - Off-street surface or garage parking within their properties for:
 - Additional dining space
 - Queuing for pick-up














- **[Food Court]**: Providing use of joint outdoor space for multiple restaurants or food trucks to offer their patrons
 - Consolidated location on a partial street closure (on ROW)
 - Consolidated location on a shared off-street parking lot (within private property)



Sun City Safe Program Summary:





- Sun City Safe program is coordinated as an expedited permit type in response to COVID 19:
 - Pilot process coordinated with multiple user departments
- City Pilot Prototypes are to test-run initiative and finalize application and administrative process:
 - Ped-lane on Campbell Street (between 3rd st. and 6th st.)
 - ROW Café on Stanton (between Mills and Texas)
- Language in emergency order included to launch Pilot Sun City Safe Program throughout city.
- Coordination with Economic Development to identify funding and economic assistance for applicants was secured through CARES Act, to purchase traffic control inventory.







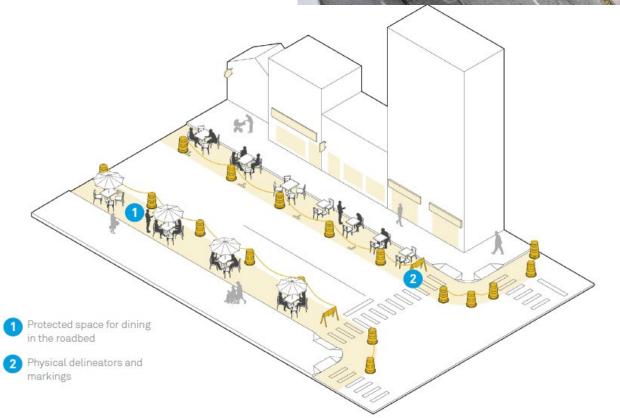


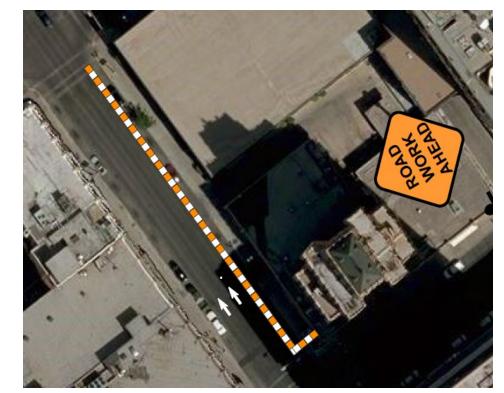
Prototypes

Prototype 1: ROW Cafe







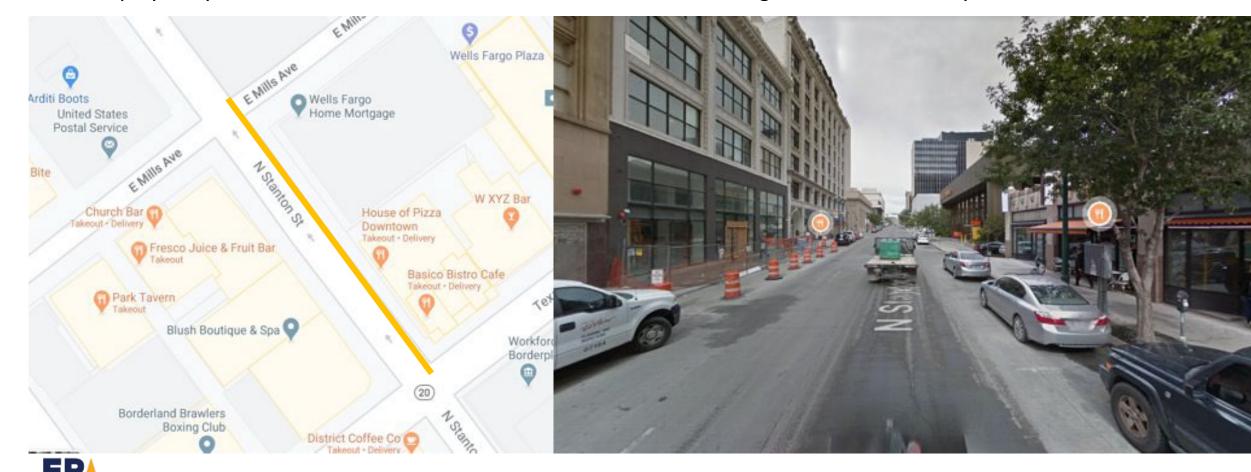




R.O.W Cafe: Stanton; between Mills and Texas



- Street lane closed off to serve as space for outdoor seating
 - Deployed by Streets & Maintenance on Nov. 30th and removed during the week of January 25th





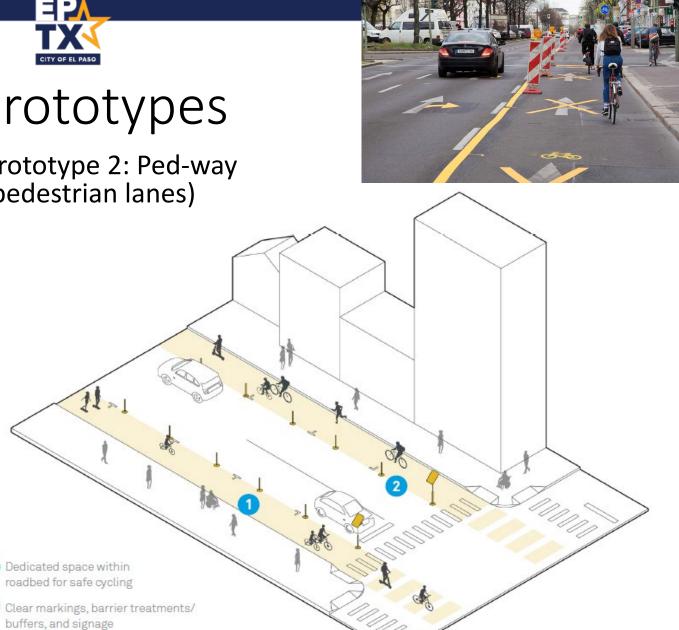






Prototypes

Prototype 2: Ped-way (pedestrian lanes)







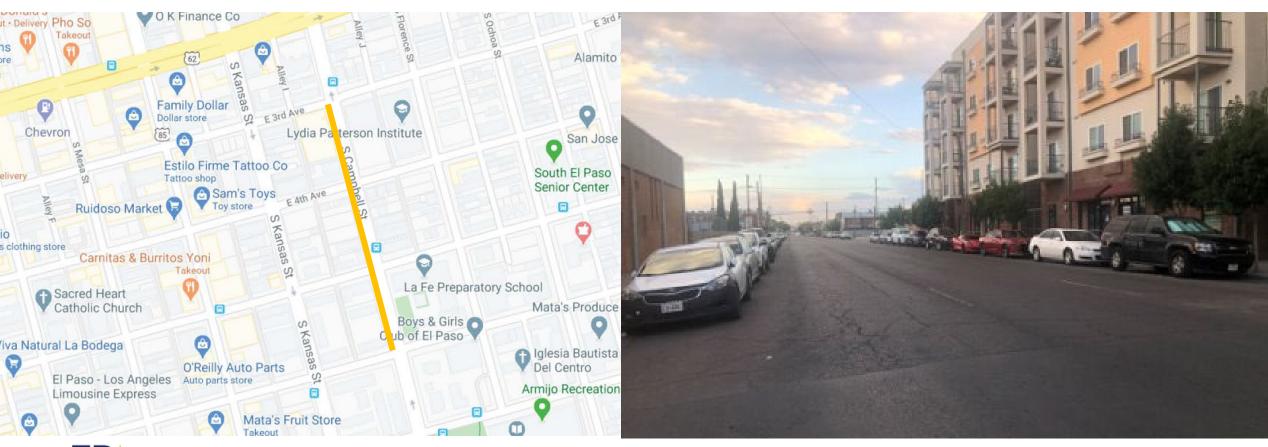




Ped-Way: Campbell; between 3rd and 6th

16

- Lane closed off for added outdoor space for commuting and physical activity
 - Deployed by Streets & Maintenance on Nov. 30th and removed during the week of January 25th











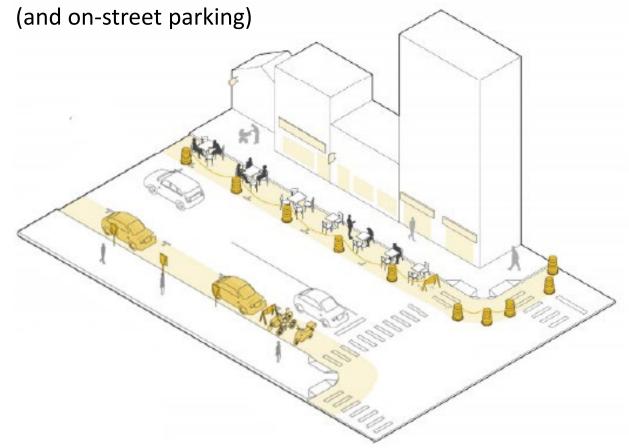






Prototypes

Prototype 3: ROW Café



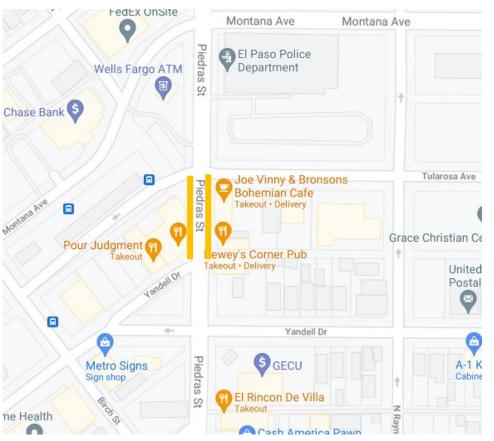





ROW Café: Piedras; between Tularosa and Yandell (alley)



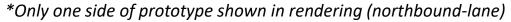
- Street lanes (2) closed off to serve as space for outdoor seating on one side of Piedras and on-street parking on the other
 - Deployed by Streets and Maintenance on April 23rd












Street lanes (2) closed off to serve as space for outdoor seating on one side of Piedras (northbound-lane) and on-street parking on the other (southbound-lane)










*Only one side of prototype shown in rendering (southbound-lane)
Street lanes (2) closed off to serve as on-street parking



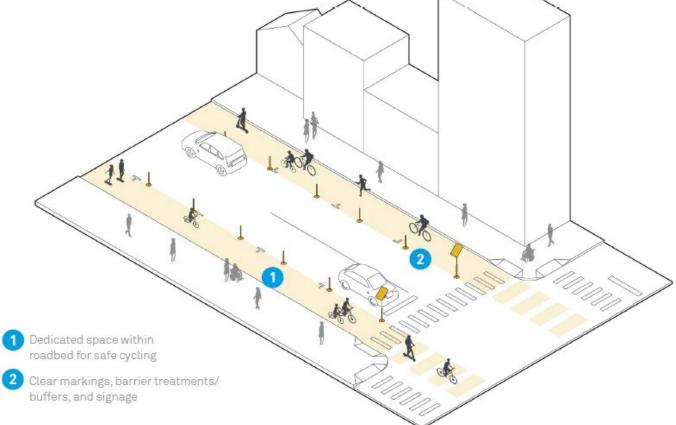


Prototypes

Prototypes 4 & 5: Pedway (pedestrian lanes)







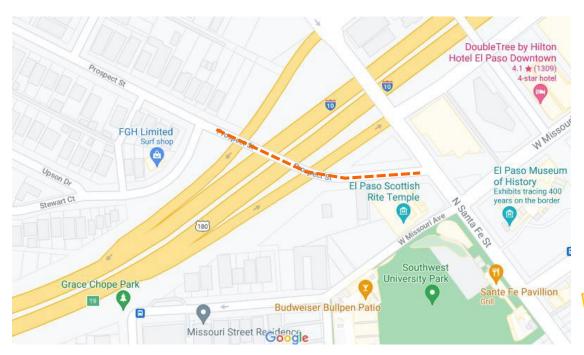


Ped-Way:

Prospect; between Stewart Ct. and Santa Fe St.



- Existing metered parking lanes temporarily closed to allow for protected Bike lanes on both sides of street.
 - Deployed by Streets and Maintenance on March 26th
 - Permit expired April 26th





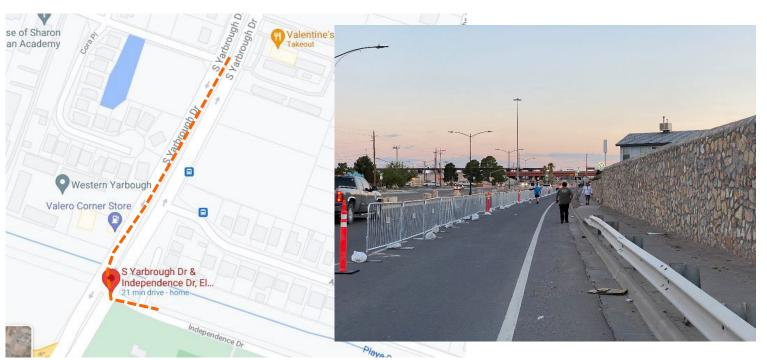


Ped-Way:

Yarbrough; between Mansfield Ave. and Independence Dr.



- Applicant: American Heart Association for Complete Streets Program. South bound lane closed for protected hike and bike lane, with enhanced crosswalk for connectivity to Playa Drain Trail
 - Deployed by Streets and Maintenance on July 8th
 - Permit expired July 12th







Pre-packaged Online application Process:



- Application through OSS:
 - Free / No permit fee
 - Meet pre-eligibilty criteria for TCP template implementation
 - Indemnification waiver and insurance when applicable
 - Templates provided to allow for expedited review time
 - Additional documentation per program use






TABLE WITH 4 CHAIRS (4)

TABLE WITH 4 CHAIRS (6



Sun City Safe Program Website:

PROGRAM GUIDELINES AND ELIGIBILITY DOCUMENTS

- Program & Design Guidelines
- Approved Emergency Order
- Location Eligibility Criteria
- Traffic Control Plan Templates
- Program Overview Presentation

PLANNING AND INSPECTIONS

CoEP ► Home ► Planning and Inspections ► Sun City Safe Pilot Program

HOME APPLICATIONS BUSINESS LICENSING CITIZEN ACCESS PORTAL INTERACTIVE MAPS ONE STOP SHOP SUN CITY SAFE PILOT PROGRAM PLANNING DIVISIONS INFILL TELECOMMUNICATION FACILITIES SPECIAL EVENTS FLOOD ZONES PLAN EL PASO

SHARED USE MOBILITY DEVICES HISTORIC PRESERVATION CONTACT US

SUN CITY SAFE PILOT PROGRAM

CITY OF EL PASO SUN CITY SAFE PROGRAM

Approved August 31st, 2020

Welcome to the City of El Paso Sun City Safe Pilot Program! The Sun City Safe program is set up under the Pledge to Safety umbrella in the City's emergency COVID19 response and safety orders. It is part of the City's commitment to helping the local community by promoting the safe operations of businesses, as well as providing relief from quarantine stress by offering usable outdoor space for increasing capacity, exercise and commuting space for residents. For the duration of the emergency orders, the pilot program will allow in its different permit types, the use of the Right-Of-Way, or designated off-street parking space, for the use of the community to safely exercise, commute, or patronize local businesses.



PROGRAM OVERVIEW

The Sun City Safe Program offers three main permit types, to fit different models of outdoor use for patrons and residents throughout the City.

The program will allow applicants to obtain a permit to use the Right-Of-Way or the parking lots on their property for safe outdoor use of either extensions of their businesses, or as added exercise, recreational or commuting space. The Permit is at no cost, and the City offers traffic control inventory to set up on the ROW for safe deployment of the different program permit types. Depending on their location, permit types allow for the following:

SAFE STREETS

"Safe Streets" means the occupation of a portion of the public right of way that is currently used as on-street parking and/or automobile traffic that shall be utilized for additional outdoor public space. This space shall be used for the following purposes:

http://www.elpasotexas.gov/planning-and-inspections/sun-city-safe-pilot-program





Mission

Deliver exceptional services to support a high quality of life and place for our community

Vision

Develop a vibrant regional economy, safe and beautiful neighborhoods and exceptional recreational, cultural and educational opportunities powered by a high performing government

☆ Values

Integrity, Respect, Excellence, Accountability, People



Misión

Brindar servicios excepcionales para respaldar una vida y un lugar de alta calidad para nuestra comunidad

Visión

Desarrollar una economía regional vibrante, vecindarios seguros y hermosos y oportunidades recreativas, culturales y educativas excepcionales impulsadas por un gobierno de alto desempeño

☆ Valores

Integridad, Respeto, Excelencia, Responsabilidad, Personas

El Paso, TX

Legislation Text

File #: 23-179, Version: 1

CITY OF EL PASO, TEXAS LEGISTAR AGENDA ITEM SUMMARY FORM

DISTRICT, DEPARTMENT, CONTACT INFORMATION:

Please choose District and Department from drop down menu. Please post exactly as example below. No Title's, No emails. Please use ARIAL 10 Font.

All Districts

City Manager's Office, Chief Mario D'Agostino, (915) 212-5605

AGENDA LANGUAGE:

This is the language that will be posted to the agenda. Please use ARIAL 11 Font.

Discussion and action on an Emergency Ordinance extending Emergency Ordinance No. 019333 authorizing the City Manager to assign humanitarian and public safety crisis resulting from a mass migration through El Paso.

CITY OF EL PASO, TEXAS AGENDA ITEM DEPARTMENT HEAD'S SUMMARY FORM

AGENDA DATE: January 30, 2023

PUBLIC HEARING DATE: January 30, 2023

CONTACT PERSON NAME AND PHONE NUMBER: Mario M. D'Agostino, DCM (915) 212-5605

DISTRICT(S) AFFECTED: All Districts

STRATEGIC GOAL: Goal 2. Set the Standard for a Safe and Secure City **SUBGOAL:** 2.1 Maintain standing as one of the nation's top safest cities

SUBJECT:

An Emergency Ordinance extending Emergency Ordinance No. 019333 authorizing the City Manager to assign humanitarian and public safety crisis resulting from a mass migration through El Paso.

BACKGROUND / DISCUSSION:

Discussion and action on an Emergency Ordinance re-enacting Emergency Ordinance No. 019333 extending the Emergency Ordinance due the Humanitarian and Public Safety Crisis resulting from a Mass Migration through the City of El Paso as related to the removal of Title 42. Although Title 42 remains in effect at the present time, it is still subject to federal litigation. Furthermore, the CBP statistics show the dramatic increase in apprehensions in the El Paso sector. Additionally, migrants continue to be released leaving many vulnerable and in need of assistance. With the possibility of Title 42 ending abruptly, the City needs a plan in place with a surge of migrants that would exhaust our resources and leave many men, women, and children displaced.

PRIOR COUNCIL ACTION:

Yes, Emergency Ordinance No. 019333 was passed and adopted on May 23, 2022.

AMOUNT AND SOURCE OF FUNDING:

None.

| HAVE ALL AFFECTED DEPARTMENTS BEEN NOTIFIED? ⊠ YES □NO | | | | | |
|--|--|--|--|--|--|
| PRIMARY DEPARTMENT: Fire Department | | | | | |
| SECONDARY DEPARTMENT: | | | | | |
| | | | | | |
| ******** | **REQUIRED AUTHORIZATION************************************ | | | | |
| | | | | | |
| DEPARTMENT HEAD: | | | | | |
| | | | | | |
| Maria | M. D'Agastina | | | | |

|--|

AN EMERGENCY ORDINANCE EXTENDINGEMERGENCY ORDINANCE NO. 019333 AUTHORIZING THE CITY MANAGER TO ASSIGN PERSONNEL AND RESOURCES TO ASSIST IN ADDRESSING THE HUMANITARIAN AND PUBLIC SAFETY CRISIS RESULTING FROM A MASS MIGRATION THROUGH EL PASO

WHEREAS, on May 23, 2022, the Mayor and City Council of the City of El Paso (the "City") passed an Emergency Ordinance No. 019333 "Authorizing the City Manager to Assign Personnel and Resources to Assist in Addressing the Humanitarian and Public Safety Crisis Resulting from a Mass Migration through the City of El Paso"; and

WHEREAS, thousands of migrants from Latin America gathered at or near the U.S.-Mexico border in hopes that President Biden will ease immigration restrictions that will make it easier to enter the United States; and

WHEREAS, on April 1, 2022, the Centers for Disease Control and Prevention ("CDC") announced the repeal of the Public Health Services Act, 42 U.S.C. §265 ("Title 42"), which was expected to allow for the inflow of migrants from the southern border; and

WHEREAS, federal litigation ensued to enjoin the CDC from repealing Title 42 on the intended date of May 23, 2022; and

WHEREAS, on June 30, 2022, a United States Supreme Court ruling allowed the President to end the Migrant Protection Protocols, which would allow for the inflow of migrants from the southern border; and

WHEREAS, Title 42 was struck down by a federal court with the parties agreeing that the injunction would end on December 21, 2022; and

WHEREAS, on December 27, 2022 the United States Supreme Court issued an order allowing the injunction to remain in place until further review of the case can be carried out; and

WHEREAS, the Southwest had 221,181 land border encounters in the month of December, 2022; and

WHEREAS, the El Paso sector of CBP had 55,747 land border encounters in the month of December, 2022 and a total of 162,603 encounters for federal fiscal year 2023; and

WHEREAS, in the month of January 2023, approximately 1,100 migrants have been arriving weekly; and

WHEREAS, when the U.S. Customs and Border Protection's ("CBP") Central

Processing Center is over capacity and NGO space is unavailable, that is when the potential for street releases arises; and

WHEREAS, CBP has released many migrants onto downtown streets leaving many migrants without shelter; and

WHEREAS, in response to the street releases, the El Paso City-County Office of Emergency Management ("OEM") reallocated twenty-nine COVID-19 Operations staff to assist as migrant shelter surge staff, and on May 17, 2022, this staff began orientation training at Casa del Refugiado, the NGO's largest hospitality site; and

WHEREAS, OEM has created a job specification, for general disaster operations to include humanitarian relief duties to hire and assign staff to assist with NGO capacity with over 40 staff currently assigned; and

WHEREAS, the El Paso City Charter Section 3.10, allows for the adoption of one or more emergency ordinances to meet a public emergency affecting life, health, property, or the public peace; and

WHEREAS, Section 121.003 of the Texas Health & Safety Code states that a municipality may enforce any law that is reasonably necessary to protect public health; and

WHEREAS, Section 122.006 of the Texas Health & Safety Code provides home-rule municipalities express authority to adopt rules to protect the health of persons in the municipality, including quarantine rules to protect the residents against communicable disease; and

WHEREAS, OEM continues to provide COVID-19 isolation and quarantine hotel support to migrant shelters, expanding operations when outbreaks occur in congregate shelter facilities; and

WHEREAS, OEM has provided isolation and quarantine services to over 2,708 migrants in close coordination with NGOs since April 2020; and

WHEREAS, beginning in late August 2022, the El Paso sector experienced a surge of over 2,000 migrants presenting themselves daily to CBP, primarily made up of unsponsored single adults from Venezuela, resulting in over 1,000 street releases by CBP; and

WHEREAS, due to this high volume, the number of refugees and asylum seekers released to the NGO and the City's Migrant Welcome Center, was over 1,000 on a daily basis; and

WHEREAS, on September 7, 2022, the City and OEM stood up a migrant Welcome

Center to assist with transportation assistance providing services to over 19,300 migrants through October 20, 2022, and

WHEREAS, there were over 40,000 community releases to local NGOs and the City during this period; and

WHEREAS, the City's Welcome Center has sponsored 294 charter buses with 13,900 unsponsored migrants aboard to New York City and Chicago as final destinations; and

WHEREAS, Sun Metro buses have transported upwards of 4,800 migrants to the El Paso International Airport ("EPIA"), bus stations, the Welcome Center, and shelters; and

WHEREAS, the City has provided over 39,000 meals to migrants at the local facilities, and for travel aboard the outbound charter buses; and

WHEREAS, the release of mass groups of people without access to potable water, food, or shelter exposes the migrants and El Paso residents to the origination and spread of potential and actual disease; and

WHEREAS, in response to the number of migrants arriving at the border, on January 5, 2023, the Department of Homeland Security created a humanitarian parole program for migrants from Cuba, Haiti, and Nicaragua similar to the program already available to Venezuelans; and

WHEREAS, on January 8, 2023, President Biden visited the border to assess the situation in part because the number of migrants has gained the attention of the media and national leadership; and

WHEREAS, there are significant public safety and security concerns related to the wave of migration, including but not limited to the risk to injury or loss of life with migrants in El Paso streets with little or no resources on days that reach hot or cold temperatures and the inherent risks that come with increased demand on local shelters; and

WHEREAS, for these reasons, the City is faced with the imminent threat of widespread injury or loss of life resulting from a surge in transient migrants traveling to the region during an ongoing global pandemic; and

WHEREAS, there is the potential for loss of property for both residents and migrants due to those who would take financial advantage of this wave of migrants; and

WHEREAS, the Director of Aviation has the authority, as granted by the El Paso City Council, to manage the day-to-day operation of EPIA and to ensure that those operations are conducted in compliance with the rules and regulations regarding airports under Title 14 of the

Code of Federal Regulations, Chapter 22 of the Texas Transportation Code, and Title 14 of the El Paso City Code, as well as federal, state, and local health and safety regulations to ensure the health, safety, and welfare of all occupants and travelers making use of EPIA facilities; and

WHEREAS, EPIA in recent past, became saturated with migrants awaiting air travel and could need to take measures to preserve the health and safety of its customers, employees and the public, as well as measures to secure its facilities as the demand for air travel increases exponentially; and

WHEREAS, the City of El Paso is home to 4 of the 28 international ports of entry between Texas and Mexico; and

WHEREAS, based on mass migration events in the recent past, the City anticipates significant delays at the international ports-of-entry to include trade; and

WHEREAS, the potential encampment of large groups of migrants on City rights of way, parks and other City property poses safety risks to migrants and citizens alike; and

WHEREAS, in awaiting the due support of the federal government, the City finds that the expenditure of public funds for staff to coordinate resources and supplies, serve as shelter surge staff and transport migrants released in the City of El Paso accomplishes a valid public purpose of protecting public infrastructure, and protecting the health, safety and welfare of the citizens of El Paso; and

WHEREAS, in order to protect the health of persons in the municipality, the City Council wishes to continue to assist the local NGO with surge staff, coordination of resources and supplies, and transportation in light of the continued high number of community releases; and

WHEREAS, OEM and the City will continue to prepare and evaluate the need for mass emergency sheltering in anticipation of the eventual repeal of Title 42 and other regional migration surges that may impact the El Paso region; and

WHEREAS, this Ordinance shall remain in effect until otherwise terminated, re-enacted, superseded by a conflicting ordinance, El Paso Local health Authority Ordinance, state or federal law, or repealed automatically as of the 31st day following the date on which it was adopted unless re-enacted pursuant to City Charter Section 3.10.

NOW THEREFORE, BE IT ORDAINED BY THE CITY COUNCIL OF THE CITY OF EL PASO:

- 1. That the Emergency Ordinance No. 019333 passed and adopted by the City Council of the City of El Paso on May 23, 2022 is hereby re-enacted and shall continue for thirty (30) days unless re-enacted in accordance with City Charter Section 3.10 or until terminated by City Council, whichever is sooner.
- 2. This ordinance is adopted as an emergency measure with the unanimous vote of the City Council Representatives present and the consent of the Mayor and pursuant to City Charter Section 3.10.

| PASSED AND ADOPTED, this | day of January, 2023. | | |
|------------------------------|---|--|--|
| | THE CITY OF EL PASO, TEXAS | | |
| | Oscar Leeser Mayor | | |
| ATTEST: | | | |
| Laura D. Prine City Clerk | <u>-</u> | | |
| APPROVED AS TO FORM: | APPROVED AS TO CONTENT: | | |
| K Annin | Mario M. D'Agostino Mario M. D'Agostino, Deputy City Manager | | |
| Karla M. Nieman | | | |
| City Attorney | Public Health & Safety | | |





2022-2023 Community Release Statistics 2

| Month | Daily | Weekly | Month |
|--------|-----------|---------------------|------------|
| April | 230 | 2,200 | 7,200 |
| May | 300-400 | 2,400-2,700 | 11,500 |
| June | 200-400 | 2,000-2,900 8,834 | |
| July | 200-250 | 1,500-2000 | 7,982 |
| August | 300-350 | 2,500 | 9,226 |
| Sept | 600-900 | 6,100+ 21,610 | |
| Oct | 300-1,200 | 3,600-6,800 | 21,832 |
| Nov | 600-1,000 | 5,400+ 22,270 | |
| Dec | 500-1,700 | 3,500-10,000 30,600 | |
| Jan | 100-200 | 1,100 | 4,700+ YTD |



Migrant Crisis – T42 Incident Action Planning

3

- 1. Coordination
- 2. Sheltering
- 3. Transportation
- 4. Public Health
- 5. Healthcare System
- 6. Public Information
- 7. Security and Intelligence
- 8. Cost Recovery



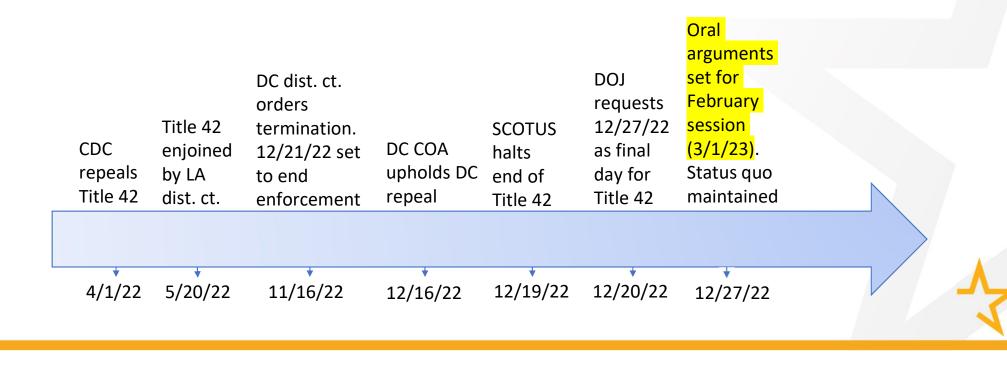


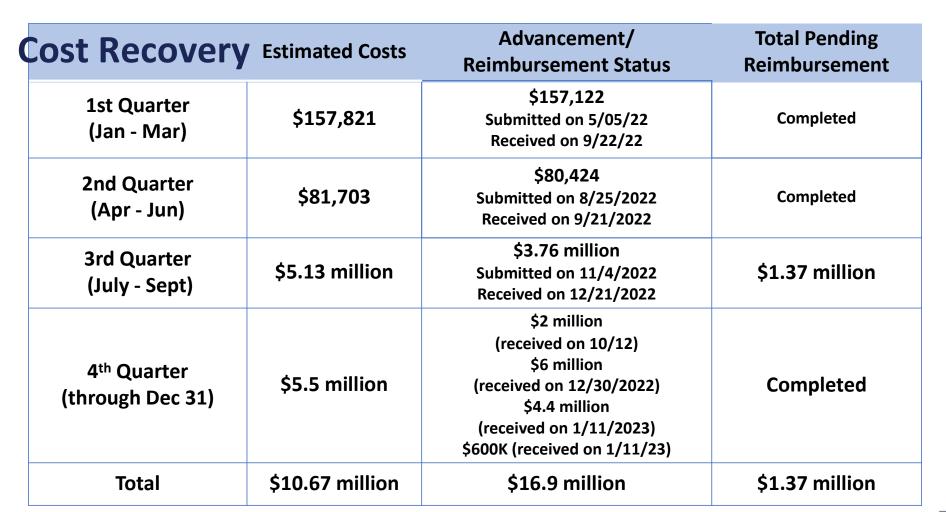






Title 42 Litigation





^{*}All costs provided are estimates until expenses have been finalized as part of a reimbursement application/final report.





Current Status

- Ongoing Operations
- OEM Staff Transfers
 - Parks and Recreation 17
 - Library 12
 - Health 18
 - Total Transferred 47
 - 7 remaining in OEM







Deliver exceptional services to support a high quality of life and place for our community

Vision

Develop a vibrant regional economy, safe and beautiful neighborhoods and exceptional recreational, cultural and educational opportunities powered by a high performing government

☆ Values

Integrity, Respect, Excellence, Accountability, People

El Paso, TX

Legislation Text

File #: 23-178, Version: 1

CITY OF EL PASO, TEXAS LEGISTAR AGENDA ITEM SUMMARY FORM

DISTRICT, DEPARTMENT, CONTACT INFORMATION:

Please choose District and Department from drop down menu. Please post exactly as example below. No Title's. No emails. Please use ARIAL 10 Font.

All Districts

City Manager's Office, Chief Mario D'Agostino, (915) 212-5605 Fire, Chief Jonathan P. Killings, (915) 493-5609

AGENDA LANGUAGE:

This is the language that will be posted to the agenda. Please use ARIAL 11 Font.

Presentation, discussion and action by the City Manager's Office and Office of Emergency Management providing information on key activities, efforts, and processes related to the migrant crisis and processes related to the migrant crisis:

- 1. That the City Council ratify the expenditure of \$602,175.78 associated with 2023-0305 Migrant Shelter Operations from December 28, 2022 through January 17, 2023; and
- 2. That the City Manager or designee be granted broad authority to take all action and execute all documents necessary to effectuate the intent of the Resolution.

CITY OF EL PASO, TEXAS AGENDA ITEM DEPARTMENT HEAD'S SUMMARY FORM

AGENDA DATE: January 30, 2023

PUBLIC HEARING DATE:

CONTACT PERSON NAME AND PHONE NUMBER:

Mario D'Agostino, Deputy City Manager, (915) 212-5605 Jonathan P. Killings, Interim Fire Chief, (915) 493-5609

DISTRICT(S) AFFECTED: All Districts

STRATEGIC GOAL: 2 – Set the Standard for a Safe and Secure City **SUBGOAL:** 2.1 – Maintain standing as one of the nation's top safest cities

SUBJECT:

Presentation, discussion and action by the City Manager's Office and Office of Emergency Management providing information on key activities, efforts, and processes related to the migrant crisis and processes related to the migrant crisis:

1. That the City Council ratify the expenditures of \$602,175.78 associated with 2023-0305 Migrant Shelter Operations with Family Endeavors, Inc., a Texas Non-Profit Corporation, to assist the City in providing processing and sheltering services for migrants from December 28, 2022 through January 17, 2023.

BACKGROUND / DISCUSSION:

Update provided to City Council regarding the current status of migrant influx.

PRIOR COUNCIL ACTION: N/A

AMOUNT AND SOURCE OF FUNDING: N/A

HAVE ALL AFFECTED DEPARTMENTS BEEN NOTIFIED? <u>X</u> YES <u>NO</u>

DEPARTMENT HEAD:

(If Department Head Summary Form is initiated by Purchasing, client department should sign also)

RESOLUTION

WHEREAS, on December 17, 2022, the Mayor of the City of El Paso issued a Declaration of Disaster due to a new wave of migration through the City of El Paso (the "City"); and

WHEREAS, on December 23, 2022, the City Council of the City of El Paso adopted an Emergency Ordinance 019421 extending a disaster declaration due to a humanitarian, security, and economic crisis resulting from a mass migration through El Paso, Texas; and

WHEREAS, on or about December 28, 2022, the City entered into the following agreement, 2023-0305 Migrant Shelter Operations ("Agreement"), with Family Endeavors, Inc. a Texas Non-Profit Corporation ("Endeavors") to assist the City in providing processing and shelter services for migrants; and

WHEREAS, the Agreement was executed under the authority of Emergency Ordinance 019421, § 252.022(a)(1) of the Texas Local Government Code, and § 252.022(a)(2) of the Texas Local Government Code; and

WHEREAS, the parties now desire that City Council ratify the expenditure of \$602,175.78 associated with 2023-0305 Migrant Shelter Operations from December 28, 2022 through January, 17, 2023.

NOW THEREFORE, BE IT RESOLVED BY THE CITY COUNCIL OF THE CITY OF EL PASO:

- 1. That the City Council ratify the expenditure of \$602,175.78 associated with 2023-0305 Migrant Shelter Operations from December 28, 2022 through January, 17, 2023; and
- 2. That the City Manager or designee be granted broad authority to take all action and execute all documents necessary to effectuate the intent of this Resolution.

[SIGNATURES BEGIN ON THE FOLLOWING PAGE]

| APPROVED this day of | , 2023. | | |
|---|-------------------------|--|--|
| | THE CITY OF EL PASO: | | |
| ATTEST: | Oscar Leeser Mayor | | |
| Laura D. Prine City Clerk | | | |
| APPROVED AS TO FORM: | APPROVED AS TO CONTENT: | | |
| \ | | | |

Nicole Cote, Managing Director Purchasing and Strategic Sourcing

Senior Assistant City Attorney

El Paso, TX

Legislation Text

File #: 23-93, Version: 1

CITY OF EL PASO, TEXAS LEGISTAR AGENDA ITEM SUMMARY FORM

DISTRICT, DEPARTMENT, CONTACT INFORMATION:

Please choose District and Department from drop down menu. Please post exactly as example below. No Title's, No emails. Please use ARIAL 10 Font.

All Districts

Capital Improvement Department, Yvette Hernandez, (915) 212-0065

AGENDA LANGUAGE:

This is the language that will be posted to the agenda. Please use ARIAL 11 Font.

Discussion and action on a Resolution for City Council to approve the Community Progress Bond 3-Year Rollout that includes projects identified in Exhibit "A" which includes the Top 50 arterials and discussion of the Residential Streets to undergo resurfacing. [POSTPONED FROM 01-17-2023]

CITY OF EL PASO, TEXAS AGENDA ITEM DEPARTMENT HEAD'S SUMMARY FORM

| AGENDA DATE: | GENDA DATE: January 17, 2023 | | | | | |
|--|---|--|--|--|--|--|
| PUBLIC HEARING DATE: | N/A | | | | | |
| CONTACT PERSON(S) NAME AND PHONE NUMBER: | Yvette Hernandez, P.E., City Engineer, 212-0065 | | | | | |
| DISTRICT(S) AFFECTED: | ALL | | | | | |
| STRATEGIC GOAL: | No. 7: Enhance and Sustain El Paso's Infrastructure Network | | | | | |
| SUBGOAL: | N/A | | | | | |
| | ation for City Council to approve the Community Progress Bond 3-Year fied in Exhibit "A" which includes the Top 50 arterials and discussion of the rfacing. | | | | | |
| BACKGROUND/DISCUSSION: | | | | | | |
| Community Progress Bond – Approv 8, 2022. | red three bond propositions including funding for street repairs on November | | | | | |
| PRIOR COUNCIL ACTION: N/A | | | | | | |
| AMOUNT AND SOURCE OF FUND | <u>PING:</u> | | | | | |
| HAVE ALL AFFECTED DEPARTM | ENTS BEEN NOTIFIED?YES_X_NO | | | | | |
| PRIMARY DEPARTMENT: SECONDARY DEPARTMENT: | | | | | | |
| ********* | REQUIRED AUTHORIZATION************************************ | | | | | |
| DEPARTMENT HEAD: | vette Hernandez partment Head Summary Form is initiated by Purchasing, client | | | | | |
| (IT Dep depart | tment Head Summary Form is initiated by Purchasing, client timent should sign also) | | | | | |

Revised 04/09/2021

RESOLUTION

WHEREAS, on November 8, 2022, City of El Paso voters approved three bond propositions, including funding for street repairs; and

WHEREAS, City staff has compiled a priority project list of arterials and residential streets in need of resurfacing and reconstruction for the next 3-year roll out; and

WHEREAS, City staff seeks approval of the proposed project list, attached as Exhibit "A," that includes the 3-year roll out of the Top 50 Arterials and discussion of the selection of the Residential Streets for resurfacing.

NOW, THEREFORE, BE IT RESOLVED BY THE CITY COUNCIL OF THE CITY OF EL PASO, TEXAS:

THAT the City Council approves the project list attached as Exhibit "A" of this Resolution which includes the 3-year roll out of the Top 50 Arterials and discussion on Residential Streets to undergo resurfacing.

| APPROVED this | day of | , 2023. |
|------------------------------|----------|--|
| | | CITY OF EL PASO |
| | | Oscar Leeser, Mayor |
| ATTEST: | | |
| Laura D. Prine City Clerk | | |
| APPROVED AS TO FORM: | | APPROVED AS TO CONTENT: |
| Pobesta Bristo | o | Yvette Hernandez Yvette Hernandez, P.E., City Engineer |
| Roberta Brito | | Yvette Hernandez, P.E., City Engineer |
| Assistant City Attorney | | Capital Improvement Department |

22-1004-1477| PL#1223616 | City of El Paso Community Bond 3-year Rollout - Top 50 Arterials and Residential Streets

EXHIBIT "A"

TOP 50 ARTERIALS Street Bond Execution 3 Year Schedule **Street Name** Limits **EXECUTION YEAR Treatment CORRAL** Phoenix to Gateway East Resurfacing **TOP 50 FY23 MESA HILLS** De Leon to Mesa Resurfacing **TOP 50 FY23** Diana to Railroad **HONDO PASS** Resurfacing **TOP 50 FY24 HONDO PASS** Gateway North to Dyer Resurfacing **TOP 50 FY24** Dyer to Diana **HONDO PASS** Reconstruction **TOP 50 FY24 PEBBLE HILLS** Outrigger to Loop 375 Resurfacing **TOP 50 FY24 PEBBLE HILLS** Rich Beem to John Hayes Resurfacing **TOP 50 FY24 PEBBLE HILLS** Yarbrough to Lee Trevino Resurfacing **TOP 50 FY24 PEBBLE HILLS** Zaragoza to Rich Beem Reconstruction **TOP 50 FY24 GERONIMO** I-10 to Hughey Resurfacing **TOP 50 FY24 LOMALAND** North Loop to I-10 Resurfacing **TOP 50 FY24** Stanton to Brown Resurfacing **TOP 50 FY24 SCHUSTER** YARBROUGH San Jose to North Loop Resurfacing **TOP 50 FY24 LEE TREVINO** Pellicano to Montana Resurfacing **TOP 50 FY25 RAILROAD** Farah to Angora Loop Resurfacing **TOP 50 FY25 SHADOW MOUNTAIN** Mesa to Pebble Beach Resurfacing TOP 50 FY25 SUNLAND PARK I-10 to Mesa Resurfacing **TOP 50 FY25** VISTA DEL SOL Sumac to Lomaland Resurfacing **TOP 50 FY25** VISTA DEL SOL Randy Wolf to Bert Green Resurfacing **TOP 50 FY25**

Reconstruction

TOP 50 FY25

George Dieter to Phill Gibbs

VISTA DEL SOL





Community Progress Bond Rollout

January 31, 2023



Executing our Strategic Plan

VISION BLOCK:

Safe and Beautiful Neighborhoods Recreational, Cultural & Educational Opportunities

STRATEGIC GOALS:

Goal 4 - Enhance El Paso's Quality of Life Through Recreational, Cultural & Educational Environments

Goal 7- Enhance & Sustain El Paso's Infrastructure Network

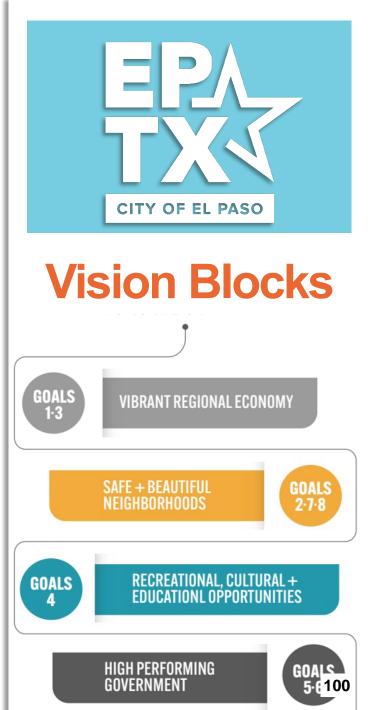
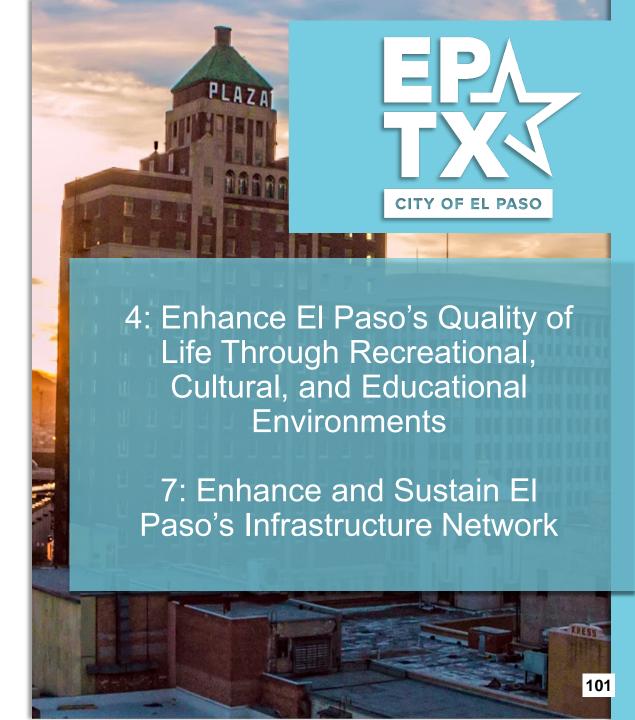


Table of Contents

- 01 | Community Progress Bond Overview
- **02** | Street Expenditures and Projections
- 03 | Streets 3 Year Rollout
 - Discussion and Action





2022 Community Progress Bond

November 8, 2022 Voters approved **\$272.48 M General Obligation Bonds** for Three Propositions:

- Proposition A: \$237 M for street infrastructure 61.3% of voters.
- Proposition B: \$20 M for park improvements 53% of voters.
- Proposition C: \$5 M to study and implement climate change projects 50.6% of voters.



Community Progress Bond Rollout



Community Progress Bond Program

10 YEAR ROLLOUT

| Streets Infrastructure | | | | |
|---|-------------------|--|--|--|
| Top 50 – Resurfacing and Reconstruction | \$135,000,000 | | | |
| Residential Resurfacing | \$35,000,000 | | | |
| Connectivity | \$52,000,000 | | | |
| Intersection Safety – Traffic Signals | \$15,000,000 | | | |
| | \$237,000,000 | | | |
| Parks and Recreational Facilities | | | | |
| All-Abilities Playground | \$10,000,000 | | | |
| Shade Structures | \$5,000,000 | | | |
| Neighborhood Improvement Program (NIP) | \$5,000,000 | | | |
| \$20,000,000 | | | | |
| Climate Change | | | | |
| Climate Action and Urban Energy Plan and Implementation | \$5,000,000 | | | |
| | \$5,000,000 | | | |
| | \$262,000,000 | | | |
| Bond | Costs \$5,240,000 | | | |

2 percent for Public Art funding, as

required by City Ordinance


\$5,240,000

\$272,480,000



Community Progress Bond Rollout









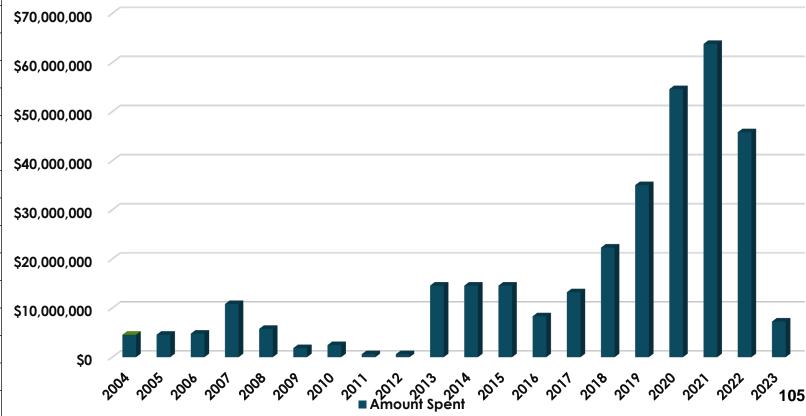


Street Investment Pear Year

| CITY OF EL PASO |
|-----------------|
| |

| Contract Year | Amount Spent |
|---------------|--------------|
| 2004 | \$4,572,142 |
| 2005 | \$4,572,142 |
| 2006 | \$4,787,607 |
| 2007 | \$10,827,025 |
| 2008 | \$5,761,805 |
| 2009 | \$1,846,445 |
| 2010 | \$2,462,740 |
| 2011 | \$608,775 |
| 2012 | \$608,775 |
| 2013 | \$14,572,091 |
| 2014 | \$14,572,091 |
| 2015 | \$14,572,091 |
| 2016 | \$8,329,959 |
| 2017 | \$13,218,725 |
| 2018 | \$22,321,672 |
| 2019 | \$35,039,139 |
| 2020 | \$54,586,408 |
| 2021 | \$63,793,129 |
| 2022 | \$45,805,538 |
| 2023 | \$7,261,996 |

Funds Expended Yearly on Streets







FY 22 / FY 23 Pay-Go

| PAY-GO RESIDENTIAL STREET | | | | |
|---------------------------|--------------------------------------|-------------------------|--|--|
| | FY 22 -23 RESURFACING | | | |
| District | TOTAL EXPENDITURES OR COST ESTIMATES | % DOLLARS / District | | |
| 1 | \$ 1,134,796 | 10% | | |
| 2 | \$ 1,770,952 | 15% | | |
| 3 | 3 \$ 1,238,233 | | | |
| 4 | 4 \$ 1,591,835 | | | |
| 5 | \$ 1,397,371 | 12% | | |
| 6 | \$ 1,366,106 | 11% | | |
| 7 | \$ 1,947,066 | 16% | | |
| 8 | \$ 1,466,425 | 12% | | |
| Totals | \$ 11,912,786 | 100% | | |



Expenditures & Cost Estimates





Projected Investment Per District

| District | Allocation Per District | % Allocation Per District | % Square Yard Per District | Resurfacing Square Yards | HA5 Overlay Square Yards |
|----------|----------------------------|---------------------------------|----------------------------|--------------------------------|-----------------------------------|
| 1 | \$2,846,340 | 12.56% | 13.6% | 126,504 | |
| 2 | \$2,856,668 | 12.60% | 13.6% | 126,963 | |
| 3 | \$2,796,615 | 12.34% | 13.3% | 124,294 | |
| 4 | \$2,631,803 | 12.48% | 12.5% | 116,969 | |
| 5 | \$2,972,968 | 12.49% | 6.6% | 61,749 | 316,723 |
| 6 | \$2,797,290 | 12.47% | 13.3% | 124,324 | |
| 7 | \$2,846,880 | 12.56% | 13.6% | 126,528 | |
| 8 | \$2,840,265 | 12.53% | 13.5% | 126,234 | |
| TOTAL | \$22,588,828 | 100.02% | 100.0% | 933,565 | 316,723 |



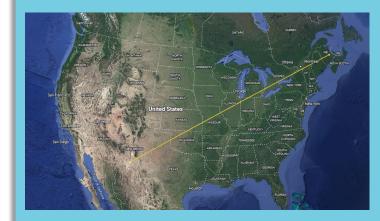




Historical Information

- City maintains approximately
 - 6,117 streets 5,769 residential streets
 - 188 arterial streets
 - 160 collector streets
 - Over 2,400 centerline miles
- Does not include state highways, county roads, and private streets









PCI – What is it?

- Pavement Condition Index (PCI) is data to assess the general condition of pavement.
- It is a numerical ranking for the general condition of pavement on a scale of 0-100.
 - New streets = 100; very poor < 30
 - City average 65 (Fair)
- Lowest ranking streets are prioritized
- Provides forecasting, which can assist with planning future improvements.
 - District 5, newer developments in El Paso, residential streets have PCI average of 85.23 - minimizing the candidates for street resurfacing



PAVEMENT CONDITION INDEX





Historical Data

| PCI Range | Condition Description | 2022 Data % of Network | 2018 Data % of Network | 2008 Data % of Network |
|--------------|--------------------------|---------------------------|---------------------------|---------------------------|
| 91-100 | Excellent | 11.57 % | 27.66 % | 26.75 % |
| 81-90 | Very Good | 17.52 % | 14.16 % | 22.72 % |
| 71-80 | Good | 16.16 % | 15.48 % | 17.06 % |
| 61-70 | Fair | 12.21 % | 10.31 % | 17.59 % |
| 43-60 | Marginal | 25.08 % | 19.56 % | 10.46 % |
| 21-42 | Poor | 17.41 % | 10.06 % | 5.00 % |
| 0-20 | Very Poor | 0.05 % | 2.77 % | 0.42 % |

| COEP PCI Average | 65.29 | 65.42 | 75.54 |
|------------------------------|---------|---------|--------|
| Percentage Good or Higher | 45.25 % | 57.30 % | 66.5 % |
| Percentage Fair or Lower | 54.75 % | 42.70 % | 33.5 % |



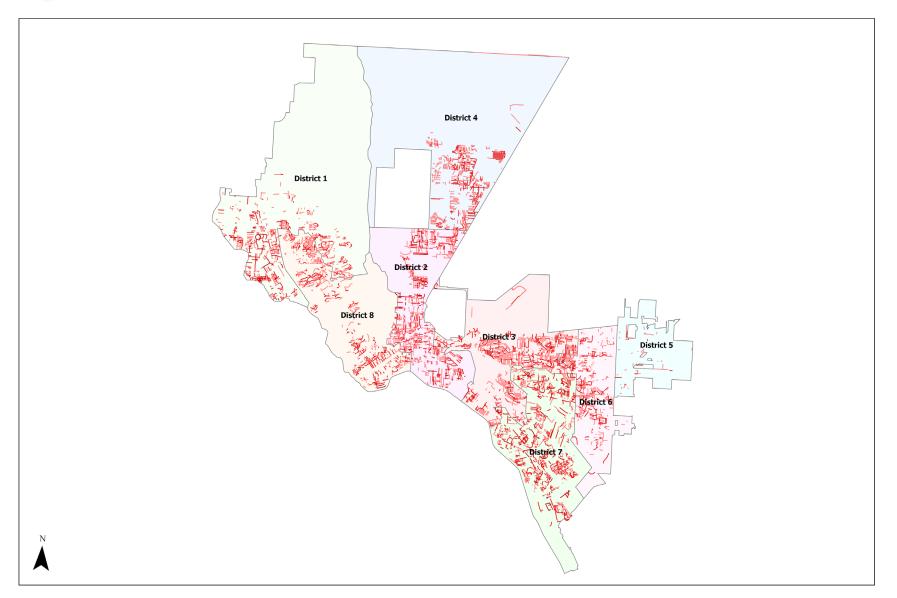
Presently more than 50% of streets in fair to poor condition.

Generally, these conditions are present in older parts of the city as opposed to the newest parts of the city where less repairs are needed.





PCI less than 60





2,800 RESIDENTIAL STREETS

- Biennial approval
- Utility coordination
- Changing conditions
- Connectivity





FIRST 3-YEAR ROLLOUT:

- Utilized PCI to target and focus on poor and problematic roadway conditions
- Low PCIs are improved first
- Streets historically underfunded
- Resurfacing of streets extends the life of pavement
- Reconstruction costs 10x the cost of resurfacing

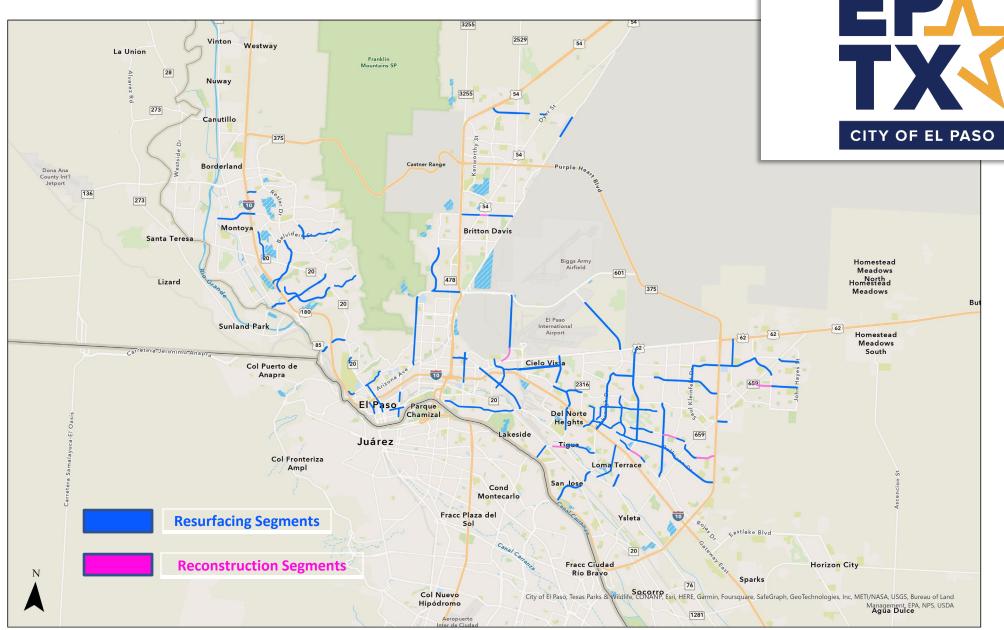








Top 50 Arterials





Street Bond Resurfacing and Reconstruction Proposal

| | Street Name | Resurfacing Limits | CL Mile | PCI | Proposed Treatment | Cost | FY23 | FY24 | FY25 | FY 26 - FY 32 |
|----|-----------------|-----------------------------|---------|-------|-----------------------|-------------|-----------|-------------|-------------|------------------|
| 1 | SUNLAND PARK | Emory Road to Mesa | | | | | | | | Limits Split |
| | | Emory to I-10 | 0.66 | 62.64 | Resurfacing | \$660,000 | | | | \$660,000 |
| | | I-10 to Mesa | 1.60 | 35.88 | Resurfacing | \$1,600,000 | | | \$1,600,000 | |
| 2 | GEORGE DIETER | Rojas to Montwood | 2.88 | 58.36 | Resurfacing | \$2,875,000 | | | | \$2,875,000 |
| 3 | LEE TREVINO | Pellicano to Montana | 3.44 | 36.56 | Resurfacing | \$3,440,000 | | | \$3,440,000 | |
| | | North Loop to Castner | 0.50 | 48.29 | Resurfacing | \$500,000 | | | | \$500,000 |
| 4 | SHADOW MOUNTAIN | Mesa to Pebble Beach | 0.25 | 39.33 | Resurfacing | \$246,212 | | | \$246,212 | |
| 5 | RESLER | Desert Pass to White Cliffs | 1.75 | 53.32 | Resurfacing | \$1,750,000 | | | | \$1,750,000 |
| 7 | GLOBAL REACH | Montana to George Perry | 2.30 | 68.50 | Resurfacing | \$2,300,000 | | | | \$2,300,000 |
| 8 | YARBROUGH | I-10 to Pebble Hills | 2.37 | 46.91 | Resurfacing | \$2,370,000 | | | | \$2,370,000 |
| | | San Jose to North Loop | 0.43 | 34.37 | Resurfacing | \$430,682 | | \$430,682 | | |
| | | Loop 375 to Alameda | 1.22 | 50.09 | Resurfacing | \$1,222,727 | | | | \$1,222,727 |
| 9 | REDD | Montoya to Southwestern | 1.35 | 50.20 | Resurfacing | \$1,354,356 | | | | \$1,354,356 |
| | | Westwind to Swede Johnson | 1.20 | 45.69 | Resurfacing | \$1,197,727 | | | | \$1,197,727 |
| 10 | PELLICANO | Loop 375 to Barranca | 5.71 | 38.14 | Resurfacing | \$5,714,962 | | | | \$5,714,962 |
| 11 | MONTWOOD | Loop 375 to Desert Sun | 0.68 | 47.66 | Resurfacing | \$683,712 | | | | \$683,712 |
| | | Viscount to McRae | 0.62 | 49.88 | Resurfacing | \$623,295 | | | | \$623,295 |
| 12 | RAILROAD | Farah to Angora Loop | 1.20 | 46.87 | Resurfacing | \$1,201,326 | | | \$1,201,326 | |
| 14 | PEBBLE HILLS | Yarbrough to Lee Trevino | 0.79 | 35.17 | Resurfacing | \$785,985 | | | | |
| | | Outrigger to Loop 375 | 2.54 | 44.85 | Resurfacing | \$2,541,098 | \$432,841 | \$2,164,205 | \$1,731,364 | |
| | | Rich Beem to John Hayes | 1.00 | 43.11 | Resurfacing | \$1,001,326 | | | | |
| | | Zaragoza to Rich Beem | 0.67 | 11.40 | Reconstruction | \$8,040,000 | \$804,000 | \$4,020,000 | \$3,216,000 | |
| 15 | HAWKINS | Gazelle to Montana | 1.05 | 57.19 | Resurfacing | \$1,052,462 | | | | \$1,052,462 |



3 Year Rollout

TOP 50 FY 2023

TOP 50 FY 2024

TOP 50 FY 2025





Street Bond Resurfacing and Reconstruction Proposal

| | Street Name | Resurfacing Limits | CL Mile | PCI | Proposed Treatment | Cost | FY23 | FY24 | FY25 | FY 26 - FY 32 |
|----|------------------|------------------------------|---------|-------|--------------------|-------------|-----------|-------------|-----------------|------------------|
| 16 | AIRPORT | Airways to 601 | 1.97 | 40.63 | Resurfacing | \$1,969,508 | | | | \$1,969,508 |
| | | Montana to Airways | 0.69 | 19.66 | Reconstruction | \$8,280,000 | | | | \$8,280,000 |
| 17 | VISCOUNT | I-10 to Hawkins | 1.12 | 46.95 | Resurfacing | \$1,118,750 | | | | \$1,118,750 |
| 18 | EXECUTIVE CENTER | San Marcos to Border HWY | 0.26 | 42.50 | Resurfacing | \$264,773 | | | | \$264,773 |
| | | I-10 to Mesa | 0.54 | 49.20 | Resurfacing | \$538,068 | | | | \$538,068 |
| 19 | VISTA DEL SOL | Sumac to Lomaland | 1.22 | 56.18 | Resurfacing | \$1,223,864 | \$208,712 | \$1,043,561 | \$834,848 | |
| | | Randy Wolf to Bert Green | 0.86 | 44.00 | Resurfacing | \$863,258 | \$206,712 | \$1,045,501 | 3034,040 | |
| | | Phil Gibbs to Chelita | 0.35 | 43.00 | Resurfacing | \$353,598 | | | | \$353,598 |
| | | Jim Thorpe to Winslow Homer | 0.75 | 59.65 | Resurfacing | \$748,106 | | | | \$748,106 |
| | | George Dieter to Phill Gibbs | 0.50 | 16.85 | Reconstruction | \$6,000,000 | \$600,000 | \$3,000,000 | \$2,400,000 | |
| | | Winslow Homer to Loop 375 | 0.66 | 20.38 | Reconstruction | \$7,920,000 | | | | \$7,920,000 |
| 20 | COTTON | East 7th to Delta | 0.34 | 38.60 | Resurfacing | \$335,795 | | | | \$335,795 |
| | | San Antionio to Texas | 0.36 | 61.85 | Resurfacing | \$355,303 | | | | \$355,303 |
| 21 | EDGEMERE | Geronimo to Hawkins | 2.16 | 49.85 | Resurfacing | \$2,159,280 | | | | \$2,159,280 |
| | | Saul Kleinfeld to Rich Beem | 2.35 | 58.35 | Resurfacing | \$2,348,485 | | | | \$2,348,485 |
| | | Zaragoza to John Hayes | 0.76 | 46.75 | Resurfacing | \$760,417 | | | | \$760,417 |
| 22 | HUNTER | Taxco to Gateway West | 0.85 | 59.68 | Resurfacing | \$854,167 | | | | \$854,167 |
| 24 | TRAWOOD | Candlewood to Robert Wynn | 3.95 | 44.96 | Resurfacing | \$3,945,076 | | | | \$3,945,076 |
| 25 | ROJAS | Lomaland to Lee Trevino | 0.54 | 24.00 | Resurfacing | \$537,311 | | | | \$537,311 |
| | | Goodyear to Pendale | 0.26 | 43.00 | Resurfacing | \$260,606 | | | | \$260,606 |
| | | Lee Trevino to Goodyear | 0.46 | 19.00 | Reconstruction | \$5,547,727 | | | | \$5,547,727 |



3 Year Rollout

TOP 50 FY 2023

TOP 50 FY 2024

TOP 50 FY 2025





Street Bond Resurfacing and Reconstruction Proposal

| | Street Name | Resurfacing Limits | CL Mile | PCI | Proposed Treatment | Cost | FY23 | FY24 | FY25 | FY 26 - FY 32 |
|----|----------------|---------------------------|---------|-------|-----------------------|-------------|-------------|-------------|------|------------------|
| 26 | SUMAC | Gateway West to Wedgewood | 0.86 | 62.80 | Resurfacing | \$859,168 | | | | \$859,168 |
| 27 | GERONIMO | Tampa to Hughey | | | | | | | | Limits Split |
| | | Tampa to I-10 | 0.67 | 53.50 | Resurfacing | \$670,000 | | | | \$670,000 |
| | | I-10 to Hughey | 0.70 | 42.28 | Resurfacing | \$700,000 | | \$700,000 | | |
| 28 | MESA HILLS | De Leon to Mesa | 2.26 | 40.11 | Resurfacing | \$2,255,682 | \$2,255,682 | | | |
| | | Acacia Circle to Stanton | 0.98 | 52.00 | Resurfacing | \$982,197 | | | | \$982,197 |
| 29 | WESTWIND | Amposta to Agua Caliente | 0.59 | 40.18 | Resurfacing | \$590,341 | | | | \$590,341 |
| 31 | LOMALAND | North Loop to I-10 | 2.11 | 30.09 | Resurfacing | \$2,105,114 | | \$2,105,114 | | |
| | | Pellicano to Montwood | 1.61 | 39.36 | Resurfacing | \$1,610,227 | | | | \$1,610,227 |
| 32 | SAUL KLEINFELD | Pebble Hills to Edgemere | 0.60 | 48.90 | Resurfacing | \$597,727 | | | | \$597,727 |
| 33 | CAROLINA | North Loop to Yarbrough | 1.18 | 52.50 | Resurfacing | \$1,176,894 | | | | \$1,176,894 |
| | | Balsam to Alameda | 0.53 | 60.00 | Resurfacing | \$532,955 | | | | \$532,955 |
| | | Franklin to North Loop | 0.48 | 26.75 | Reconstruction | \$5,760,000 | | | | \$5,760,000 |
| 34 | SEAN HAGGERTY | US 54 to Arron | 1.43 | 54.10 | Resurfacing | \$1,426,705 | | | | \$1,426,705 |
| | | Stonebridge to Dyer | 0.20 | 72.50 | Resurfacing | \$198,864 | | | | \$198,864 |
| 35 | TROWBRIDGE | Montana to Northloop | 2.17 | 29.20 | Resurfacing | \$2,168,561 | | | | \$2,168,561 |
| | | US-54 to Howze | 0.51 | 66.85 | Resurfacing | \$514,773 | | | | \$514,773 |
| 36 | CORRAL | Phoenix to Gateway East | 0.28 | 28.50 | Resurfacing | \$275,379 | \$275,379 | | | |
| 37 | TIERRA ESTE | Edgemere to Montana | 1.17 | 47.00 | Resurfacing | \$1,174,432 | | | | \$1,174,432 |



3 Year Rollout

TOP 50 FY 2023

TOP 50 FY 2024

TOP 50 FY 2025





Street Bond Resurfacing and Reconstruction Proposal

| | Street Name | Resurfacing Limits | CL Mile | PCI | Proposed Treatment | Cost | FY23 | FY24 | FY25 | FY 26 - FY 32 |
|----|---------------|------------------------------|------------|-------|--------------------|-------------|-----------|-------------|-------------|------------------|
| 38 | SANTE FE | Paisano to Wyoming | 0.47 | 54.00 | Resurfacing | \$465,909 | | | | \$465,909 |
| 39 | FRED WILSON | Alabama to US-54 | 0.94 | 65.13 | Resurfacing | \$940,643 | | | | \$940,643 |
| 40 | ALABAMA | Maple to Mckelligan Canyon | 2.62 | 60.73 | Resurfacing | \$2,621,780 | | | | \$2,621,780 |
| | | Fred Wilson to Zion | 1.77 | 40.33 | Resurfacing | \$1,766,856 | | | | \$1,766,856 |
| 41 | BELVIDERE | Westwind to Via de la Paz | 1.45 | 48.53 | Resurfacing | \$1,450,000 | | | | \$1,450,000 |
| 42 | RICH BEEM | Edgemere to Ralph Seitsinger | 0.94 | 59.68 | Resurfacing | \$935,795 | | | | \$935,795 |
| 43 | RAYNOLDS | Durazno to Hastings | 1.09 | 60.35 | Resurfacing | \$1,087,689 | | | | \$1,087,689 |
| 44 | DELTA | Virginia to Coles | 0.55 | 40.62 | Resurfacing | \$551,515 | | | | \$551,515 |
| | | Boone to Alameda | 2.64 | 51.27 | Resurfacing | \$2,644,129 | | | | \$2,644,129 |
| | | Delta Bridge to San Marcial | 0.44 | 50.75 | Resurfacing | \$439,205 | | | | \$439,205 |
| 45 | HONDO PASS | Gateway North to Dyer | 0.67 | 47.20 | Resurfacing | \$672,159 | ¢4.60.040 | \$000.00F | ¢640.076 | |
| | | Diana to Railroad | 0.93 | 51.55 | Resurfacing | \$928,030 | \$160,019 | \$800,095 | \$640,076 | |
| | | Dyer to Diana | 0.29 | 11.00 | Reconstruction | \$3,480,000 | \$348,000 | \$1,740,000 | \$1,392,000 | |
| 46 | BARTLETT | Mesa to Thorn | 1.08 | 54.22 | Resurfacing | \$1,078,788 | | | | \$1,078,788 |
| 47 | SUN BOWL | Kern to Mesa | 0.25 | 62.08 | Resurfacing | \$247,538 | | | | \$247,538 |
| 48 | SCHUSTER | Sun Bowl to Prospect | 0.43 | 64.75 | Resurfacing | \$425,758 | | | | \$425,758 |
| | | Stanton to Brown | 0.82 | 57.42 | Resurfacing | \$819,318 | | \$819,318 | | |
| 49 | KANSAS | Yandell to Schuster | 0.56 | 50.88 | Resurfacing | \$561,174 | | | | \$561,174 |
| | | Paisano to Wyoming | 0.59 | 51.22 | Resurfacing | \$590,341 | | | | \$590,341 |
| 50 | HELEN OF TROY | Desert Blvd to Northwestern | 0.32 | 55.50 | Resurfacing | \$321,591 | | | | \$321,591 |



3 Year Rollout

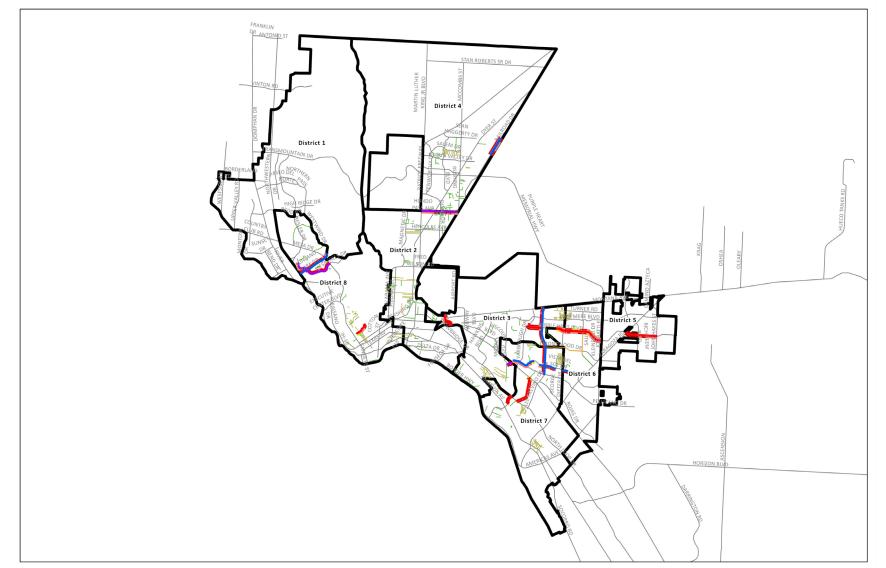
TOP 50 FY 2023

TOP 50 FY 2024

TOP 50 FY 2025







* see pg 47 - 52 for Top 50 Arterial detailed maps



3 Year Rollout





Residential Streets 3 Year Rollout



Proposed allocation:

Resurfacing: \$3.5M Bond / year + \$7M PAY-GO / year

Current PCIs drive the selection criteria

Target 66 PCI and below

Utility Clearances – selected streets not scheduled for utility cuts in the near future

Geographic Locations – where feasible, streets are selected to complete neighborhoods to provide improved connectivity of newly resurfaced streets





Residential Streets 3 Year Rollout



Based on the data and criteria, recommendations for the streets resurfacing program will be:

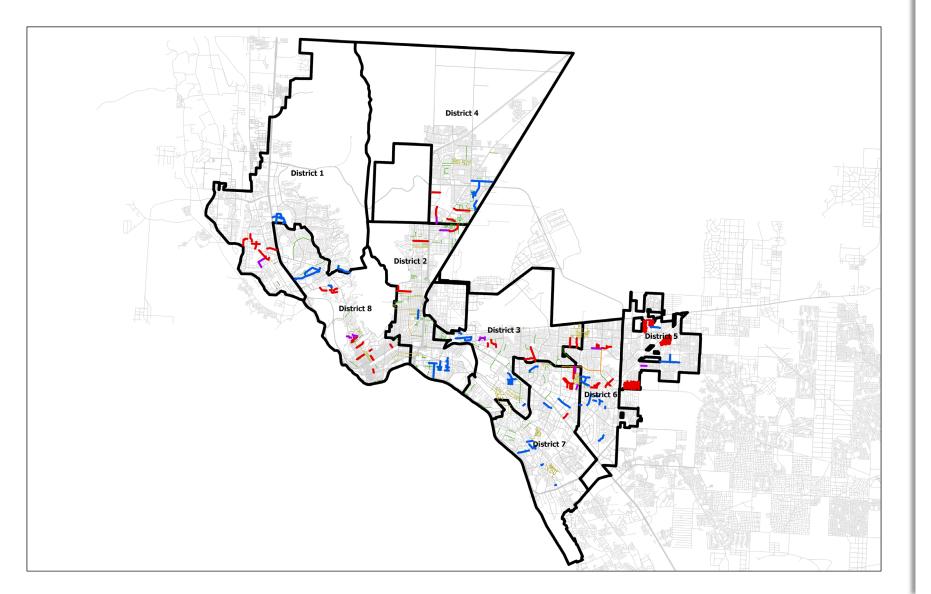
- Developed and brought to Council on a biennial basis
- In conjunction with the current Pay-Go selection process for the City's Residential Resurfacing Program





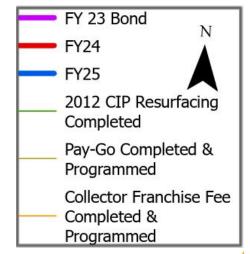


Resurfacing: Pay-Go \$7 M + 2022 Bond \$3.5 M





3-Year Rollout FY 23 - FY 25







Resurfacing: Pay-Go \$7 M + 2022 Bond \$3.5 M

| Residential FY 2023 Bond | | | | | Residential FY 2023 Bond | | | | | |
|--------------------------|-----------------|-----------------|------------------|---------------------|--------------------------|---------------|----------------------|--|--|--|
| District | Street | From | То | District | Street | From | То | | | |
| 1 | LOMBARDY AVE | Olmos St | Love Rd | 2 | ALPS DR | Dyer St | Diana Dr | | | |
| 1 | OLMOS ST | Sunset Dr | Lombardy Ave | Residential FY 2024 | | | | | | |
| | Residenti | al FY 2024 | | District | Street | From | То | | | |
| District | Street | From | То | 2 | EDGAR PAK AVE | Magnetic Dr | Gateway South Blvd | | | |
| 1 | LOVE RD | Country Club Rd | Emory Rd | 2 | LOUISIANA ST | Pierce Ave | McKelligon Canyon Rd | | | |
| 1 | MCCLINTOCK DR | Doniphan Dr | S Desert Blvd | 2 | MCKELLIGON CANYON RD | Alabama St | E Dead End | | | |
| 1 | MEMORY DR | Country Club Rd | Lindbergh St | 2 | PIERCE AVE | Alabama St | Copia St | | | |
| 1 | POST OAK DR | White Oak Dr | Montoya Dr | 2 | PIKES PEAK DR | Diana Dr | Hondo Pass Ave | | | |
| 1 | SHORTLY LN | Love Rd | Charl Ann St | | Residenti | al FY 2025 | | | | |
| 1 | STERLING DR | Country Club Rd | White Oak Dr | District | Street | From | То | | | |
| 1 | STOTTS DR | W Dead End | E Dead End | 2 | AUBURN ST | Delta Dr | Collingsworth St | | | |
| 1 | VISTA VERDE WAY | Love Rd | Vista Grande Cir | 2 | AWBREY ST | Auburn St | El Paso St | | | |
| 1 | WARRIORS DR | Lindbergh St | Mulberry Ave | 2 | BARCELONA DR | Flower Dr | Blanco Ave | | | |
| 1 | WHITE OAK DR | Sterling Dr | Post Oak Dr | 2 | BLANCO DR | Francis St | Cortez Dr | | | |
| | Residenti | al FY 2025 | | 2 | BRAND CT | W Dead End | Awbrey St | | | |
| District | Street | From | То | 2 | EL NIDO CT | W Dead End | Awbrey St | | | |
| 1 | CHIRICAHUA DR | Medano Dr | Paiute Way | 2 | FELIZ PL | Delta Dr | Robert Alva Ave | | | |
| 1 | JIVARO PL | Paiute Way | Tuscarora Dr | 2 | GEIGER AVE | W Dead End | Collingsworth St | | | |
| 1 | LAWNDALE DR | Oak Cliff Dr | Mesa Hills Dr | 2 | HUERTA ST | Delta Dr | Robert Alva Ave | | | |
| 1 | MEDANO DR | N Desert Blvd | Redd RD | 2 | LISBON ST | Delta Dr | Alameda Ave | | | |
| 1 | PAIUTE WAY | Iroquois Dr | Medano Dr | 2 | PARTELLO ST | Frankfort Ave | Porter Ave | | | |
| 1 | SOUTHWESTERN DR | Redd Rd | Tuscarora Dr | 2 | ROBERT ALVA AVE | Encino Dr | E Dead End | | | |
| 1 | TOTONACA DR | Medano | Cul de Sac | | | | | | | |







Resurfacing: Pay-Go \$7 M + 2022 Bond \$3.5 M

| | Residentia | al FY 2023 Bond | | | Residenti | al FY 2023 Bond | |
|-----------------|-------------------|-------------------|----------------|----------|--------------------|------------------------|--------------------|
| District | Street | From | То | District | Street | From | То |
| 3 | BELLROSE DR | Edgemere Blvd | Edgemere Blvd | 4 | STAHALA DR | Hondo Pass Ave | Major Sprague Ave |
| 3 | BROOKHAVEN DR | Bellrose Dr | Cielo Vista Dr | | Reside | ntial FY 2024 | |
| 3 | HONEYSUCKLE DR | Bellrose Dr | Cielo Vista Dr | District | Street | From | То |
| | Resider | ntial FY 2024 | | 4 | COHEN AVE | Gateway North Blvd | Kenworthy St |
| | | | | 4 | RUTHERFORD DR | Dyer St | Mount San Berdu Dr |
| District | Street | From | То | 4 | SANDERS AVE | Dyer St | McCombs St |
| 3 | CAMWOOD DR | Montwood Dr | Zanzibar Dr | 4 | STAHALA DR | Major Sprague Ave | Diana Dr |
| 3 | OAK DALE DR | W H Burges Dr | Edgemere Blvd | | Reside | ential FY 2025 | |
| 3 | RED SAILS DR | Pebble Hills Blvd | Edgemere Blvd | District | Street | From | То |
| 3 | RUNNING DEER DR | Pebble Hills Blvd | Edgemere Blvd | 4 | BLUE WING DR | Falcon Ave | Pompano Ave |
| 3 | SUNMOUNT DR | Viscount Blvd | W H Burges Dr | 4 | BOMARC ST | Manila Dr | Quail Ave |
| 3 | W H BURGES DR | Oak Dale Dr | Whitus Dr | 4 | PICKEREL DR | Porpoise Dr | Nike Ln |
| 3 | WHITUS DR | Shaver Dr | W H Burges Dr | 4 | QUAIL AVE | Dyer St | Railroad Dr |
| 3 | ZANZIBAR DR | Montwood Dr | Album Ave | 4 | SNARK LN | Zeus Dr | Pickerel Dr |
| | Resider | ntial FY 2025 | | | Residenti | al FY 2023 Bond | |
| District | Street | From | То | District | Street | From | То |
| 3 | APACHE ST | Navajo Dr | Cheyenne Trail | 5 | HUECO VALLEY | Hueco Cave | Tierra Rancho |
| 3 | AZTEC RD | Geronimo Dr | Cheyenne Trail | 5 | VENTANA | Tierra Este | Hidden Creek |
| 3 | CHEYENNE TRAIL | Apache St | Aztec Rd | | Reside | ntial FY 2024 | |
| 3 | CUBA DR | Phoenix Dr | Hunter Blvd | | 66 VARIOUS | STREETS (list page 25) | |
| 3 | DEL NORTE ST | Phoenix Dr | Yuma Dr | Residen | | ential FY 2025 | |
| 3 | PUERTO RICO ST | Phoenix Dr | Yuma Dr | District | Street | From | То |
| 3 | RANCHO ALEGRE WAY | Lilac Dr | Carolina Dr | 5 | CHARLES FOSTER AVE | Rich Beem Blvd | John Hayes St |
| 3 | WIELAND WAY | Hughey Cir | Airport Dr | 5 | JASON CRANDALL DR | Hueco Valley Dr | Tierra Tania |
| 3 | YUMA DR | Hunter Blvd | E Dead End | 5 | TIM FOSTER ST | Charles Foster Ave | Pebble Hills Blvd |







Resurfacing: Pay-Go \$7 M + 2022 Bond \$3.5 M

| | Residen | tial FY 2024 | | | Reside | ntial FY 2024 | | | Resident | tial FY 2024 | |
|----------|---------------------|------------------|------------------|----------|------------------|------------------|-------------------|----------|-------------------|------------------|-----------------|
| ніс | SH DENSITY MIN | IERAL BOND O | VERLAY | ı | HIGH DENSITY MI | NERAL BOND O | VERLAY | | HIGH DENSITY MIN | ERAL BOND OV | ERLAY |
| District | Street | From | То | District | Street | From | То | District | Street | From | То |
| 5 | ALICIA ARZOLA DR | Kari Anne Dr | Flora Alba Dr | 5 | HUECO PIT | Hueco Sands Dr | Hueco Mine Dr | 5 | SCARLET POINT | Honey Point Dr | Bailee Point Dr |
| 5 | ANGIE BOMBACH | Jean Louise St | Joan Francis Dr | 5 | HUECO SANDS | Hueco Pit Dr | Hueco Pit Dr | 5 | SHAWNA LAURINE CT | Flora Alba Dr | Kari Anne Dr |
| 5 | ANNA MARIE CT | S Dead End | Kari Anne Dr | 5 | HUECO VALLEY | Jason Crandall | Hueco Cave Dr | 5 | SHREYA | S Dead End | Montwood Dr |
| 5 | AQUILLA JANE CT | S Dead End | Kari Anne Dr | 5 | JEAN LOUISE ST | Flora Alba Dr | Carlos Bombach | 5 | SMOKEY POINT | Emerald Point Dr | Tim Foster |
| 5 | BAILEE POINT | Scarlet Point Dr | Pacific Point Dr | 5 | JENNY LAURIE CT | S Dead End | Kari Anne Dr | 5 | SPANISH POINT | Emerald Point Dr | Tim Foster |
| 5 | BELL POINT | Ralph Seitsinger | Derby Point Dr | 5 | JOAN FRANCIS | S Dead End | Montwood Dr | 5 | SUN FIRE BL | Windermere | Montwood Dr |
| 5 | CARLOS BOMBACH | Jean Louise St | Joan Francis Dr | 5 | KARI ANNE DR | Jean Louise St | E Dead End | 5 | SUNSET POINT | Ralph Seitsinger | Emerald Point |
| 5 | CRISTAL POINT | Scarlet Point Dr | Garden Point Dr | 5 | LEAH POINT | Dead End | Cristal Point Way | 5 | TIERRA ALYSSA DR | Tierra Roman | Rich Beem |
| 5 | DANA MICHELLE ST | Flora Alba Dr | Kari Anne Dr | 5 | LOANDA LN | Kari Anne Dr | Robert David Dr | 5 | TIERRA ARLETH CT | Tierra Isela | E Dead End |
| 5 | DEER POINT | Bell Point Dr | Scarlet Point Dr | 5 | MARTIN BAUMAN | Robert David Dr | Sun Fire Blvd | 5 | TIERRA AURORA DR | R C Poe | Tierra Flores |
| 5 | DERBY POINT | Ralph Seitsinger | Bell Point Dr | 5 | MUDDY POINT | Honey Point Dr | Deer point way | 5 | TIERRA FLORES DR | Tierra Isela | Rich Beem |
| 5 | DESERT SUN DR | Flora Alba Dr | Montwood Dr | 5 | NANCY LEE AV | Jean Louise St | Sun Fire Blvd | 5 | TIERRA ISELA DR | Tierra Aurora | N Dead End |
| 5 | EMERALD POINT | Dead End | Scarlet Point Dr | 5 | NIRVAN | Shreya St | E Dead End | 5 | TIERRA JEZREL LN | Tierra Isela | N Dead End |
| 5 | FLORA ALBA DR | Jean Louise St | Kari Anne Dr | 5 | IVY POINT | Dead End | Rudy Valdez Dr. | 5 | TIERRA NUNEZ CT | Tierra Aurora | E Dead End |
| 5 | GARDEN POINT | Rudy Valdez Dr | Scarlet Point Dr | 5 | PACIFIC POINT | Scarlet Point Dr | Tim Foster | 5 | TIERRA RANCHO ST | Rich Beem | Hueco Valley |
| 5 | GUYREX DR | W Dead End | Jean Louise St | 5 | PATRIOT POINT | Emerald Point Dr | Tim Foster | 5 | TIERRA ROMAN DR | S Dead End | Rich Beem |
| 5 | HONEY POINT | Bell Point Dr | Dead End | 5 | PAUL LUCY LANE | Kari Anne Dr | Robert David Dr | 5 | TIERRA SOPHIA PL | Tierra Flores | S Dead End |
| 5 | HUECO CAVE | Hueco Mine Dr | N Dead End | 5 | PERLA POINT | Ralph Seitsinger | Cristal Point Way | 5 | TUSCAN HILLS | Tuscany Hills | Rich Beem |
| 5 | HUECO END | Hueco Land Ln | E Dead End | 5 | RICHARD ALLAN DR | Robert David Dr | Montwood Dr | 5 | TUSCAN ROSE | Tuscan Sun | W Dead End |
| 5 | HUECO HILL | Hueco Cave Dr | Terra Rancho St | 5 | ROBERT DAVID DR | Nancy Lee | Joan Francis Dr | 5 | TUSCAN SUN | Tuscany Hills | Rich Beem |
| 5 | HUECO LAND LN | Hueco Hill Dr | Hueco Hill Dr | 5 | RUDY VALDEZ | Scarlet Point Dr | Tim Foster | 5 | TUSCANY HILLS | Tuscan Hills | N Dead End |
| 5 | HUECO MINE | Hueco Pit Dr | Hueco Cave Dr | 5 | SARAH RACHEL CT | S Dead End | Kari Anne Dr | 5 | WENDY REED DR | Robert David | Loanda |







Resurfacing: Pay-Go \$7 M + 2022 Bond \$3.5 M

| | Pasidonti | al FY 2023 Bond | | | Posidontial | FY 2023 Bond | | | Posidontia | l FY 2023 Bon | od. |
|----------|-----------------------|-------------------|-------------------|----------|-----------------|----------------------|---------------------|----------|-----------------------|---------------|---------------------------|
| District | Street | From | То | District | | From | То | District | | From | То |
| 6 | PRATT AVE | Lee Blvd | Saul Kleinfeld Dr | 7 | BILLE MARIE DR | | Robert Wynn | 8 | FLORENCE ST | | Kern Dr |
| 0 | | | Saul Kleinleid Dr | _ | | | • | | | Gregory Ave | |
| | | ential FY 2024 | | 7 | ROBERT WYNN ST | | Montwood Dr | | GREGORY AVE | Mesa St | Stanton St |
| District | Street | From | То | | Resident | ial FY 2024 | | 8 | KERN DR | Sun Bowl Dr | Mesa St |
| 6 | CAYUGA DR | Harkis Rd | Harkis Rd | District | Street | From | То | 8 | MCKELLIGON DR | Stanton St | Baltimore Ave |
| 6 | CREE CT | Harkis Rd | Cayuga Dr | 7 | BERT GREEN DR | Vista Del Sol | Leo Collins | | Residen | tial FY 2024 | |
| 6 | DICK MAYERS DR | Leroy Bonse | Marlys Larson St | 7 | BESSEMER DR | Vista Del Sol | Leo Collins | District | Street | From | То |
| 6 | FIREHOUSE DR | Francis Scobe Dr | Village Gate Dr | 7 | CHITO SAMANIEGO | Gateway West | Rojas | 8 | ANGE ST | Missouri Ave | Rio Grande Ave |
| 6 | FIREHOUSE DR | Alex Gurerro Cir | Montwood Dr | 7 | DALE DOUGLAS DR | Bob Mitchell | Montwood | 8 | BALTIMORE AVE | Stanton St | Campbell St |
| 6 | HARKIS RD | Pratt Ave | Great Spirit Cir | 7 | DICK RITTER DR | Vista Del Sol | Leo Collins | 8 | BLANCHARD AVE | Ange St | Kerby Ave |
| 6 | JUDITH RESNIK DR | Michael Smith Dr | Ronald McNair Dr | 7 | LEO COLLINS DR | Bessemer | Dale Douglas | 8 | CARNIVAL DR | Mardi Gras Dr | Confetti Dr |
| 6 | MARLYS LARSON | Dick Mayers Dr | McAuliffe Dr | 7 | LOU GRAHAM ST | Vista Del Sol | Leo Collins | 8 | CAROUSEL DR | Wallenberg | Pageant Dr |
| 6 | SAL BERROTERAN | Stone Castle Dr | Urbici Soler Dr | | Resident | ial FY 2025 | | 8 | CAROUSEL DR | Rubin Dr | Festival Dr |
| 6 | STONE CASTLE DR | Saul Kleinfeld Dr | Vere Leasure Dr | District | Street | From | То | 8 | FLORENCE ST | Paisano | San Antonio |
| 6 | VILLAGE GATE DR | Iron Gate Way | E Dead End | 7 | BORUNDA LN | Old County Rd | Teodoso | 8 | MISSISSIPPI AVE | Kansas St | Florence St |
| | Reside | ential FY 2025 | | 7 | BURNHAM RD | Lomaland | Lee Trevino | 8 | MISSISSIPPI AVE | Rowena Way | Kern Dr/ Baltimore Ave |
| District | Street | From | То | 7 | GREENHAVEN LN | New Haven | Roseway | 8 | PALM ST | Montana Ave | Missouri Ave |
| 6 | BING CROSBY DR | James Grant Dr | Bunky Henry Ln | 7 | JAMES WATT DR | Lee Trevino | Pendale | 8 | RIVER AVE | Los Angeles | Florence St |
| 6 | BUNKY HENRY LN | George Dieter Dr | Bogart Pl | 7 | JANWAY DR | Springwood | Yarbrough | 8 | RIVER AVE | Octavia | Noble |
| 6 | CHELITA DR | Vista Del Sol | Dick Mayers Dr | 7 | NEW HAVEN DR | Roseway | Sargent | 8 | UNIVERSITY AVE | Kansas St | Ange St |
| 6 | DOUBLE JAY DR | Loma Verde Dr | Whirlaway | 7 | PRADO RD | Villanova | Alameda | 8 | WALLENBERG DR | Mesa Hills Dr | Sun Crest Dr |
| 6 | GENE TORRES DR | Pellicano | Vista Del Sol | 7 | SARGENT LN | New Haven | N Dead End | 8 | WALLENBERG DR | W Dead End | Carousel Dr |
| 6 | HENRY PHIPPS DR | Scott Simpson | Vista Del Sol | 7 | SMITH RD | New Haven | Wells | | Residen | tial FY 2025 | |
| 6 | JAMES GRANT DR | George Dieter Dr | Janet Coles | 7 | ZENAIDA LN | Marlicia | Socorro Rd | District | Street | From | То |
| 6 | JENNIFER DR | George Dieter Dr | Greg Powers | | | | | 8 | CABARET DR | Mesa Hills Dr | Carousel Dr |
| 6 | PICASSO DR | Zaragoza | Da Vinci | | | | | 8 | DE LEON DR | Marimba Dr | Mesa St |
| 6 | WHIRLAWAY DR | Double Jay | Thunder Trail | | | | | 8 | FIESTA DR | Castile Ave | De Leon Dr |
| 6 | WHISTLER LN | Vista Del Sol | Picasso | | _ | | | | | | |
| 6 | WINSLOW HOMER | Vista Del Sol | Fred Carter | | | | | | | | |
| | | | | • | | | | | - | • | |

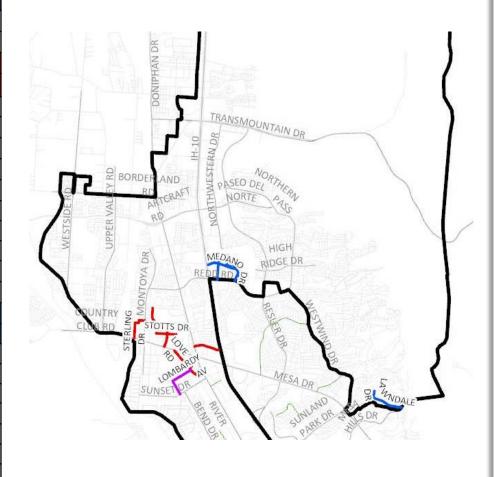






Resurfacing: Pay-Go \$7 M + 2022 Bond \$3.5 M

| | Residential F | Y 2023 Bond | |
|----------|-----------------|------------------------|------------------|
| District | Street | From | То |
| 1 | LOMBARDY AVE | Olmos St | Love Rd |
| 1 | OLMOS ST | Sunset Dr | Lombardy Ave |
| | Residenti | al FY 2024 | |
| District | Street | From | То |
| 1 | LOVE RD | Country Club Rd | Emory Rd |
| 1 | MCCLINTOCK DR | Doniphan Dr | S Desert Blvd |
| 1 | MEMORY DR | Country Club Rd | Lindbergh St |
| 1 | POST OAK DR | White Oak Dr | Montoya Dr |
| 1 | SHORTLY LN | Love Rd | Charl Ann St |
| 1 | STERLING DR | Country Club Rd | White Oak Dr |
| 1 | STOTTS DR | W Dead End | E Dead End |
| 1 | VISTA VERDE WAY | Love Rd | Vista Grande Cir |
| 1 | WARRIORS DR | Lindbergh St | Mulberry Ave |
| 1 | WHITE OAK DR | Sterling Dr | Post Oak Dr |
| | Residenti | al FY 2025 | |
| District | Street | From | То |
| 1 | CHIRICAHUA DR | Medano Dr | Paiute Way |
| 1 | JIVARO PL | Paiute Way | Tuscarora Dr |
| 1 | LAWNDALE DR | Oak Cliff Dr | Mesa Hills Dr |
| 1 | MEDANO DR | N Desert Blvd | Redd RD |
| 1 | PAIUTE WAY | Iroquois Dr | Medano Dr |
| 1 | SOUTHWESTERN DR | Redd Rd | Tuscarora Dr |
| 1 | TOTONACA DR | Medano | Cul de Sac |



^{*} see pg 54-56 for District 1 detailed maps



DISTRICT 1 FY 23 - FY 25

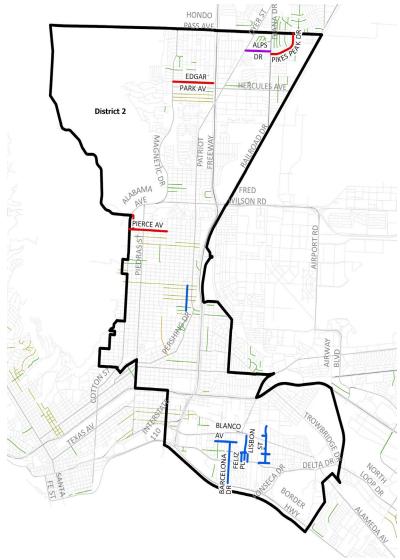






Resurfacing: Pay-Go \$7 M + 2022 Bond \$3.5 M


| Resid | Residential FY 2023 Bond | | | | | | | | | |
|----------------------|--------------------------|-----------------------|--|--|--|--|--|--|--|--|
| Street | From | То | | | | | | | | |
| ALPS DR | Dyer St | Diana Dr | | | | | | | | |
| Re | esidential FY 202 | 24 | | | | | | | | |
| Street | From | То | | | | | | | | |
| EDGAR PAK AVE | Magnetic Dr | Gateway South Blvd | | | | | | | | |
| LOUISIANA ST | Pierce Ave | McKelligon Canyon | | | | | | | | |
| MCKELLIGON CANYON | Alabama St | E Dead End | | | | | | | | |
| PIERCE AVE | Alabama St | Copia St | | | | | | | | |
| PIKES PEAK DR | Diana Dr | Hondo Pass Ave | | | | | | | | |
| Re | esidential FY 202 | 25 | | | | | | | | |
| Street | From | То | | | | | | | | |
| AUBURN ST | Delta Dr | Collingsworth St | | | | | | | | |
| AWBREY ST | Auburn St | El Paso St | | | | | | | | |
| BARCELONA DR | Flower Dr | Blanco Ave | | | | | | | | |
| BLANCO DR | Francis St | Cortez Dr | | | | | | | | |
| BRAND CT | W Dead End | Awbrey St | | | | | | | | |
| EL NIDO CT | W Dead End | Awbrey St | | | | | | | | |
| FELIZ PL | Delta Dr | Robert Alva Ave | | | | | | | | |
| GEIGER AVE | W Dead End | Collingsworth St | | | | | | | | |
| HUERTA ST | Delta Dr | Robert Alva Ave | | | | | | | | |
| LISBON ST | Delta Dr | Alameda Ave | | | | | | | | |
| PARTELLO ST | Frankfort Ave | Porter Ave | | | | | | | | |
| ROBERT ALVA AVE | Encino Dr | E Dead End | | | | | | | | |







DISTRICT 2 FY 23 - FY 25

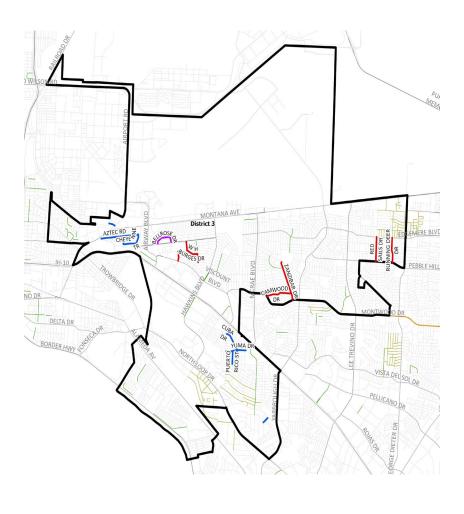






Resurfacing: Pay-Go \$7 M + 2022 Bond \$3.5 M


| Residential FY 2023 Bond | | | |
|--------------------------|---------------------|----------------|--|
| Street | From | То | |
| BELLROSE DR | Edgemere Blvd | Edgemere Blvd | |
| BROOKHAVEN DR | Bellrose Dr | Cielo Vista Dr | |
| HONEYSUCKLE DR | Bellrose Dr | Cielo Vista Dr | |
| F | Residential FY 2024 | 4 | |
| Street | From | То | |
| CAMWOOD DR | Montwood Dr | Zanzibar Dr | |
| OAK DALE DR | W H Burges Dr | Edgemere Blvd | |
| RED SAILS DR | Pebble Hills Blvd | Edgemere Blvd | |
| RUNNING DEER DR | Pebble Hills Blvd | Edgemere Blvd | |
| SUNMOUNT DR | Viscount Blvd | W H Burges Dr | |
| W H BURGES DR | Oak Dale Dr | Whitus Dr | |
| WHITUS DR | Shaver Dr | W H Burges Dr | |
| ZANZIBAR DR | Montwood Dr | Album Ave | |
| F | Residential FY 202! | 5 | |
| Street | From | То | |
| APACHE ST | Navajo Dr | Cheyenne Trail | |
| AZTEC RD | Geronimo Dr | Cheyenne Trail | |
| CHEYENNE TRAIL | Apache St | Aztec Rd | |
| CUBA DR | Phoenix Dr | Hunter Blvd | |
| DEL NORTE ST | Phoenix Dr | Yuma Dr | |
| PUERTO RICO ST | Phoenix Dr | Yuma Dr | |
| RANCHO ALEGRE WAY | Lilac Dr | Carolina Dr | |
| WIELAND WAY | Hughey Cir | Airport Dr | |
| YUMA DR | Hunter Blvd | E Dead End | |



^{*} see pg 60-62 for District 3 detailed maps



DISTRICT 3 FY 23 - FY 25

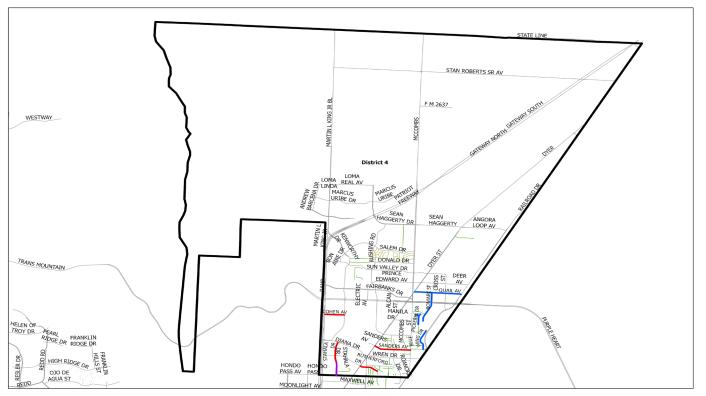






\$10.5M/year - Residential Streets

Resurfacing: Pay-Go \$7 M + 2022 Bond \$3.5 M



| Residential FY 2023 Bond | | | Residential FY 2025 | | |
|--------------------------|--------------------|--------------------|--|-------------|-------------|
| Street | From | То | Street | From | То |
| STAHALA DR | Hondo Pass Ave | Major Sprague Ave | BLUE WING DR | Falcon Ave | Pompano Ave |
| Residential FY 2024 | | BOMARC ST | Manila Dr | Quail Ave | |
| Street | From | То | PICKEREL DR | Porpoise Dr | Nike Ln |
| COHEN AVE | Gateway North Blvd | Kenworthy St | | • | |
| RUTHERFORD DR | Dyer St | Mount San Berdu Dr | QUAIL AVE | Dyer St | Railroad Dr |
| SANDERS AVE | Dyer St | McCombs St | SNARK LN | Zeus Dr | Pickerel Dr |
| STAHALA DR | Major Sprague Ave | Diana Dr | * see pg 63 for District 4 detailed maps | | |



DISTRICT 4 FY 23 - FY 25



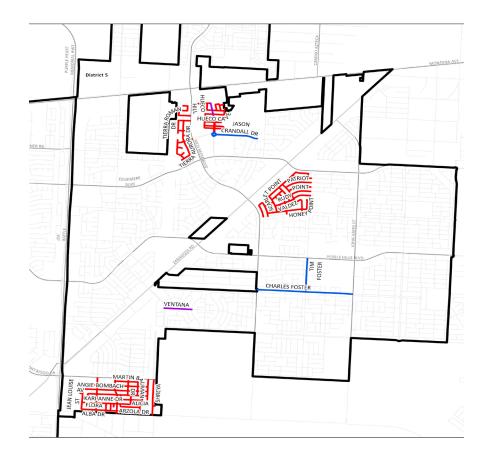




Resurfacing: Pay-Go \$7 M + 2022 Bond \$3.5 M


| Residential FY 2023 Bond | | | |
|-----------------------------------|-------------|---------------|--|
| Street | From | То | |
| HUECO VALLEY | Hueco Cave | Tierra Rancho | |
| VENTANA | Tierra Este | Hidden Creek | |
| Residential FY 2024 | | | |
| HIGH DENSITY MINERAL BOND OVERLAY | | | |
| 66 VARIOUS STREETS | | | |
| * see pg. 25 | | | |

| Residential FY 2025 | | | |
|-----------------------|---------------------------|-------------------|--|
| Street | From | То | |
| CHARLES FOSTER AVE | Rich Beem Blvd | John Hayes St | |
| JASON CRANDALL DR | Hueco Valley Dr | Tierra Tania | |
| TIM FOSTER ST | Charles Foster Ave | Pebble Hills Blvd | |





DISTRICT 5 FY 23 - FY 25





\$10.5M/year - Residential Streets Resurfacing: Pay-Go \$7 M + 2022 Bond \$3.5 M

High Density Mineral Bond Overlay (HA5)
Proposing the application of HA5 within District 5

- D5 residential streets have a **PCI average of 85.23** minimizing the candidates for street resurfacing
- HA5 is tool that will extend the life of our City's street pavements
- Recommend on use of greater than 70 before deteriorating to a lower PCI that ultimately requires resurfacing
- HA5 costs are a fraction of traditional resurfacing costs, treats 4 to 5 times more pavement area as compared to street resurfacing

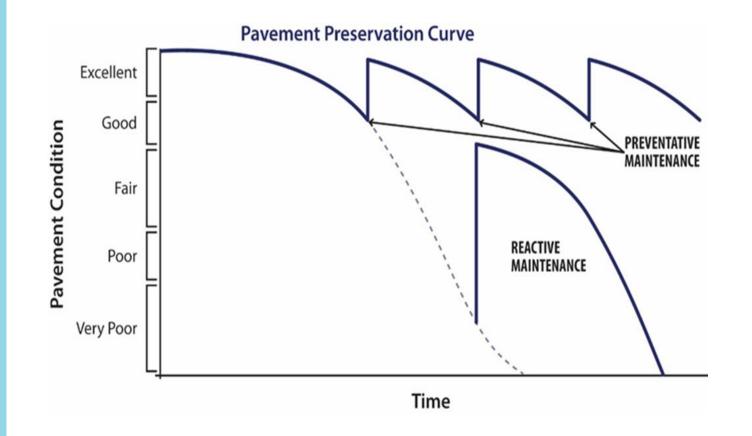


DISTRICT 5 FY 23 - FY 25

| RESIDENTIAL Street | | |
|--------------------|-------------|--|
| DISTRICT | PCI Average | |
| 1 | 71.10 | |
| 2 | 61.27 | |
| 3 | 60.27 | |
| 4 | 69.33 | |
| 5 | 85.23 | |
| 6 | 68.89 | |
| 7 | 56.40 | |
| 8 | 62.28 | |



PAVEMENT PRESERVATION PRACTICES





Pavement Preservation Methods Include:

- Seals
- Scrubs
- Micro-surfacing
- Thin overlays
- Resurfacing

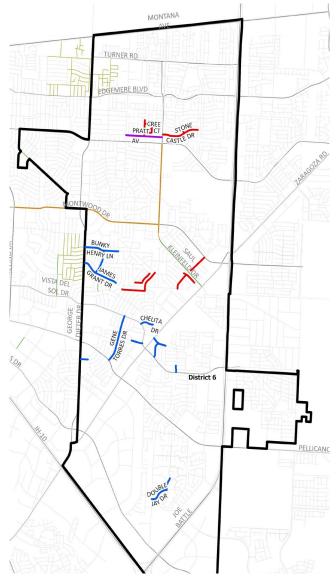
All provide various levels of extended street pavement's service life.





Resurfacing: Pay-Go \$7 M + 2022 Bond \$3.5 M

| Residential FY 2023 Bond | | | |
|--------------------------|----------------------------|-------------------|--|
| Street | From | То | |
| PRATT AVE | Lee Blvd | Saul Kleinfeld Dr | |
| | Residential FY 2024 | | |
| Street | From | То | |
| CAYUGA DR | Harkis Rd | Harkis Rd | |
| CREE CT | Harkis Rd | Cayuga Dr | |
| DICK MAYERS DR | Leroy Bonse | Marlys Larson St | |
| FIREHOUSE DR | Francis Scobe Dr | Village Gate Dr | |
| FIREHOUSE DR | Alex Guererro Cir | Montwood Dr | |
| HARKIS RD | Pratt Ave | Great Spirit Cir | |
| JUDITH RESNIK DR | Michael Smith Dr | Ronald McNair Dr | |
| MARLYS LARSON ST | Dick Mayers Dr | McAuliffe Dr | |
| SAL BERROTERAN DR | Stone Castle Dr | Urbici Soler Dr | |
| STONE CASTLE DR | Saul Kleinfeld Dr | Vere Leasure Dr | |
| VILLAGE GATE DR | Iron Gate Way | E Dead End | |
| | Residential FY 2025 | | |
| Street | From | То | |
| BING CROSBY DR | James Grant Dr | Bunky Henry Ln | |
| BUNKY HENRY LN | George Dieter Dr | Bogart Pl | |
| CHELITA DR | Vista Del Sol | Dick Mayers Dr | |
| DOUBLE JAY DR | Loma Verde Dr | Whirlaway | |
| GENE TORRES DR | Pellicano | Vista Del Sol | |
| HENRY PHIPPS DR | Scott Simpson | Vista Del Sol | |
| JAMES GRANT DR | George Dieter Dr | Janet Coles | |
| JENNIFER DR | George Dieter Dr | Greg Powers | |
| PICASSO DR | Zaragoza | Da Vinci | |
| WHIRLAWAY DR | Double Jay | Thunder Trail | |
| WHISTLER LN | Vista Del Sol | Picasso | |
| WINSLOW HOMER DR | Vista Del Sol | Fred Carter | |



* see pg. 72-75 for District 6 detailed maps



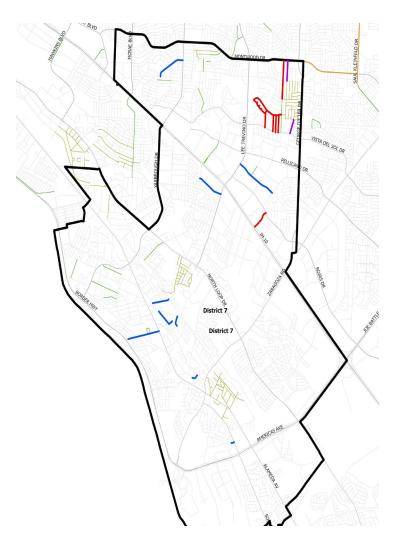
DISTRICT 6 FY 23 - FY 25





Resurfacing: Pay-Go \$7 M + 2022 Bond \$3.5 M


| Residential FY 2023 Bond | | | | |
|--------------------------|---------------------|----------------|--|--|
| Street | From | То | | |
| BILLE MARIE DR | Vista Del Sol | Robert Wynn St | | |
| ROBERT WYNN ST | Trawood Dr | Montwood Dr | | |
| Re | esidential FY 2024 | | | |
| Street | From | То | | |
| BERT GREEN DR | Vista Del Sol | Leo Collins | | |
| BESSEMER DR | Vista Del Sol | Leo Collins | | |
| CHITO SAMANIEGO DR | Gateway West | Rojas | | |
| DALE DOUGLAS DR | Bob Mitchell | Montwood | | |
| DICK RITTER DR | Vista Del Sol | Leo Collins | | |
| LEO COLLINS DR | Bessemer | Dale Douglas | | |
| LOU GRAHAM ST | Vista Del Sol | Leo Collins | | |
| Re | Residential FY 2025 | | | |
| Street | From | То | | |
| BORUNDA LN | Old County Rd | Teodoso | | |
| BURNHAM RD | Lomaland | Lee Trevino | | |
| GREENHAVEN LN | New Haven | Roseway | | |
| JAMES WATT DR | Lee Trevino | Pendale | | |
| JANWAY DR | Springwood | Yarbrough | | |
| NEW HAVEN DR | Roseway | Sargent | | |
| PRADO RD | Villanova | Alameda | | |
| SARGENT LN | New Haven | N Dead End | | |
| SMITH RD | New Haven | Wells | | |
| ZENAIDA LN | Marlicia | Socorro Rd | | |



^{*} see pg 76-79 for District 7 detailed maps



DISTRICT 7 FY 23 - FY 25

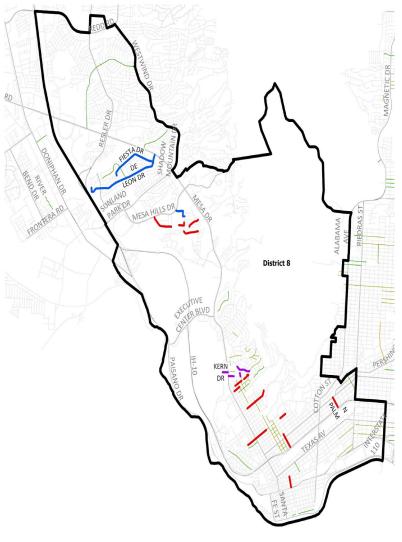






Resurfacing: Pay-Go \$7 M + 2022 Bond \$3.5 M

| Residential FY 2023 Bond | | | |
|--------------------------|----------------------------|------------------------|--|
| Street | From | То | |
| FLORENCE ST | Gregory Ave | Kern Dr | |
| GREGORY AVE | Mesa St | Stanton St | |
| KERN DR | Sun Bowl Dr | Mesa St | |
| MCKELLIGON DR | Stanton St | Baltimore Ave | |
| | Residential FY 2024 | | |
| Street | From | То | |
| ANGE ST | Missouri Ave | Rio Grande Ave | |
| BALTIMORE AVE | Stanton St | Campbell St | |
| BLANCHARD AVE | Ange St | Kerby Ave | |
| CARNIVAL DR | Mardi Gras Dr | Confetti Dr | |
| CAROUSEL DR | Wallenberg | Pageant Dr | |
| CAROUSEL DR | Rubin Dr | Festival Dr | |
| FLORENCE ST | Paisano | San Antonio | |
| MISSISSIPPI AVE | Kansas St | Florence St | |
| MISSISSIPPI AVE | Rowena Way | Kern Dr/ Baltimore Ave | |
| PALM ST | Missouri Ave | Montana Ave | |
| RIVER AVE | Los Angeles Dr | Florence St | |
| RIVER AVE | Octavia | Noble | |
| UNIVERSITY AVE | Kansas St | Ange St | |
| WALLENBERG DR | Mesa Hills Dr | Sun Crest Dr | |
| WALLENBERG DR | W Dead End | Carousel Dr | |
| Residential FY 2025 | | | |
| Street | From | То | |
| CABARET DR | Mesa Hills Dr | Carousel Dr | |
| DE LEON DR | Marimba Dr | Mesa St | |
| FIESTA DR | Castile Ave | De Leon Dr | |



* see pg 80-82 for District 8 detailed maps



DISTRICT 8 FY 23 - FY 25







Collector Franchise Fee Streets Resurfacing: \$3M/year

| Year | District | Location | From | То |
|-------|----------|----------------|------------------------|-------------------|
| FY 20 | 4 | RUSHING | Fairbanks | Salem |
| F1 2U | 4 | SUN VALLEY | McCombs | Cross |
| FY 21 | 6 | SAUL KLEINFELD | Gwen Evans | Zaragoza |
| FT ZI | 3.5 | EDGEMERE | Aberdeen | Red Sails |
| | 3.5 | EDGEMERE | Red Sails | George Dieter |
| FY 22 | 1.8 | BELVIDERE | Mesa | Westwind |
| F1 22 | 2 | СОРІА | Altura | Pershing |
| | 7 | GILES | Gateway East | Heid |
| FY 23 | 5,6 | SAUL KLEINFELD | Gwen Evans | Pebble Hills |
| FY 23 | 3,5,6,7 | MONTWOOD | Lee Trevino | Saul Kleinfeld |
| | 4 | ANGORA LOOP | Dyer | Railroad |
| FY 24 | 4 | KENWORTHY | Diana | Loop 375 Frontage |
| | 4 | DIANA | Gateway North | Dyer |
| | 7 | BORDEAUX DR | North Loop | Betel |
| | 7 | BURGUNDY | North Loop | Betel |
| | 2 | EL PASO DRIVE | Alameda | Silverio |
| FY 25 | 8 | FESTIVAL DR | Cactus Pointe (length) | Stanton |
| | 1 | THORN | Doniphan | Desert Blvd |
| | 8 | THORN | Desert Blvd | Redd |
| | 3 | WESTMORELAND | Gateway West | Viscount |



FY 20 - FY 22 Complete
FY 23 - Programmed

For Discussion

FY 24 - FY 25 Proposed Collectors





THORN

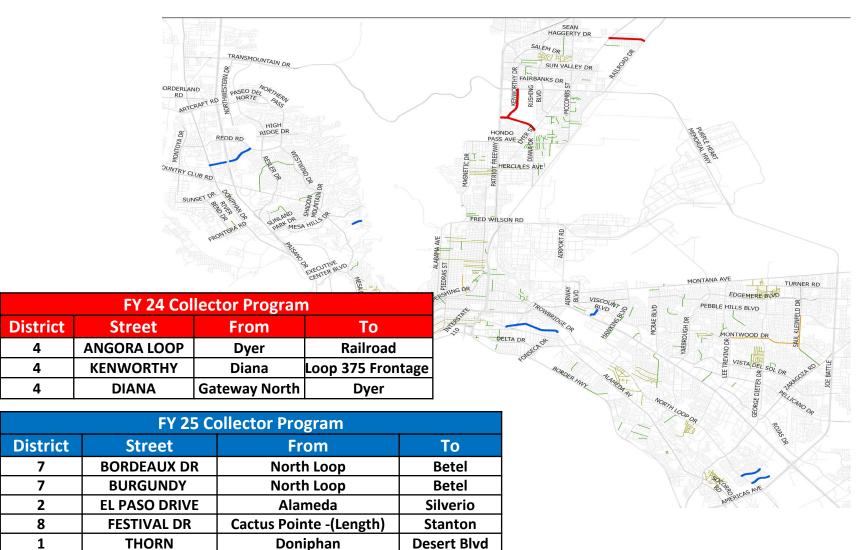
WESTMORELAND

8

Desert Blvd

Gateway West

Collector Franchise Fee Streets Resurfacing: \$3M/year




Redd

Viscount

* see pg 82-85 Collector Program detailed maps



FY 24 - FY 25 Collector Program







Discussion and Action

Discussion and action approving a proposed project list of arterials and residential streets to be improved pursuant to the Community Progress Bond approved by City of El Paso voters on November 8, 2022



- Developed and brought to Council on a biennial basis
- In conjunction with the current Pay-Go selection process for the City's Residential Resurfacing Program





\$17.3 M - Connectivity

Project phasing: Airway, Resler, and Montwood

- Consultant selection
- Design/Survey
- Right of Way
- Utility Relocation
- Procurement
- Construction
- Airway Right of Way acquisition anticipate smooth process, this project will be the baseline for the other two projects to follow
- Resler 404 coordination required for this extension will increase the time for design
- Montwood Right of Way extends through many parcels and this phase will be the longest of the three projects







\$17.3 M - Connectivity



AIRWAY BLVD. EXTENSION



Extensions:

- Airway Blvd.
- · N Resler Dr.
- Montwood Blvd.






\$1.5 M / YR - Traffic Signals - Intersection Safety

List of Designed traffic signals:

| Project Location | Status |
|---------------------------------|---|
| Zaragoza and Castner | |
| Frontera Roxbury School Flasher | |
| PDN and N Pass | |
| Hawkins and Burgess | Projects have been designed and ready to place out to bid |
| Lee Trevino and Ivanhoe | loady to place out to bla |
| Dyer and Tiger Eye | |
| Northloop and Burgundy | |









Current backlog of intersections requiring traffic signals: (more signals are expected to be added annually)

| REPRESENTATIVE DISTRICT | WARRANTED INTERSECTION | WARRANTED DATE |
|-------------------------|--------------------------|-------------------|
| 3, 7 | Yarbrough & San Paulo Dr | Sep-20 |
| 5 | Edgemere & John Hayes | Nov-19 |
| 5 | Tierra Este & RC Poe | Jan-20 |
| 1 | Redd & Gus Rallis | Sep-19 |
| 3 | Alameda & Polo Inn | Nov-20 |

Bond funding will provide up to 3 new signalized intersections to be designed and constructed yearly for the Bond's duration





Next Steps

- Parks Rollout
- 2024 Recreation Reimagined Bond Framework







Mission

Deliver exceptional services to support a high quality of life and place for our community

Vision

Develop a vibrant regional economy, safe and beautiful neighborhoods and exceptional recreational, cultural and educational opportunities powered by a high performing government

☆ Values

Integrity, Respect, Excellence, Accountability, People



Misión

Brindar servicios excepcionales para respaldar una vida y un lugar de alta calidad para nuestra comunidad

Visión

Desarrollar una economía regional vibrante, vecindarios seguros y hermosos y oportunidades recreativas, culturales y educativas excepcionales impulsadas por un gobierno de alto desempeño

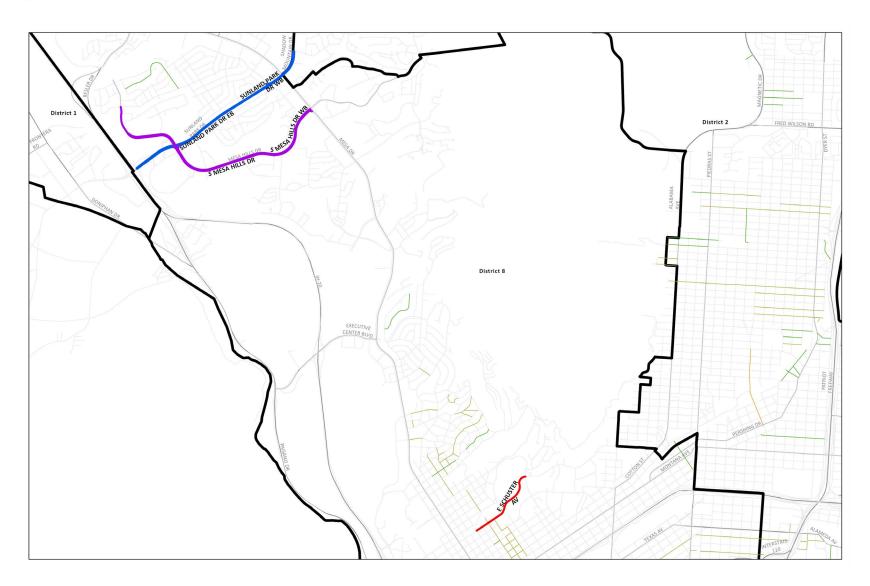
☆ Valores

Integridad, Respeto, Excelencia, Responsabilidad, Personas



TOP 50 ARTERIALS

Program





3 Year Rollout TOP 50 ARTERIALS

TOP 50 FY23

}

TOP 50 FY24

À

TOP 50 FY25

2012 CIP Resurfacing Completed

Pay-Go Completed & Programmed

Collector Franchise Fee Completed & Programmed



TOP 50 ARTERIALS Program





3 Year Rollout TOP 50 ARTERIALS

TOP 50 FY23

TOP 50 FY24



TOP 50 FY25



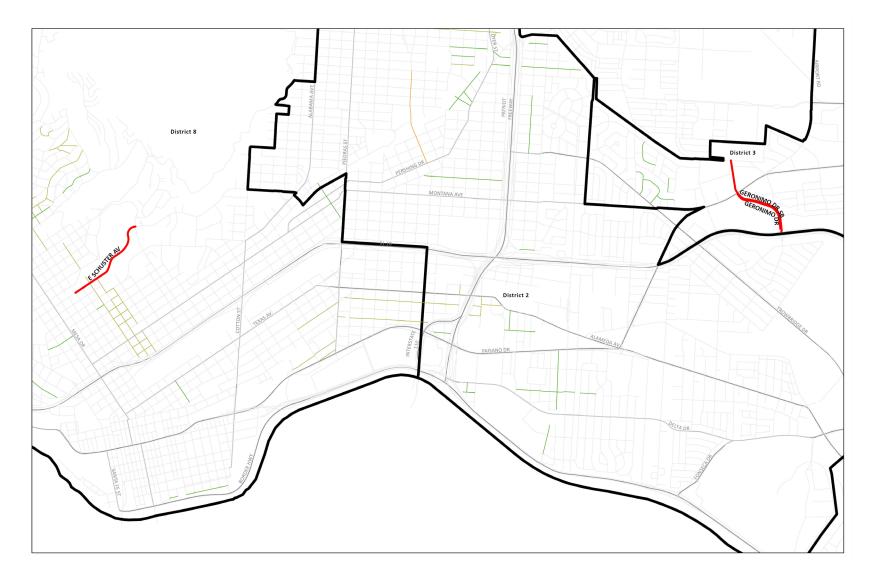
Pay-Go Completed & Programmed

Collector Franchise Fee Completed & Programmed











3 Year Rollout TOP 50 ARTERIALS

TOP 50 FY23

TOP 50 FY24

TOP 50 FY25

2012 CIP Resurfacing Completed

Pay-Go Completed & Programmed

Districts

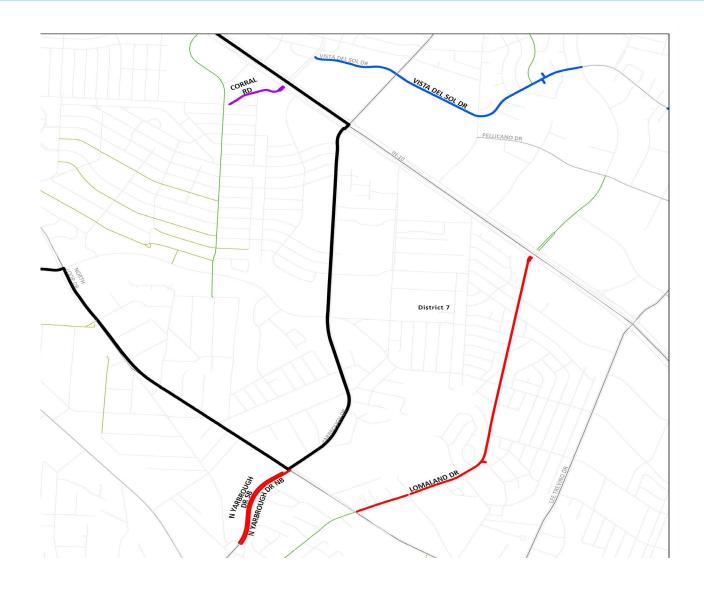
Collector Franchise Fee Completed & Programmed





TOP 50 ARTERIALS

Program





3 Year Rollout TOP 50 ARTERIALS

TOP 50 FY23

l

TOP 50 FY24

À

TOP 50 FY25

2012 CIP Resurfacing Completed

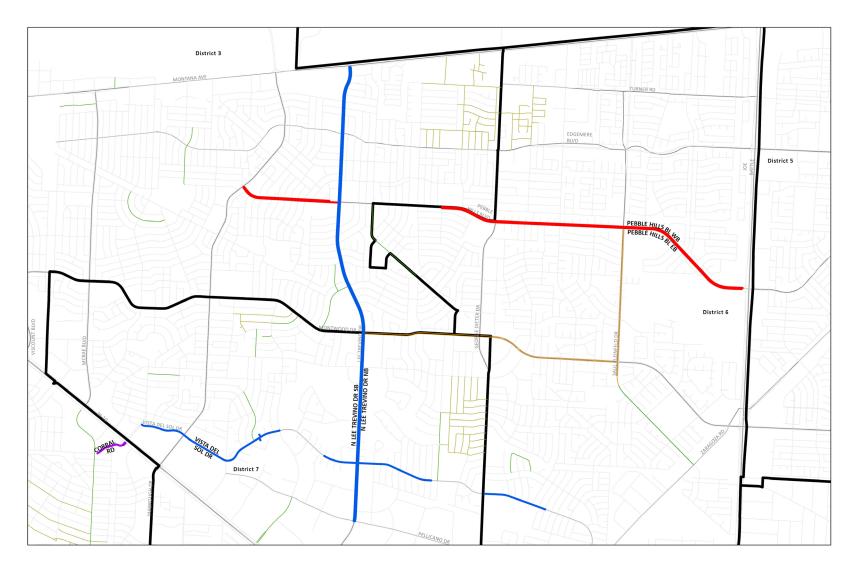
Pay-Go Completed & Programmed

Collector Franchise Fee
Completed &
Programmed





TOP 50 ARTERIALS Program





3 Year Rollout **TOP 50 ARTERIALS**

TOP 50 FY23

TOP 50 FY24

TOP 50 FY25

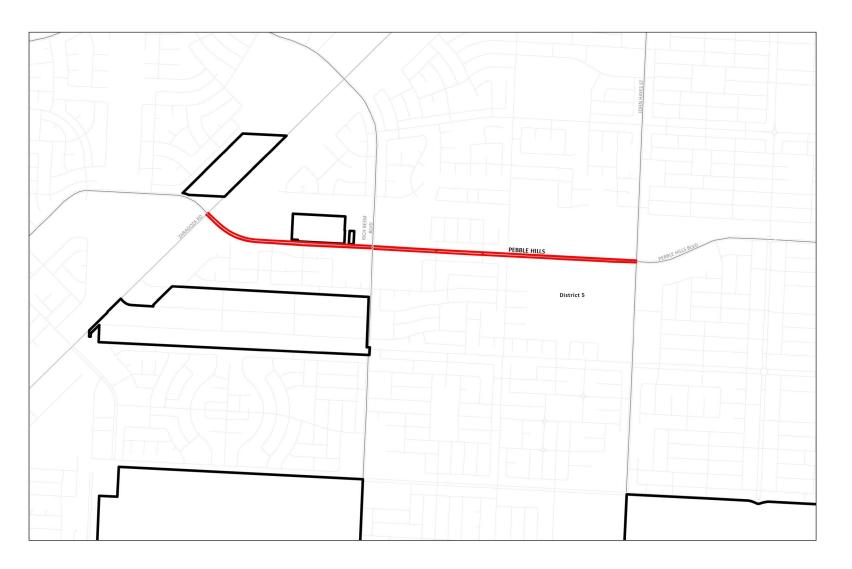
2012 CIP Resurfacing Completed

Pay-Go Completed & Programmed

Collector Franchise Fee Completed & Programmed









3 Year Rollout TOP 50 ARTERIALS

TOP 50 FY24
TOP 50 FY25
2012 CIP Resurfacing Completed
Pay-Go Completed & Programmed
Collector Franchise Fee Completed & Programmed

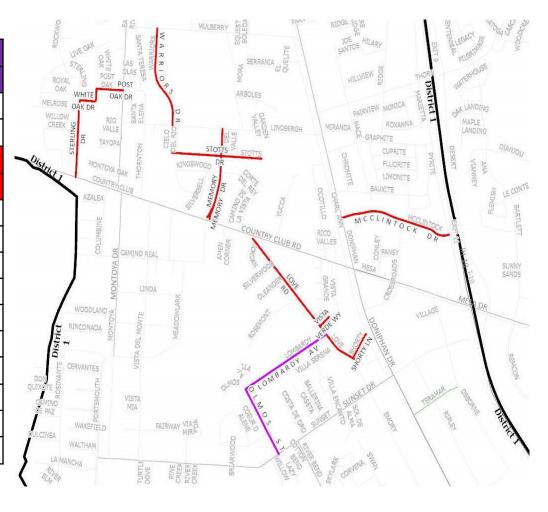
TOP 50 FY23





Resurfacing: Pay-Go \$7 M + 2022 Bond \$3.5 M

| Residential FY 2023 Bond | | | | |
|--------------------------|-------------------|------------------|--|--|
| Street | From | То | | |
| LOMBARDY AVE | Olmos St | Love Rd | | |
| OLMOS ST | Sunset Dr | Lombardy Ave | | |
| R | esidential FY 202 | 4 | | |
| Street | From | То | | |
| LOVE RD | Country Club Rd | Emory Rd | | |
| MCCLINTOCK DR | Doniphan Dr | S Desert Blvd | | |
| MEMORY DR | Country Club Rd | Lindbergh St | | |
| POST OAK DR | White Oak Dr | Montoya Dr | | |
| SHORTLY LN | Love Rd | Charl Ann St | | |
| STERLING DR | Country Club Rd | White Oak Dr | | |
| STOTTS DR | W Dead End | E Dead End | | |
| VISTA VERDE WAY | Love Rd | Vista Grande Cir | | |
| WARRIORS DR | Lindbergh St | Mulberry Ave | | |
| WHITE OAK DR | Sterling Dr | Post Oak Dr | | |



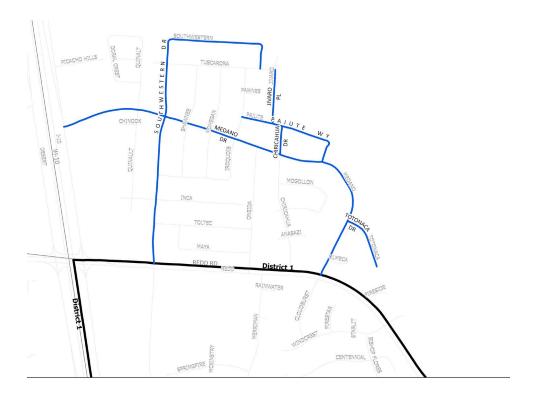






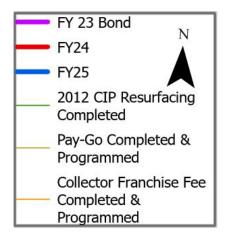


Resurfacing: Pay-Go \$7 M + 2022 Bond \$3.5 M



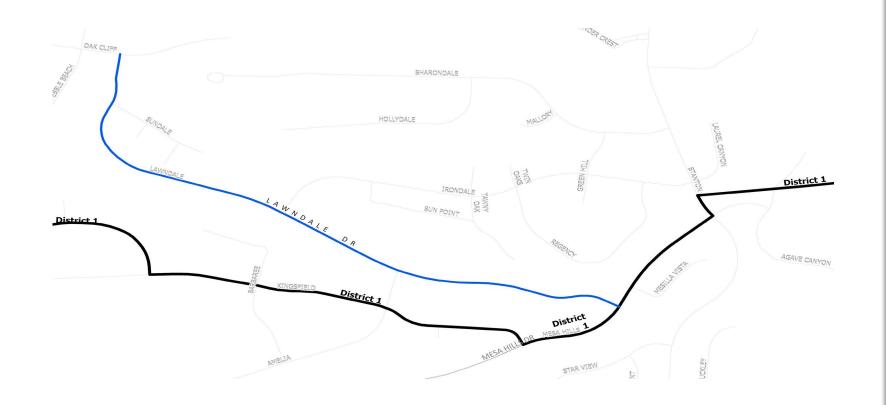
| Residential FY 2025 | | | | |
|---------------------|---------------|--------------|--|--|
| Street | From | То | | |
| CHIRICAHUA DR | Medano Dr | Paiute Way | | |
| JIVARO PL | Paiute Way | Tuscarora Dr | | |
| MEDANO DR | N Desert Blvd | Redd RD | | |
| PAIUTE WAY | Iroquois Dr | Medano Dr | | |
| SOUTHWESTERN DR | Redd Rd | Tuscarora Dr | | |
| TOTONACA DR | Medano | Cul de Sac | | |





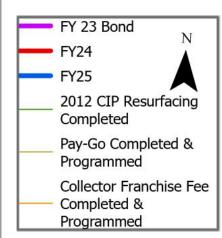


Resurfacing: Pay-Go \$7 M + 2022 Bond \$3.5 M



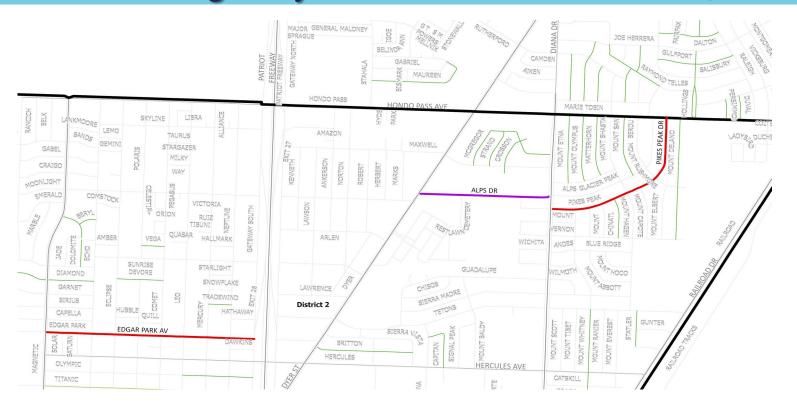
| Residential FY 2025 | | | | |
|---------------------|--------------|---------------|--|--|
| Street | From | То | | |
| LAWNDALE DR | Oak Cliff Dr | Mesa Hills Dr | | |







Resurfacing: Pay-Go \$7 M + 2022 Bond \$3.5 M



| Residential FY 2023 Bond | | | | | |
|--------------------------|---------------------|--------------------|--|--|--|
| Street | From | То | | | |
| ALPS DR | Diana Dr | | | | |
| | Residential FY 2024 | | | | |
| Street | From | То | | | |
| EDGAR PAK AVE | Magnetic Dr | Gateway South Blvd | | | |
| PIKES PEAK DR | Diana Dr | Hondo Pass Ave | | | |








Resurfacing: Pay-Go \$7 M + 2022 Bond \$3.5 M



| Residential FY 2024 | | | | | |
|---------------------|---------------|-------------------|--|--|--|
| Street | From | То | | | |
| LOUISIANA ST | Pierce Ave | McKelligon Canyon | | | |
| MCKELLIGON CANYON | Alabama St | E Dead End | | | |
| PIERCE AVE | Alabama St | Copia St | | | |
| Residential FY 2025 | | | | | |
| Street | From | То | | | |
| PARTELLO ST | Frankfort Ave | Porter Ave | | | |

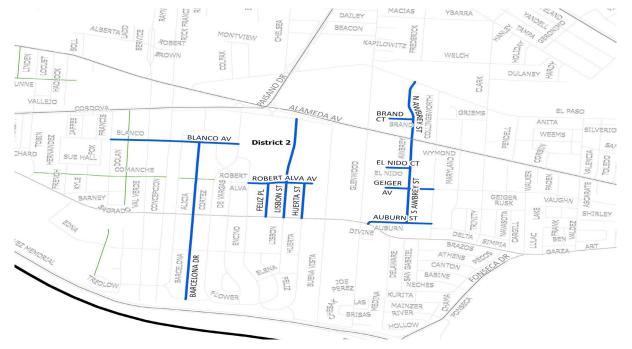








Resurfacing: Pay-Go \$7 M + 2022 Bond \$3.5 M



| Residential FY 2025 | | | | |
|---------------------|------------|------------------|--|--|
| Street | From | То | | |
| AWBREY ST | Auburn St | El Paso St | | |
| BARCELONA DR | Flower Dr | Blanco Ave | | |
| BLANCO DR | Francis St | Cortez Dr | | |
| BRAND CT | W Dead End | Awbrey St | | |
| EL NIDO CT | W Dead End | Awbrey St | | |
| FELIZ PL | Delta Dr | Robert Alva Ave | | |
| GEIGER AVE | W Dead End | Collingsworth St | | |
| HUERTA ST | Delta Dr | Robert Alva Ave | | |
| LISBON ST | Delta Dr | Alameda Ave | | |
| ROBERT ALVA AVE | Encino Dr | E Dead End | | |







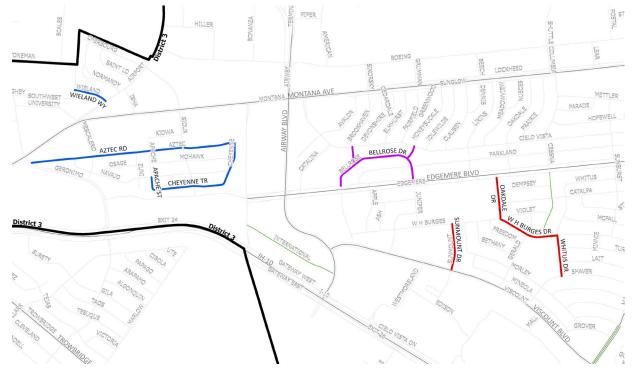


WHITUS DR

Shaver Dr

\$10.5M/year - Residential Streets


Resurfacing: Pay-Go \$7 M + 2022 Bond \$3.5 M



| | | | _ | | |
|----------------|----------------------------|----------------|---------------------|-------------|----------------|
| Re | esidential FY 2023 Bo | nd | | | |
| Street | From | То | | | |
| BELLROSE DR | Edgemere Blvd | Edgemere Blvd | | | |
| BROOKHAVEN DR | Bellrose Dr | Cielo Vista Dr | Residential FY 2025 | | |
| HONEYSUCKLE DR | Bellrose Dr | Cielo Vista Dr | Street From To | | |
| | Residential FY 2024 | | APACHE ST | Navajo Dr | Cheyenne Trail |
| Street | From | То | AZTEC RD | Geronimo Dr | Cheyenne Trail |
| OAK DALE DR | W H Burges Dr | Edgemere Blvd | CHEYENNE TRAIL | Apache St | Aztec Rd |
| SUNMOUNT DR | Viscount Blvd | W H Burges Dr | WIELAND WAY | Hughey Cir | Airport Dr |
| W H BURGES DR | Oak Dale Dr | Whitus Dr | | • | • |

W H Burges Dr

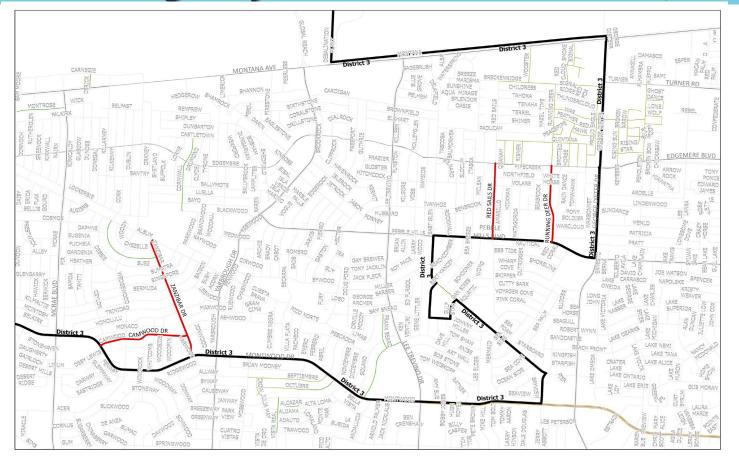









Resurfacing: Pay-Go \$7 M + 2022 Bond \$3.5 M



| Residential FY 2024 | | | | |
|---------------------|-------------------|---------------|--|--|
| Street | From | То | | |
| CAMWOOD DR | Montwood Dr | Zanzibar Dr | | |
| RED SAILS DR | Pebble Hills Blvd | Edgemere Blvd | | |
| RUNNING DEER DR | Pebble Hills Blvd | Edgemere Blvd | | |
| ZANZIBAR DR | Montwood Dr | Album Ave | | |



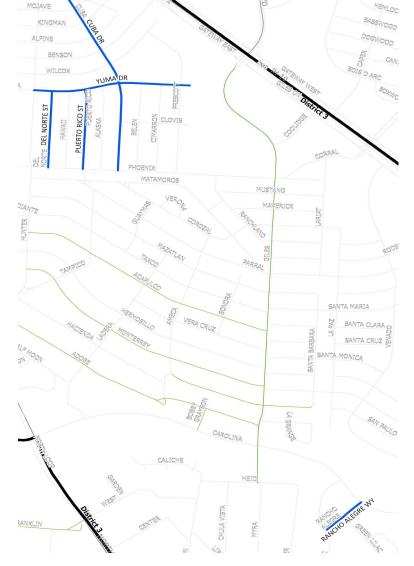







Resurfacing: Pay-Go \$7 M + 2022 Bond \$3.5 M

| Residential FY 2025 | | | | | |
|---------------------|-------------|-------------|--|--|--|
| Street | From | То | | | |
| CUBA DR | Phoenix Dr | Hunter Blvd | | | |
| DEL NORTE ST | Phoenix Dr | Yuma Dr | | | |
| PUERTO RICO ST | Phoenix Dr | Yuma Dr | | | |
| RANCHO ALEGRE WAY | Lilac Dr | Carolina Dr | | | |
| YUMA DR | Hunter Blvd | E Dead End | | | |









Resurfacing: Pay-Go \$7 M + 2022 Bond \$3.5 M




| Residential FY 2023 Bond | | | Residential FY 2025 | | |
|--------------------------|---------------------|--------------------|---------------------|-------------|-------------|
| Street | From | То | Street | From | То |
| STAHALA DR | Hondo Pass Ave | Major Sprague Ave | BLUE WING DR | Falcon Ave | Pompano Ave |
| | Residential FY 2024 | | | Manila Dr | Quail Ave |
| Street | From | То | PICKEREL DR | Porpoise Dr | Nike Ln |
| COHEN AVE | Gateway South Blvd | Kenworthy St | | • | |
| RUTHERFORD DR | Dyer St | Mount San Berdu Dr | QUAIL AVE | Dyer St | Railroad Dr |
| SANDERS AVE | Dyer St | McCombs St | SNARK LN | Zeus Dr | Pickerel Dr |
| | · | | | | |

Diana Dr

Major Sprague Ave

STAHALA DR

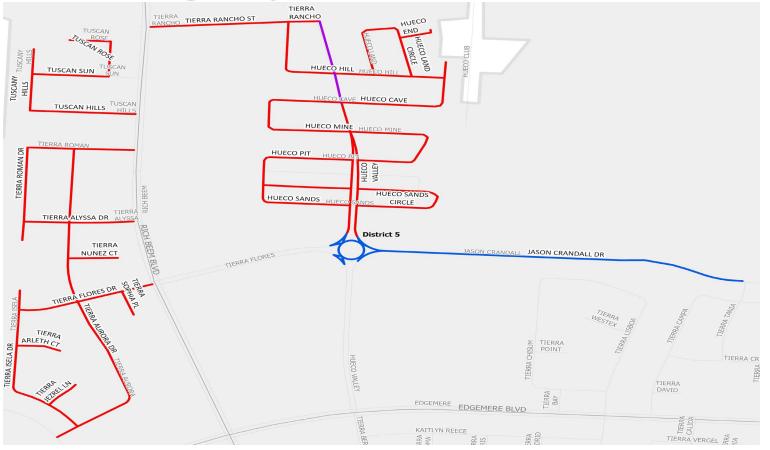









Resurfacing: Pay-Go \$7 M + 2022 Bond \$3.5 M



| Residential FY 2023 Bond | | | | | |
|-----------------------------------|------------|---------------|---------------------|-----------------|--------------|
| Street From To | | | Residential FY 2025 | | |
| HUECO VALLEY | Hueco Cave | Tierra Rancho | | | _ |
| Residential FY 2024 | | Street | From | То | |
| HIGH DENSITY MINERAL BOND OVERLAY | | | JASON CRANDALL DR | Hueco Valley Dr | Tierra Tania |
| 22 STREETS (list follows) | | | | | |







\$10.5M/year - Residential Streets Resurfacing: Pay-Go \$7 M + 2022 Bond \$3.5 M

| Residential FY 2024 | | | Residential FY 2024 | | |
|-----------------------------------|----------------|-----------------|-----------------------------------|---------------|--------------|
| HIGH DENSITY MINERAL BOND OVERLAY | | | HIGH DENSITY MINERAL BOND OVERLAY | | |
| HUECO CAVE | Hueco Mine Dr | N Dead End | TIERRA FLORES DR | Tierra Isela | Rich Beem |
| HUECO END | Hueco Land Ln | E Dead End | TIERRA ISELA DR | Tierra Aurora | N Dead End |
| HUECO HILL | Hueco Cave Dr | Terra Rancho St | TIERRA JEZREL LN | Tierra Isela | N Dead End |
| HUECO LAND LN | Hueco Hill Dr | Hueco Hill Dr | TIERRA NUNEZ CT | Tierra Aurora | E Dead End |
| HUECO MINE | Hueco Pit Dr | Hueco Cave Dr | TIERRA RANCHO ST | Rich Beem | Hueco Valley |
| HUECO PIT | Hueco Sands Dr | Hueco Mine Dr | TIERRA ROMAN DR | S Dead End | Rich Beem |
| HUECO SANDS | Hueco Pit Dr | Hueco Pit Dr | TIERRA SOPHIA PL | Tierra Flores | S Dead End |
| HUECO VALLEY | Jason Crandall | Hueco Cave Dr | TUSCAN HILLS | Tuscany Hills | Rich Beem |
| TIERRA ALYSSA DR | Tierra Roman | Rich Beem | TUSCAN ROSE | Tuscan Sun | W Dead End |
| TIERRA ARLETH CT | Tierra Isela | E Dead End | TUSCAN SUN | Tuscany Hills | Rich Beem |
| TIERRA AURORA DR | R C Poe | Tierra Flores | TUSCANY HILLS | Tuscan Hills | N Dead End |







Resurfacing: Pay-Go \$7 M + 2022 Bond \$3.5 M




Residential FY 2024

HIGH DENSITY MINERAL BOND OVERLAY

18 STREETS (list follows)







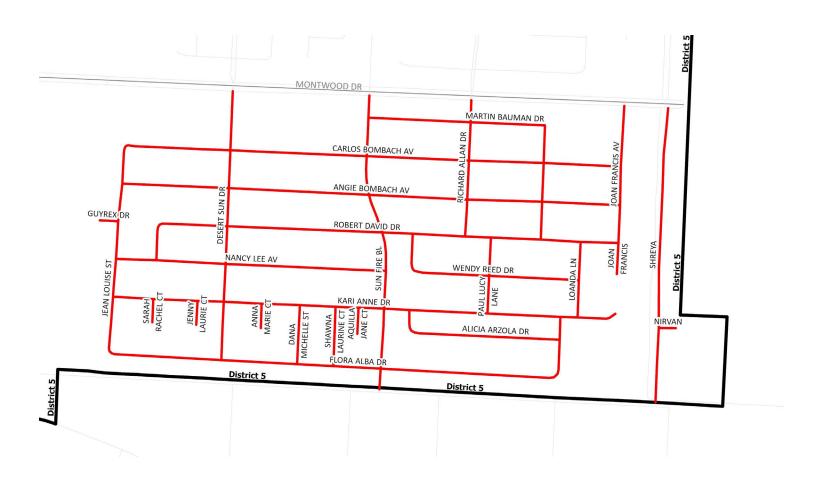


| | Residential FY 2024 | | | Residential FY 2024 | | |
|---------------|-----------------------------------|-------------------|---------------|-----------------------------------|-------------------|--|
| HIGH DENSIT | HIGH DENSITY MINERAL BOND OVERLAY | | | HIGH DENSITY MINERAL BOND OVERLAY | | |
| BAILEE POINT | Scarlet Point Dr | Pacific Point Dr | IVY POINT | Dead End | Rudy Valdez Dr. | |
| BELL POINT | Ralph Seitsinger | Derby Point Dr | PACIFIC POINT | Scarlet Point Dr | Tim Foster | |
| CRISTAL POINT | Scarlet Point Dr | Garden Point Dr | PATRIOT POINT | Emerald Point Dr | Tim Foster | |
| DEER POINT | Bell Point Dr | Scarlet Point Dr | PERLA POINT | Ralph Seitsinger | Cristal Point Way | |
| DERBY POINT | Ralph Seitsinger | Bell Point Dr | RUDY VALDEZ | Scarlet Point Dr | Tim Foster | |
| GARDEN POINT | Rudy Valdez Dr | Scarlet Point Dr | SCARLET POINT | Honey Point Dr | Bailee Point Dr | |
| HONEY POINT | Bell Point Dr | Dead End | SMOKEY POINT | Emerald Point Dr | Tim Foster | |
| LEAH POINT | Dead End | Cristal Point Way | SPANISH POINT | Emerald Point Dr | Tim Foster | |
| MUDDY POINT | Honey Point Dr | Deer point way | SUNSET POINT | Ralph Seitsinger | Emerald Point | |





Resurfacing: Pay-Go \$7 M + 2022 Bond \$3.5 M



Residential FY 2024

HIGH DENSITY MINERAL BOND OVERLAY

26 STREETS (list follows)







\$10.5M/year - Residential Streets Resurfacing: Pay-Go \$7 M + 2022 Bond \$3.5 M

| Residential FY 2024 | | | Resi | dential FY 2024 | 4 |
|---------------------|-----------------------------------|------------------|------------------|--------------------|-----------------|
| HIGH DENSIT | HIGH DENSITY MINERAL BOND OVERLAY | | | MINERAL BON | D OVERLAY |
| ALICIA ARZOLA DR | Kari Anne Dr | Flora Alba Dr | KARI ANNE DR | Jean Louise St | E Dead End |
| ANGIE BOMBACH | Jean Louise St | Joan Francis Dr | LOANDA LN | Kari Anne Dr | Robert David Dr |
| ANNA MARIE CT | S Dead End | Kari Anne Dr | MARTIN BAUMAN | Robert David Dr | Sun Fire Blvd |
| AQUILLA JANE CT | S Dead End | Kari Anne Dr | NANCY LEE AV | Jean Louise St | Sun Fire Blvd |
| CARLOS BOMBACH | Jean Louise St | Joan Francis Dr | NIRVAN | Shreya St | E Dead End |
| DANA MICHELLE ST | Flora Alba Dr | Kari Anne Dr | PAUL LUCY LANE | Kari Anne Dr | Robert David Dr |
| DESERT SUN DR | Flora Alba Dr | Montwood Dr | RICHARD ALLAN DR | Robert David Dr | Montwood Dr |
| EMERALD POINT | Dead End | Scarlet Point Dr | ROBERT DAVID DR | Nancy Lee | Joan Francis Dr |
| FLORA ALBA DR | Jean Louise St | Kari Anne Dr | SARAH RACHEL CT | S Dead End | Kari Anne Dr |
| GUYREX DR | W Dead End | Jean Louise St | SHAWNA LAURINE | Flora Alba Dr | Kari Anne Dr |
| JEAN LOUISE ST | Flora Alba Dr | Carlos Bombach | SHREYA | S Dead End | Montwood Dr |
| JENNY LAURIE CT | S Dead End | Kari Anne Dr | SUN FIRE BL | Windermere | Montwood Dr |
| JOAN FRANCIS | S Dead End | Montwood Dr | WENDY REED DR | Robert David | Loanda |







High Density Mineral Bond Overlay (HA5)
Proposing the application of HA5 within District 5

- D5 residential streets have a PCI average of 85.23 minimizing the candidates for street resurfacing
- HA5 is an asset preservation tool that will extend the life of our City's street pavements
- HA5 is an option in the City's pavement management toolbox to effectively preserve the City's pavements with PCI's greater than 70 before deteriorating to a lower PCI that ultimately requires resurfacing
- HA5 costs are a fraction of traditional resurfacing costs, treats 4 to 5 times more pavement area as compared to street resurfacing

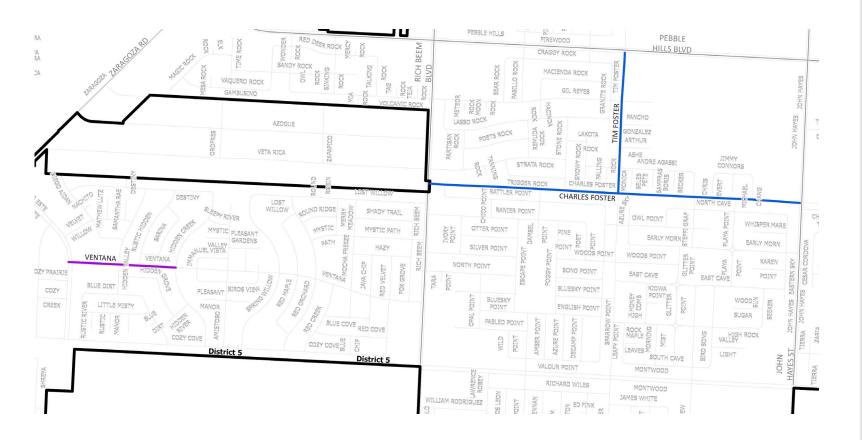


| RESIDENTIAL Street | | | |
|--------------------|-------------|--|--|
| DISTRICT | PCI Average | | |
| 1 | 71.10 | | |
| 2 | 61.27 | | |
| 3 | 60.27 | | |
| 4 | 69.33 | | |
| 5 | 85.23 | | |
| 6 | 68.89 | | |
| 7 | 56.40 | | |
| 8 | 62.28 | | |





Resurfacing: Pay-Go \$7 M + 2022 Bond \$3.5 M



| Res | sidential FY 2023 B | ond | | Residential FY 2025 | |
|---------|---------------------|--------------|--------------------|---------------------|-------------------|
| Street | From | То | Street | From | То |
| VENTANA | Tierra Este | Hidden Creek | CHARLES FOSTER AVE | Rich Beem Blvd | John Hayes St |
| | | | TIM FOSTER ST | Charles Foster Ave | Pebble Hills Blvd |



DISTRICT 5 FY 23 - FY 25

FY 23 Bond

FY24

FY25

2012 CIP Resurfacing Completed

Pay-Go Completed & Programmed

Collector Franchise Fee Completed & Programmed





Resurfacing: Pay-Go \$7 M + 2022 Bond \$3.5 M



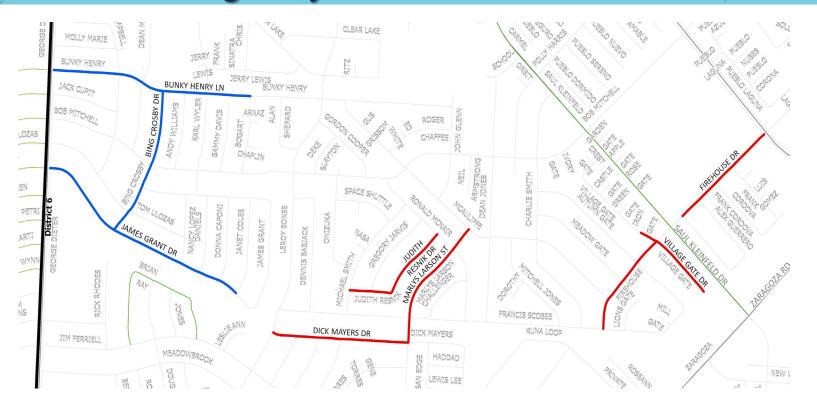
| Residential FY 2023 Bond | | | | | |
|--------------------------|---------------------|-------------------|--|--|--|
| Street | From | То | | | |
| PRATT AVE | Lee Blvd | Saul Kleinfeld Dr | | | |
| ı | Residential FY 2024 | | | | |
| Street | From | То | | | |
| CAYUGA DR | Harkis Rd | Harkis Rd | | | |
| CREE CT | Harkis Rd | Cayuga Dr | | | |
| HARKIS RD | Pratt Ave | Great Spirit Cir | | | |
| SAL BERROTERAN DR | Stone Castle Dr | Urbici Soler Dr | | | |
| STONE CASTLE DR | Saul Kleinfeld Dr | Vere Leasure Dr | | | |







Resurfacing: Pay-Go \$7 M + 2022 Bond \$3.5 M



| Street | From | То | | Res |
|------------------|------------------|------------------|----------------|----------|
| DICK MAYERS DR | Leroy Bonse | Marlys Larson St | Street | |
| FIREHOUSE DR | Francis Scobe Dr | Village Gate Dr | | |
| FIREHOUSE DR | Alex Gurerro Cir | Montwood Dr | BING CROSBY DR | ╙ |
| JUDITH RESNIK DR | Michael Smith Dr | Ronald McNair Dr | BUNKY HENRY LN | <u> </u> |
| MARLYS LARSON ST | Dick Mayers Dr | McAuliffe Dr | JAMES GRANT DR | <u> </u> |
| VILLAGE GATE DR | Iron Gate Way | E Dead End | | |

| | Residential FY 2025 | | | | | |
|----------------|---------------------|------------------|----------------|--|--|--|
| Street From To | | | | | | |
| 1 | BING CROSBY DR | James Grant Dr | Bunky Henry Ln | | | |
| | BUNKY HENRY LN | George Dieter Dr | Bogart Pl | | | |
| | JAMES GRANT DR | George Dieter Dr | Janet Coles | | | |



DISTRICT 6 FY 23 - FY 25

FY 23 Bond

FY24

FY25

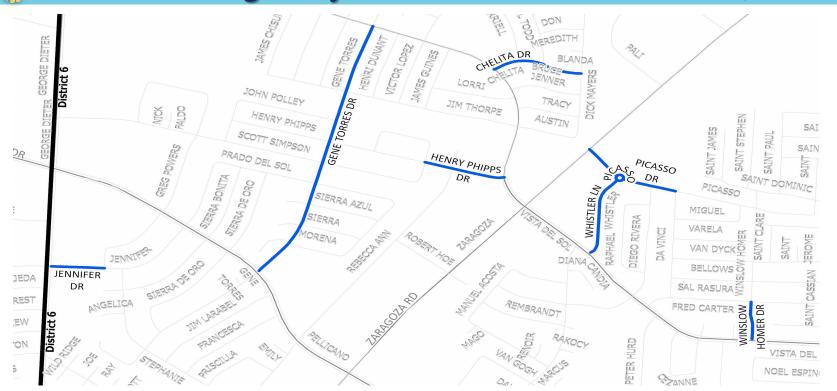
2012 CIP Resurfacing Completed

Pay-Go Completed & Programmed

Collector Franchise Fee Completed & Programmed



Resurfacing: Pay-Go \$7 M + 2022 Bond \$3.5 M



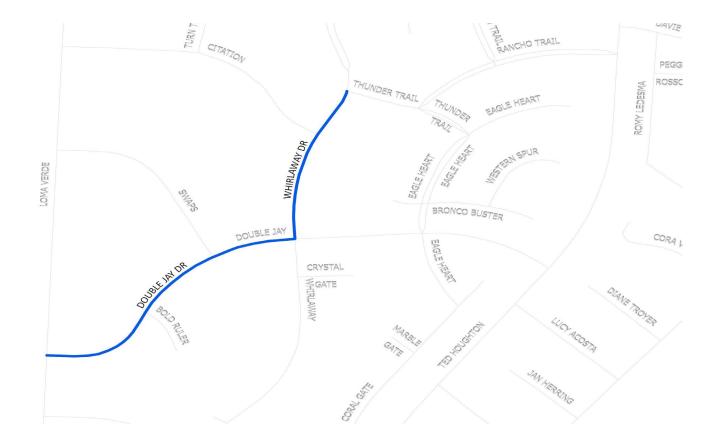
| Residential FY 2025 | | | | | |
|---------------------|------------------|----------------|--|--|--|
| Street | From | То | | | |
| CHELITA DR | Vista Del Sol | Dick Mayers Dr | | | |
| GENE TORRES DR | Pellicano | Vista Del Sol | | | |
| HENRY PHIPPS DR | Scott Simpson | Vista Del Sol | | | |
| JENNIFER DR | George Dieter Dr | Greg Powers | | | |
| PICASSO DR | Zaragoza | Da Vinci | | | |
| WHISTLER LN | Vista Del Sol | Picasso | | | |
| WINSLOW HOMER DR | Vista Del Sol | Fred Carter | | | |







Resurfacing: Pay-Go \$7 M + 2022 Bond \$3.5 M



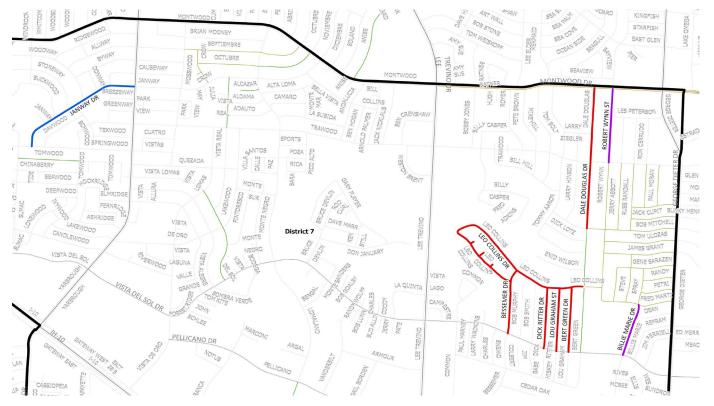
| Residential FY 2025 | | | | |
|---------------------------------------|---------------|-----------|--|--|
| Street From To | | | | |
| DOUBLE JAY DR | Loma Verde Dr | Whirlaway | | |
| WHIRLAWAY DR Double Jay Thunder Trail | | | | |







Resurfacing: Pay-Go \$7 M + 2022 Bond \$3.5 M



| Residential FY 2023 Bond | | | Re | sidential FY 20 | 24 |
|--------------------------|---------------|----------------|----------------|-----------------|--------------|
| Street | From | То | Street | From | То |
| BILLE MARIE DR | Vista Del Sol | Robert Wynn St | DICK RITTER DR | Vista Del Sol | Leo Collins |
| ROBERT WYNN ST | Trawood Dr | Montwood Dr | LEO COLLINS DR | Bessemer | Dale Douglas |
| Residential FY 2024 | | | LOU GRAHAM ST | Vista Del Sol | Leo Collins |
| Street | From | То | Re | sidential FY 20 | 25 |
| BERT GREEN DR | Vista Del Sol | Leo Collins | Street | From | То |
| BESSEMER DR | Vista Del Sol | Leo Collins | JANWAY DR | Springwood | Yarbrough |
| DALE DOUGLAS DR | Bob Mitchell | Montwood | | | |



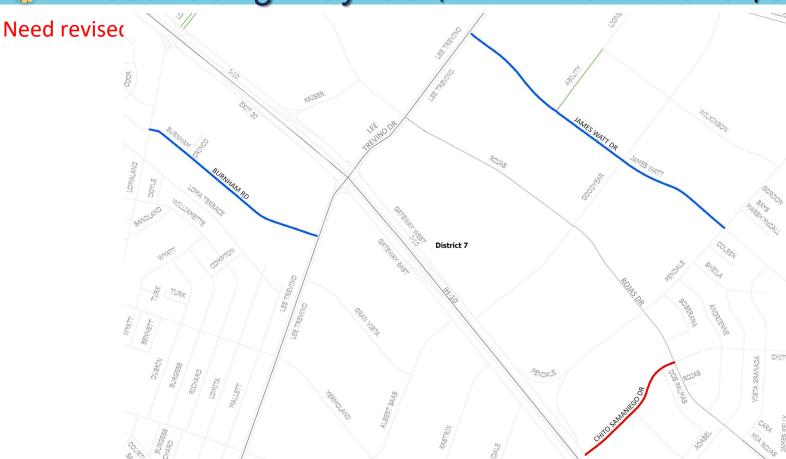








Resurfacing: Pay-Go \$7 M + 2022 Bond \$3.5 M



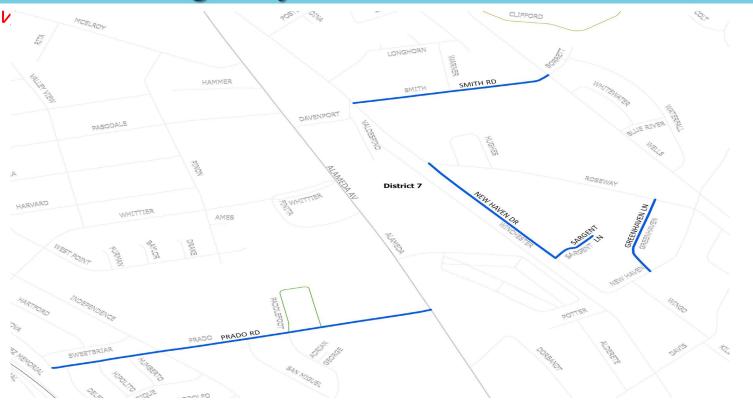
| Residential FY 2024 | | | Re | sidential FY 20 | 25 |
|---------------------|--------------|-------|---------------|-----------------|-------------|
| Street | From | То | Street | From | То |
| CHITO SAMANIEGO DR | Gateway West | Rojas | BURNHAM RD | Lomaland | Lee Trevino |
| | - | - | JAMES WATT DR | Lee Trevino | Pendale |







Resurfacing: Pay-Go \$7 M + 2022 Bond \$3.5 M



| Residential FY 2025 | | | | |
|---------------------|-----------|------------|--|--|
| Street | From | То | | |
| GREENHAVEN LN | New Haven | Roseway | | |
| NEW HAVEN DR | Roseway | Sargent | | |
| PRADO RD | Villanova | Alameda | | |
| SARGENT LN | New Haven | N Dead End | | |
| SMITH RD | New Haven | Wells | | |







Resurfacing: Pay-Go \$7 M + 2022 Bond \$3.5 M





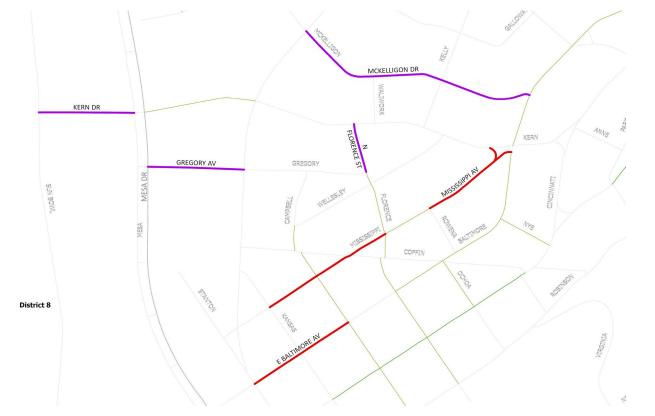
| Residential FY 2025 | | | | |
|---------------------|---------------|------------|--|--|
| Street | From | То | | |
| BORUNDA IN | Old County Rd | Teodoso | | |
| ZENAIDA LN | Marlicia | Socorro Rd | | |







Resurfacing: Pay-Go \$7 M + 2022 Bond \$3.5 M



| Resid | dential FY 2023 Bond | | Residential FY 2024 | | |
|---------------|----------------------|---------------|---------------------|------------|------------------------|
| Street | From | То | Street | From | То |
| FLORENCE ST | Gregory Ave | Kern Dr | BALTIMORE AVE | Stanton St | Campbell St |
| GREGORY AVE | Mesa St | Stanton St | MISSISSIPPI AVE | Kansas St | Florence St |
| KERN DR | Sun Bowl Dr | Mesa St | MISSISSIPPI AVE | Rowena Way | Kern Dr/ Baltimore Ave |
| MCKELLIGON DR | Stanton St | Baltimore Ave | | | |







Resurfacing: Pay-Go \$7 M + 2022 Bond \$3.5 M



| Residential FY 2024 | | Residential FY 2024 | | | |
|---------------------|--------------|---------------------|----------------|----------------|-------------|
| Street | From | То | Street | То | |
| ANGE ST | Missouri Ave | Rio Grande Ave | PALM ST | Missouri Ave | Montana Ave |
| BLANCAHRD AVE | Ange St | Kerby Ave | RIVER AVE | Los Angeles Dr | Florence St |
| FLORENCE ST | Paisano | San Antonio | RIVER AVE | Octavia | Noble |
| | | _ | UNIVERSITY AVE | Kansas St | Ange St |

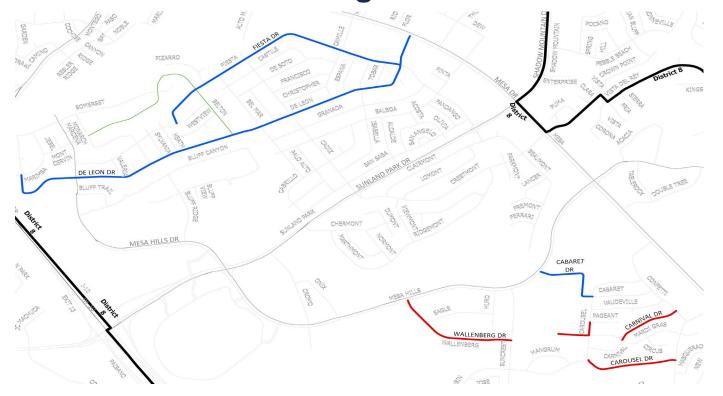







\$10.5M/year - Residential Streets Resurfacing: Pay-Go \$7 M + 2022 Bond \$3.5 M

FY23½ - FY25 Program: DISTRICT 8



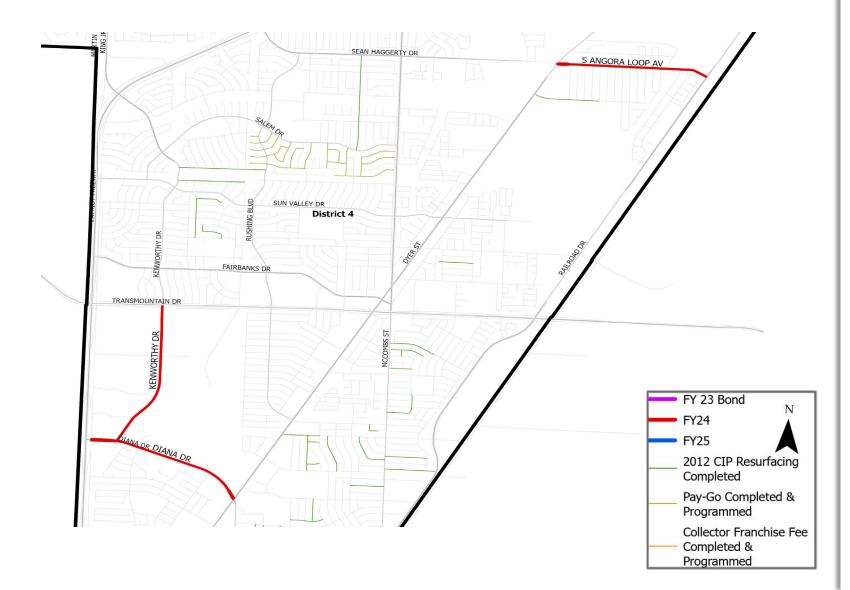
| Residential FY 2024 | | Residential FY 2025 | | | |
|---------------------|---------------|---------------------|------------|---------------|-------------|
| Street | From | То | Street | From | То |
| CARNIVAL DR | Mardi Gras Dr | Confetti Dr | CABARET DR | Mesa Hills Dr | Carousel Dr |
| CAROUSEL DR | Wallenberg | Pageant Dr | DE LEON DR | Marimba Dr | Mesa St |
| CAROUSEL DR | Rubin Dr | Festival Dr | FIESTA DR | Castile Ave | De Leon Dr |
| WALLENBERG DR | Mesa Hills Dr | Sun Crest Dr | | | |
| WALLENBERG DR | W Dead End | Carousel Dr | | | |









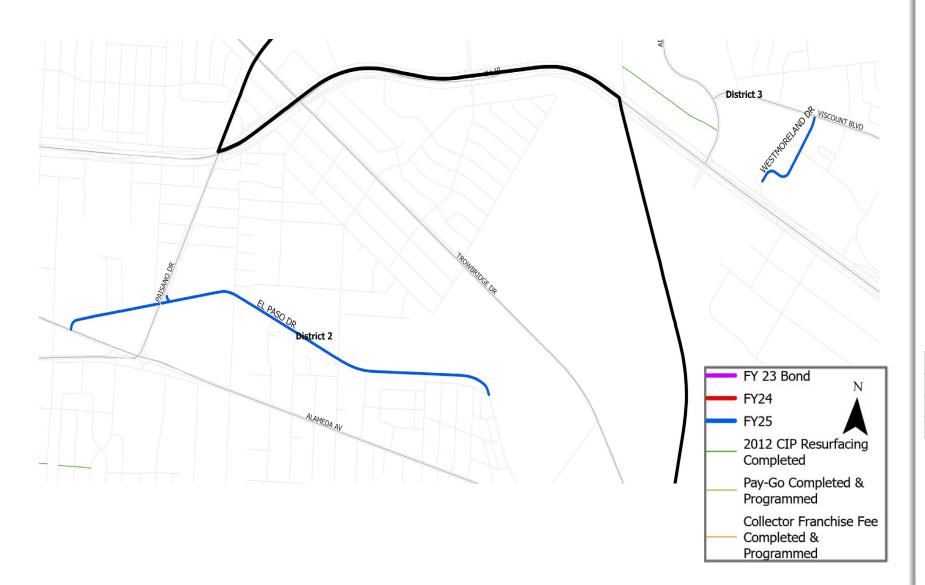




| FY 24 Collector Program | | | |
|-------------------------|----------------|------------------|----------------------|
| District | Street | From | То |
| 4 | ANGORA LOOP | Dyer | Railroad |
| 4 | KENWORTHY | Diana | Loop 375 Frontage |
| 4 | DIANA | Gateway North | Dyer |









| FY 25 Collector Program | | | |
|-------------------------|----------------------|---------------------|----------|
| District | Street | From | То |
| 2 | EL PASO DRIVE | Alameda | Silverio |
| 3 | WESTMORELAND | Gateway West | Viscount |





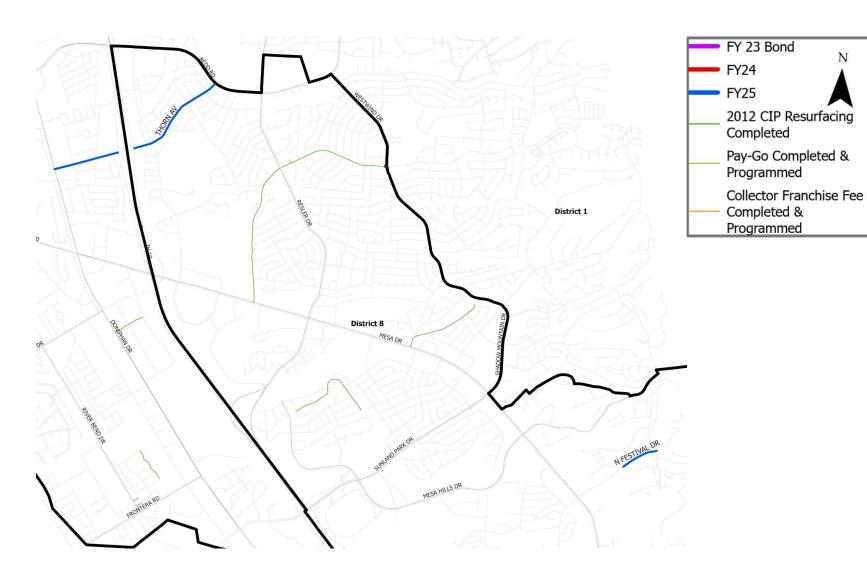




| FY 25 Collector Program | | | |
|-------------------------|--------------------|------------|-------|
| District | Street | From | То |
| 7 | BORDEAUX DR | North Loop | Betel |
| 7 | BURGUNDY | North Loop | Betel |









| FY 25 Collector Program | | | |
|-------------------------|-------------|----------------------------|--------------------|
| District | Street | From | То |
| 8 | FESTIVAL DR | Catus Pointe - (length) | Stanton |
| 1 | THORN | Doniphan | Desert Blvd |
| 8 | THORN | Desert Blvd | Redd |



El Paso, TX

Legislation Text

File #: 23-174, Version: 1

CITY OF EL PASO, TEXAS LEGISTAR AGENDA ITEM SUMMARY FORM

DISTRICT, DEPARTMENT, CONTACT INFORMATION:

Please choose District and Department from drop down menu. Please post exactly as example below. No Title's, No emails. Please use ARIAL 10 Font.

All Districts

Economic and International Development, Lindsey Adams, (915) 212-1622 Economic and International Development, Elizabeth Triggs, (915) 212-0094

AGENDA LANGUAGE:

This is the language that will be posted to the agenda. Please use ARIAL 11 Font.

Presentation, discussion and action on the 88th Regular Session of the Texas State Legislature.

CITY OF EL PASO, TEXAS AGENDA ITEM DEPARTMENT HEAD'S SUMMARY FORM

AGENDA DATE: January 30, 2023

CONTACT PERSON(S) NAME AND PHONE NUMBER: Lindsey Adams, 915-212-1622

Elizabeth Triggs, 915-212-0094

DISTRICT(S) AFFECTED: All Districts

STRATEGIC GOAL: Goal 6: Set the Standard for Sound Governance and Fiscal Management

SUBGOAL: N/A

SUBJECT:

Presentation, Discussion and Action on the 88th Regular Session of the Texas State Legislature.

BACKGROUND / DISCUSSION:

Prior to the convening of each biennial State legislative session, the City Council of the City of El Paso identifies policy priorities and legislative initiatives that it would like the Texas Legislature to address during its legislative session. These priorities and initiatives are adopted and compiled into the City's Legislative Agenda which is shared with the City's legislative delegation and additionally used to guide staffs' activity during the legislative session. The City's legislative agenda was finalized on November 7, 2022 and the 88th legislative session began on January 10, 2023. This will be the first update on the session to go over key items and bills that are of interest to the City.

PRIOR COUNCIL ACTION:

City Council adopts a Legislative Agenda for each biennial State legislative session and receives regular updates from City staff on legislative activity during the State's regular and special sessions. City Council received a legislative briefing to initiate this process on May 9, 2022, and received an update on August 16, 2022, where the legislative priorities were approved. On October 25, 2022 City Council approved a majority of the Support/Oppose Section, and on November 7, 2022 the Legislative Agenda was finalized.

AMOUNT AND SOURCE OF FUNDING:

N/A

HAVE ALL AFFECTED DEPARTMENTS BEEN NOTIFIED? __X_YES ___NO

PRIMARY DEPARTMENT: Economic and International Development

SECONDARY DEPARTMENT: City Attorney's Office

DEPARTMENT HEAD: Elizabeth Triggs

(If Department Head Summary Form is initiated by Purchasing, client department should sign also)

Revised 04/09/2021



88th State Legislative Session Update

January 30, 2023





Purpose

☐ Provide update on Legislative Activity for the 88th State Legislative Session



Quick Recap

- ☐ Session began on January 10, 2023
- ☐ As of 1/26/23: 1,881 House Bills and 744 Senate Bills have been filed. Of these, over 400 are city related.
- ☐ Texas House Speaker Dade Phelan was reelected Speaker of the House
- ☐ Senator Kelly Hancock was elected President Pro-tempore of the Senate

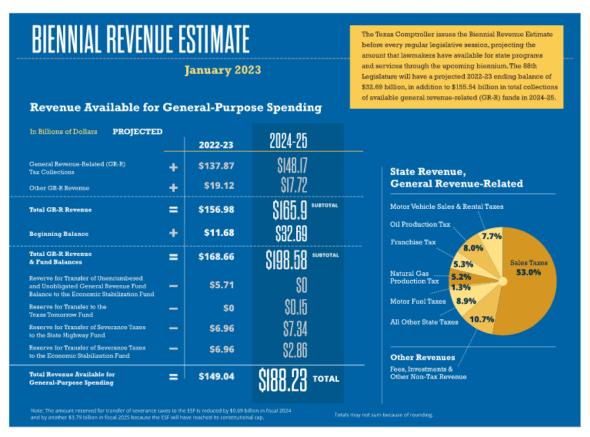






General Updates

- ☐ Texas Comptroller revenue projections include a \$33 billion budget surplus
- ☐ Senate Committee assignments
- ☐ House Committee assignments have not been made



Source: Biennial Revenue Estimate 2024-2025 <u>Biennial</u> Revenue Estimate 2024-2025 (texas.gov)





Update on Bill Filings- City Related

Community Censorship

- ☐ HB 170
- □ SB 175

Super Pre-emption

□ SB149

Elections

- ☐ HB1210- May Uniform Election Date
- ☐ SB359- Preferential Voting

Bidding

☐ HB 1132- Competitive Bidding

Budget

- ☐ HB1244 discount for early payment of taxes
- ☐ HB1489 CO's
- ☐ HB553- Universal basic income

Other

- □ SB432 Catalytic Converter Theft
- ☐ HB 157 & SB 174 Establishment of a public law school in El Paso County

Planning

- ☐ HB 1246 & SB369- Disannexation
- ☐ HB 1307 Disannexation by Petition
- ☐ HB 1279- ETJ's
- ☐ HB1381- Public Hearings
- ☐ HJR 81- Eminent Domain
- ☐ SB494- Land Development apps

Shot Clock ongoing discussion





City Initiatives Update

- ☐ Item 3: relating to the conveyance of city owned property as part of a Chapter 380 agreement SB 543 Senator Blanco & HB1492 Representative Ordaz
- ☐ Item 7: Relating to firearm purchases, mental health, school marshal program and straw purchases— Multiple bills have been filed by our delegation and other legislators
- ☐ Item 9: Relating to allowing voters to increase vehicle registration fees and provide equitable distribution of revenue

HB46-Representative Ortega





Committee Meetings

- ☐ Senate Committee on Finance
 - ☐ 3 weeks of hearings beginning January 30th





El Paso Days in Austin







Next Steps

- ☐ Updates once per month at Work Session
- ☐ Weekly Newsletter from IGR
- ☐ Focused Advocacy Updates
- ☐ El Paso Days in Austin









Deliver exceptional services to support a high quality of life and place for our community

Vision

Develop a vibrant regional economy, safe and beautiful neighborhoods and exceptional recreational, cultural and educational opportunities powered by a high performing government

☆ Values

Integrity, Respect, Excellence, Accountability, People



El Paso, TX

Legislation Text

File #: 23-146, Version: 1

CITY OF EL PASO, TEXAS LEGISTAR AGENDA ITEM SUMMARY FORM

DISTRICT, DEPARTMENT, CONTACT INFORMATION:

Please choose District and Department from drop down menu. Please post exactly as example below. No Title's, No emails. Please use ARIAL 10 Font.

District 3

Economic and International Development, Elizabeth K. Triggs, (915) 212-1617 Airport, Sam Rodriguez, (915) 212-7301

AGENDA LANGUAGE:

This is the language that will be posted to the agenda. Please use ARIAL 11 Font.

Update on strategic plan efforts in economic development, specifically in implementing ways to expand El Paso's tax base, increase wages, provide quality job growth, and create high-paying career pathways through the development of a regional advanced manufacturing industry cluster, including an update on the development of the El Paso Makes: Innovation Factory for an Advanced Manufacturing District located at the El Paso International Airport.

CITY OF EL PASO, TEXAS AGENDA ITEM DEPARTMENT HEAD'S SUMMARY FORM

AGENDA DATE: January 30, 2023

PUBLIC HEARING DATE: N/A

CONTACT PERSON(S) NAME AND PH. NUMBER: Elizabeth Triggs, (915) 212-0094

Sam Rodriguez, (915) 212-7301

DISTRICT(S) AFFECTED:All Districts

STRATEGIC GOAL: Goal 1: Create an environment conducive to strong sustainable economic development

SUBGOAL: Goal 1.1 Stabilize and expand El Paso's tax base

SUBJECT:

APPROVE a resolution / ordinance / lease to do what? OR AUTHORIZE the City Manager to do what? Be descriptive of what we want Council to approve. Include \$ amount if applicable.

Update on strategic plan efforts in economic development, specifically in implementing ways to expand El Paso's tax base, increase wages, provide quality job growth, and create high-paying career pathways through the development of a regional advanced manufacturing industry cluster, including an update on the development of the El Paso Makes: Innovation Factory for an Advanced Manufacturing District located at the El Paso International Airport.

BACKGROUND / DISCUSSION:

Discussion of the what, why, where, when, and how to enable Council to have reasonably complete description of the contemplated action. This should include attachment of bid tabulation, or ordinance or resolution if appropriate. What are the benefits to the City of this action? What are the citizen concerns?

Expanding El Paso's tax base is a key strategy identified by the City of El Paso's strategic plan as an area of focus to support traction toward the development of a vibrant regional economy and a high quality of life and place for the City's residents. Through integrated planning efforts, advanced manufacturing has been identified as a target industry cluster supporting a number of emerging markets aerospace, defense, renewable and alternative energy.

Advanced manufacturing builds on a number of local competitive strengths, including: 1) an existing resilient manufacturing base with specialization in primary metals manufacturing; 2) a diverse, highly skilled, industry-ready talent pool; 3) world-class manufacturing education programs supplied by UTEP and other institutions of higher education; 4) a Tier 1 university leading applied research in advanced manufacturing; 5) a proximity to strategic military assets critical to national defense, including Fort Bliss and White Sands Missile Range; and 5) proximity to significant private investment in commercial space both in southern New Mexico and west Texas.

Through a focused and integrated approach, the West Texas Aerospace and Defense coalition, led by UTEP's Aerospace Center, was one of 21 coalitions, out of a pool of more than 500 candidates, selected by the Economic Development Administration for participation in the American Rescue Plan-funded Build Back Better Regional Challenge. Through that program, the City and UTEP were awarded \$40 million to develop the El Paso Makes: Advanced Manufacturing District at the El Paso International Airport and provide a system of supportive infrastructure, services and resources to: 1) accelerate the entrance of the region's small and medium manufacturers into aerospace and defense markets; 2) incubate startups and recruit new businesses focused on these markets and advanced manufacturing; 3) train the local workforce in advanced skills and technologies that lead to quality jobs; and 4) make El Paso and the region a destination for investment in aerospace and defense and advanced manufacturing.

The purpose of this presentation is to provide an overview of efforts and initiatives to grow the advanced manufacturing industry cluster to foster economic prosperity and create high-paying career pathways for El

Paso's residents, including an update on the development and construction of the El Paso Makes: Advanced Manufacturing District and El Paso Makes: Innovation Factory at the El Paso International Airport.

PRIOR COUNCIL ACTION:

Has the Council previously considered this item or a closely related one?

- October 2021 City Council approved the City's participation in the West Texas Aerospace and Defense Coalition's application to the federal Build Back Better Regional Challenge
- **December 2021** City Council, through the strategic planning process, reaffirmed the City's commitment to growing the regional advanced manufacturing cluster by adopting a strategic objective to "grow existing and attract new target industries, including advanced manufacturing and international development; creating an innovation-driven culture of technology that fosters economic prosperity and creates high-paying career pathways";
- **February 2022** City Council provides \$1.5 million match to secure the \$1.5 million Build to Scale: Venture Challenge grant, in partnership with UTEP, to assist local manufacturers in scaling operations;
- **February 2022** City Council approved a performance-based economic incentive to Schneider Electric, securing \$17 million investment for the company's expansion in El Paso, including 370 new jobs and the retention 1,130 existing jobs, making El Paso the company's largest manufacturing footprint in the nation;
- May 2022 The City enters into an MOU with General Motors, El Paso Electric and the Chamber to accelerate El Paso's energy transition through several initiatives, including a microgrid pilot project at the airport and carbon footprinting of local manufacturers;
- **August 2022** City Council allocated \$3 million in local American Rescue Plan funding to assist small manufacturing businesses negatively impacted by the pandemic;
- **September 2022** Of more than 500 applicants nationwide, the West Texas Aerospace and Defense Coalition was one of 21 coalitions selected for award under the Build Back Better Regional Challenge, resulting in a \$40 million grant to the City (\$25 million) and UTEP (\$15 million).

AMOUNT AND SOURCE OF FUNDING:

How will this item be funded? Has the item been budgeted? If so, identify funding source by account numbers and description of account. Does it require a budget transfer?

N/A

| HAVE ALL AFFECTED DEF | PARTMENTS BEEN NOTIFIED? X YES NO | |
|--|--------------------------------------|--|
| PRIMARY DEPARTMENT: | Economic & International Development | |
| SECONDARY DEPARTMEN | IT: El Paso International Airport | |
| | | |
| | | |
| | | |
| ************************************** | | |
| | | |

DEPARTMENT HEAD:

(If Department Head Summary Form is initiated by Purchasing, client department should sign also)



Item 9

An Update on the Growth of a Regional Advanced Manufacturing Industry Cluster

To Expand the Tax Base, Increase Wages, Provide High Quality Job Growth + **Create High-Paying Career Pathways**







Goal 1 Strategy: Expand El Paso's Tax Base

Strategic Objectives (30 by 30)

- Grow existing and attract new target industries, including advanced manufacturing and international development; creating an innovation-driven culture of technology that fosters economic prosperity and creates high-paying career pathways.
- Continue the development of integrated planning efforts with Communities of Excellence partners, including the University of Texas at El Paso





Strategy Execution: Results

- Partnered with NDCC, UTEP, and the Chamber to secure a \$1.5 million
 Economic Development Administration Build to Scale: Venture Challenge grant to assist local manufacturers in scaling operations
- Of 529 applicants nationwide, the West Texas Aerospace & Defense Coalition
 was one of 21 regional coalitions awarded a grant through the Economic
 Development Administration's Build Back Better Regional Challenge to grow
 or scale a regional industry cluster
- Announced the expansion of Schneider Electric, making El Paso its largest manufacturing footprint in the U.S. and securing a more than \$17 million investment, 370 new jobs, and the retention of 1,130 existing jobs
- Established partnership including the City, General Motors, El Paso Electric, and the Chamber to advance electrification + climate initiatives







Strategic Initiatives: Growing the Economy through Advanced Manufacturing

- Build Back Better Regional Challenge: In partnership with UTEP and other Coalition members, make our region a destination for investment in aerospace and defense manufacturing
- Small Business Assistance + Growth: Administer and manage American Rescue Plan Act funding for small business response + recovery, including assistance to local small manufacturers
- Attraction + Expansion: Deploy strategies to grow the economy through attraction + expansion of large advanced manufacturing employers
 - Leverage Real Estate Assets: Improve the shovel-readiness of City-owned properties at the Airport and in Northeast El Paso
 - Binational Collaboration: Take advantage of trends in nearshoring by improving cross-border infrastructure + promoting Mexico as a regional sourcing alternative.





Background: The Build Back Better Regional Challenge

- Of more than 500 applicants, the West Texas Aerospace + Defense Coalition, led by UTEP, was one of 21 applicants selected through Economic Development Administration's nationally competitive Build Back Better Regional Challenge funded by the American Rescue Plan.
- The total \$40M award was allocated to the City (\$25M) and UTEP (\$15M) to construct Phase I of the El Paso: Makes Advanced Manufacturing District + develop complementary programming through the Innovation Network for Manufacturers.
- The City is the lead on developing a 250-acre El Paso Makes: Advanced Manufacturing District at the El Paso International Airport, which includes the El Paso Makes: Innovation Factory.







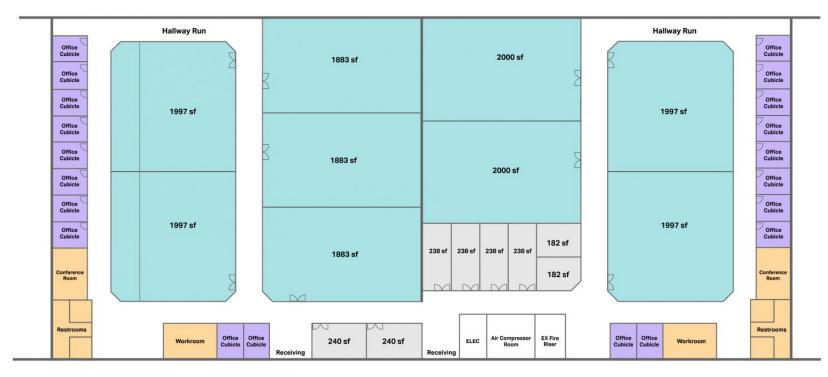
El Paso Makes: Innovation Factory

- Located in the Airport's Cargo Facility, the 30k square foot El Paso Makes: Innovation Factory provides the opportunity for relatively early stage manufacturing technology businesses to:
 - Collocate with other manufacturers and research and design teams;
 - Access the infrastructure necessary to successfully compete for aerospace and defense contracts; and
 - Obtain the needed incubation + acceleration services needed to move into commercialization of their product
- The **Council allocated \$3 million** in local American Rescue Plan funding provides a mechanism to offset costs associated with future tenants' (re)location to the Innovation Factory.



El Paso Makes: Innovation Factory

501 George Perry Blvd., El Paso, Texas 79925



The Innovation Factory includes 30k square feet of usable space, including:

- 9 Makers Spaces
- 8 Storage Spaces
- 20 Offices
- 2 Conference Rooms
- 2 Break Rooms
- Opportunity for a future 50k square foot expansion







Overview: Incentive + Lease Policy

- Selected applicants will execute a lease with the El Paso International Airport for a maximum term of three years. The use of the space is tied to the approved application.
- Selected applicants will receive from the City up to a 100% subsidy of the rent and associated expenses for the lease of space at the Innovation Factory. The funding will come from American Rescue Plan Act funds for years 2023-2026.
- Per American Rescue Plan Act requirements, these funds must be allocated by year end 2024 and expended by year end 2026. Recipients will be required to demonstrate they have been negatively impacted or disproportionately impacted by the pandemic.
- Applicants may request funds for tenant improvements at the Innovation Factory in an amount approved by the panel.



Innovation Factory: Applicant Eligibility

To be eligible the applicant must be a relatively immature manufacturing technology business that is focused on at least one of the following areas:

- Focuses on developing a product or technologies using advanced manufacturing technologies;
- Focuses on maturing advanced manufacturing technologies or advanced materials;
- Focuses on deploying advanced manufacturing technologies as a service;
- Manufactures products that will accelerate the adoption of alternative or renewable sources of energy; or
- Manufactures products for aerospace or national defense markets.





Innovation Factory: Incubation + Acceleration Services

The program will be composed of two tracks the applicant may progress through; Incubation and Acceleration. Depending on the needs of each tenant company, UTEP will provide content and support on the following:

- Technology Innovation
- Infrastructure & Facilities
- Talent Acquisition & Development
- Business Fundamentals
- Business Growth Services
- Evaluation Process





Executing the Strategic Plan: Leveraging Local Competitive Strengths

- Resilient Manufacturing Industry Specializing in Primary Metal Manufacturing
- Diverse, Highly Skilled, Industry-Ready Talent Pool
- World-Class Manufacturing Education Programs
- Leading Manufacturing Applied Research Applications through Tier 1 University
- Fifth Largest Manufacturing Hub in the World
- Leveraging City + UTEP Partnership through Communities of Excellence
- Close Proximity to Fort Bliss, White Sands Missile Range
- Private Investment in Aerospace (Blue Origin + Spaceport America)









Mission

Deliver exceptional services to support a high quality of life and place for our community

Vision

Develop a vibrant regional economy, safe and beautiful neighborhoods and exceptional recreational, cultural and educational opportunities powered by a high performing government

☆ Values

Integrity, Respect, Excellence, Accountability, People

El Paso, TX

Legislation Text

File #: 23-157, Version: 1

CITY OF EL PASO, TEXAS LEGISTAR AGENDA ITEM SUMMARY FORM

DISTRICT, DEPARTMENT, CONTACT INFORMATION:

Please choose District and Department from drop down menu. Please post exactly as example below. No Title's. No emails. Please use ARIAL 10 Font.

All Districts

Airport, Sam Rodriguez, (915) 212-7301

AGENDA LANGUAGE:

This is the language that will be posted to the agenda. Please use ARIAL 11 Font.

Discussion and action on a Resolution that the Director of Aviation for the City of El Paso International Airport is authorized to sign a letter of support directed to the Secretary of the Department of Transportation providing that the City of El Paso strongly supports the Department of Transportation approval of the Joint Application for Approval of and Antitrust Immunity for Commercial Alliance Agreement proposal submitted by Allegiant Air and Viva Aerobus regarding transborder air service between the United States and Mexico for the region of El Paso.

CITY OF EL PASO, TEXAS AGENDA ITEM DEPARTMENT HEAD'S SUMMARY FORM

AGENDA DATE:

January 30, 2023

PUBLIC HEARING DATE:

CONTACT PERSON(S) NAME AND PHONE NUMBER: Sam Rodriguez, Aviation Director, (915) 212-1845

DISTRICT(S) AFFECTED: ALL

STRATEGIC GOAL: Create an Environment Conducive to Strong, Sustainable, Economic Development

SUBGOAL: Grow the core business of air transportation.

SUBJECT:

A resolution that the Director of Aviation is authorized to sign a letter of support to the Department of Transportation, between Allegiant Air and Viva Aerobus.

BACKGROUND / DISCUSSION:

Allegiant Air and Viva Aerobus are proposing an alliance to bring competition to the US/Mexico market. The goal is to increase competition and lower costs for passengers on international routes originating in the ELP market. The Department of Aviation support of this is in line with the Strategic Plan to grow the core business of air transportation by encouraging competition.

PRIOR COUNCIL ACTION:

N/A.

AMOUNT AND SOURCE OF FUNDING:

N/A

HAVE ALL AFFECTED DEPARTMENTS BEEN NOTIFIED? X YES NO

PRIMARY DEPARTMENT: SECONDARY DEPARTMENT: **Aviation**

None

DEPARTMENT HEAD:

(If Department Head Summary Form is initiated by Purchasing, client

1/24/23

department should sign also)

RESOLUTION

NOW THEREFORE BE IT RESOLVED BY THE CITY COUNCIL OF THE CITY OF EL PASO:

THAT the Director of Aviation for the City of El Paso International Airport is authorized to sign a letter of support directed to the Secretary of the Department of Transportation providing that the City of El Paso strongly supports the Department of Transportation approval of the Joint Application for Approval of and Antitrust Immunity for Commercial Alliance Agreement proposal submitted by Allegiant Air and Viva Aerobus regarding transborder air service between the United States and Mexico for the region of El Paso.

| APPROVED this | _ day of | , 2023. |
|------------------------------|----------|-------------------------|
| | | CITY OF EL PASO: |
| | | Oscar Leeser Mayor |
| ATTEST: | | .v.u.y o. |
| Laura D. Prine | | |
| City Clerk | | |
| APPROVED AS TO FORM | M: | APPROVED AS TO CONTENT: |
| Josette Flores | | Samuel Rodriguez, P.E. |
| Senior Assistant City Attorn | ey | Aviation Director |



Department of Aviation

MAYOR

Oscar Leeser

CITY COUNCIL

District 1Brian Kennedy

District 2 Alexsandra Annello

District 3Cassandra Hernandez

District 4Joe Molinar

District 5 Isabel Salcido

District 6Art Fierro

District 7 Henry Rivera

District 8
Chris Canales

CITY MANAGER Tommy Gonzalez January 25, 2023

The Honorable Pete Buttigieg Secretary Department of Transportation 1200 New Jersey Ave., SE Washington D.C., 20590-0001

RE: DOT-OST-2021-0152

Dear Secretary Buttigieg,

I write in support of the "Joint Application for Approval of and Antitrust Immunity for Commercial Alliance Agreement" submitted by Allegiant Air and Viva Aerobus.

Allegiant Air and Viva Aerobus are proposing an alliance to bring competition to the US/Mexico market. El Paso has the largest Hispanic community without international service from El Paso International Airport (EPIA). This lack of service causes thousands of local residents to cross the border and fly out of Ciudad Juarez and larger hub airports resulting in longer travel times and increased costs. The proposed alliance will pave the way for opportunities for both carriers for international routes from El Paso.

Based on the recently completed leakage study, EPIA has identified over 500 passengers the cross the border each day to use the airport in Ciudad Juarez. The primary destination markets for El Paso based passengers are Cancun, Mexico City and Guadalajara. EPIA has been meeting with airlines to develop new routes from El Paso to said markets in order to improve service for El Paso based passengers and to stimulate the markets between the pair cities. This agreement will allow more people access to international flights between the US and Mexico, giving a greater opportunity to El Paso to receive new international service routes.

We appreciate your consideration and support of this proposal that would potentially bring international service to the West Texas, Southern New Mexico region.

Thank you,

Sam Rodriguez, PE Aviation Director

Luc Rely



Sam Rodriguez, PE, CM, cfm, cnu-a Aviation Director

El Paso International Airport | 6701 Convair Road | El Paso, TX 79925 O: (915) 212-0330 | FlyElPaso.com






Letter of Support for Viva & Allegiant Alliance

January







Vision Block – Vibrant Regional Economy Goals 1&3

- Goal 1. Cultivate an Environment Conducive to Strong, Economic Development
 - 1.1 Stabilize and expand El Paso's tax base
 - Airport Development
 - 1.4 Grow the core business of air transportation
 - Expand Airport Development

TOP (10) GOAL DESTINATIONS

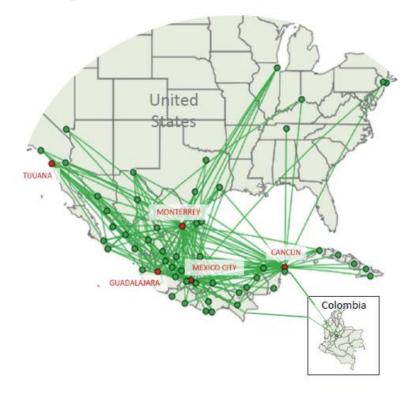




Viva & Allegiant Route Map









Passengers

14.5m

Team Members

Fleet Size

0 10



Passengers

9.9_m

Team Members

3,200

Fleet Size

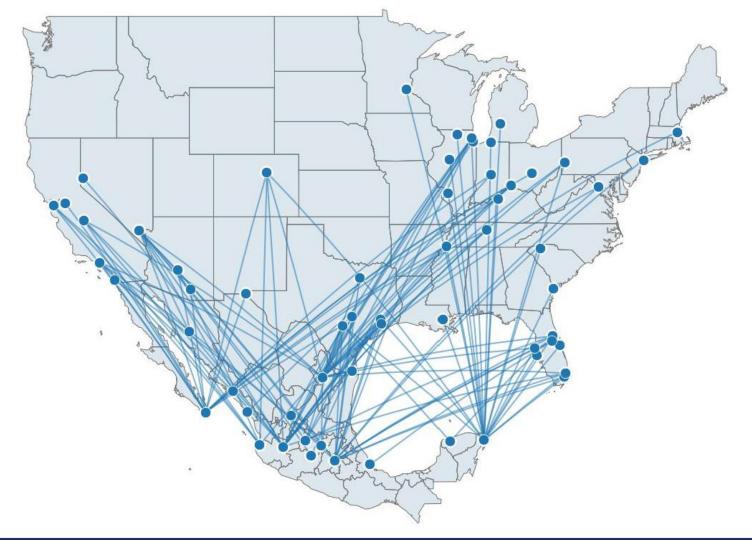
56



Source: Allegiant

Prospective 5-year plan for the alliance







Source: Allegiant



What this means for ELP

 This agreement will allow more people access to international flights between the US and Mexico, giving a greater opportunity to El Paso to receive these routes.

 Aligned with the City's Strategic Plan to grow the core business of air transportation





Today's Request for Action:

Approve the resolution that the Director of Aviation is authorized to sign a letter of support to the Department of Transportation, between Allegiant Air and Viva Aerobus.





Sam Rodriguez

Director of Aviation

RodriguezS3@elpasotexas.gov (915) 240-3250

Legislation Text

File #: 23-156, Version: 1

CITY OF EL PASO, TEXAS LEGISTAR AGENDA ITEM SUMMARY FORM

DISTRICT, DEPARTMENT, CONTACT INFORMATION:

Please choose District and Department from drop down menu. Please post exactly as example below. No Title's, No emails. Please use ARIAL 10 Font. City Attorney's Office, Rolando Morales, (915) 212-0033

AGENDA LANGUAGE:

This is the language that will be posted to the agenda. Please use ARIAL 11 Font.

Rojo, Rocio Guadalupe v. City of El Paso. Matter No. 20-1036-3347.001 (551.071)

Legislation Text

File #: 23-160, Version: 1

CITY OF EL PASO, TEXAS LEGISTAR AGENDA ITEM SUMMARY FORM

DISTRICT, DEPARTMENT, CONTACT INFORMATION:

Please choose District and Department from drop down menu. Please post exactly as example below. No Title's, No emails. Please use ARIAL 10 Font. City Attorney's Office, Carlos GomezBaca, (915) 212-0033

AGENDA LANGUAGE:

This is the language that will be posted to the agenda. Please use ARIAL 11 Font. Holguin, Annaelisa v. City of El Paso. Matter No. 18-1007-2255 (551.071)

Legislation Text

File #: 23-164, Version: 1

CITY OF EL PASO, TEXAS LEGISTAR AGENDA ITEM SUMMARY FORM

DISTRICT, DEPARTMENT, CONTACT INFORMATION:

Please choose District and Department from drop down menu. Please post exactly as example below. No Title's, No emails. Please use ARIAL 10 Font.

Economic and International Development, Elizabeth Triggs, (915) 212-0095

AGENDA LANGUAGE:

This is the language that will be posted to the agenda. Please use ARIAL 11 Font.

Economic Incentives for a Distribution Company located in the City of El Paso (23-1007-3025) (551.087)

Legislation Text

File #: 23-166, Version: 1

CITY OF EL PASO, TEXAS LEGISTAR AGENDA ITEM SUMMARY FORM

DISTRICT, DEPARTMENT, CONTACT INFORMATION:

Please choose District and Department from drop down menu. Please post exactly as example below. No Title's, No emails. Please use ARIAL 10 Font.

Economic and International Development, Elizabeth Triggs, (915) 212-0095

AGENDA LANGUAGE:

This is the language that will be posted to the agenda. Please use ARIAL 11 Font.

Economic Incentives for Company Expansion and Headquarters to be located in the City of El Paso (23-1007-3023) (551.087)

Legislation Text

File #: 23-167, Version: 1

CITY OF EL PASO, TEXAS LEGISTAR AGENDA ITEM SUMMARY FORM

DISTRICT, DEPARTMENT, CONTACT INFORMATION:

Please choose District and Department from drop down menu. Please post exactly as example below. No Title's, No emails. Please use ARIAL 10 Font.

Economic and International Development, Elizabeth Triggs, (915) 212-0095

AGENDA LANGUAGE:

This is the language that will be posted to the agenda. Please use ARIAL 11 Font.

Economic Incentives for the expansion of a Manufacturing Company located in the City of El Paso (23-1007-3024) (551.087)

Legislation Text

File #: 23-168, Version: 1

CITY OF EL PASO, TEXAS LEGISTAR AGENDA ITEM SUMMARY FORM

DISTRICT, DEPARTMENT, CONTACT INFORMATION:

Please choose District and Department from drop down menu. Please post exactly as example below. No Title's, No emails. Please use ARIAL 10 Font.

Economic and International Development, Elizabeth Triggs, (915) 212-0095

AGENDA LANGUAGE:

This is the language that will be posted to the agenda. Please use ARIAL 11 Font.

Economic Incentives for an Infill Development located in Downtown El Paso. Matter No. 21-1007-2802 (551.087)