

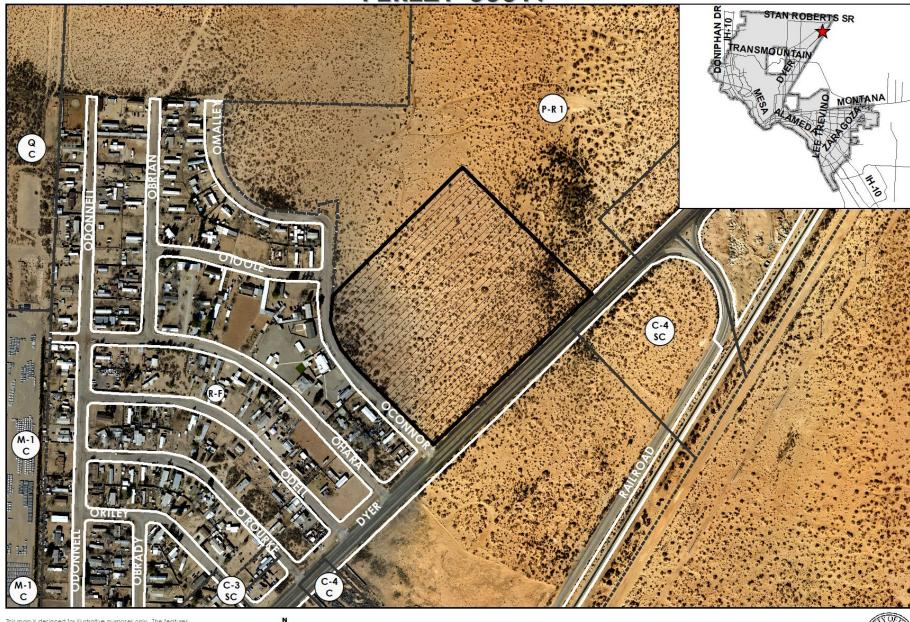
### Dyer St. & O'Connor Dr. Rezoning

PZRZ21-00019





#### PZRZ21-00019

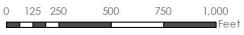




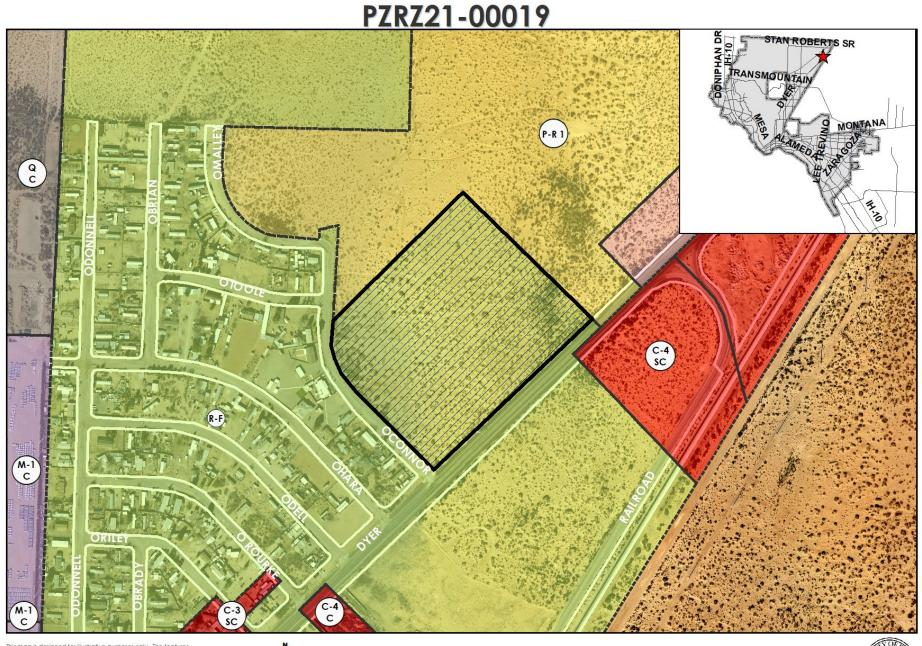
# Aerial













# Existing Zoning

This map is designed for illustrative purposes only. The features depicted here are approximate and more site-specific studies may be required to draw accurate conclusions. Enlargements of this map to scales greater than its original can induce errors and may lead to misinterpretations of the data. The Planning & Inspections Department Planning Division makes no claim to its accuracy or completeness.





125 250 500 1,000 750

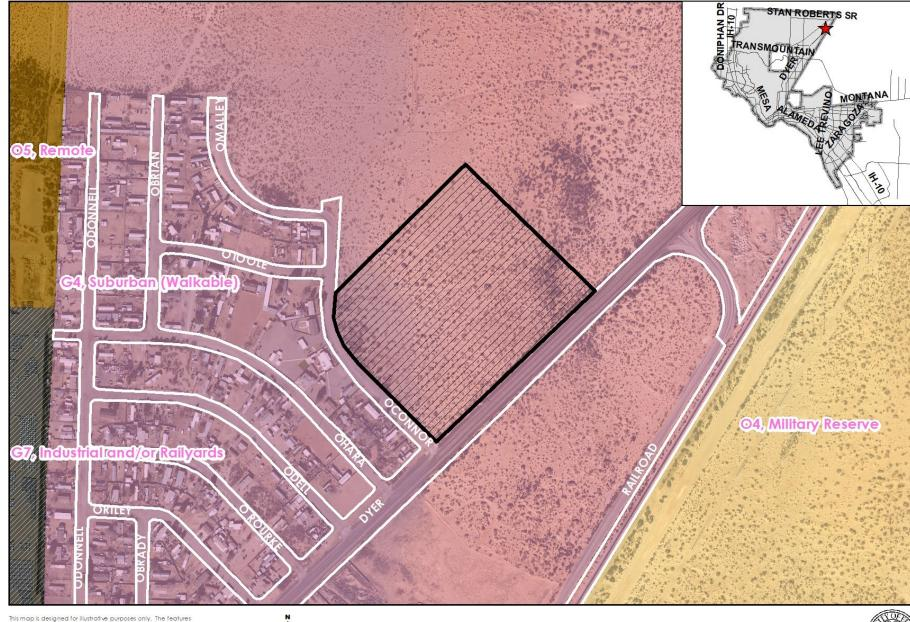
0



ee



#### PZRZ21-00019



500

750

1,000

Fee

0 125 250

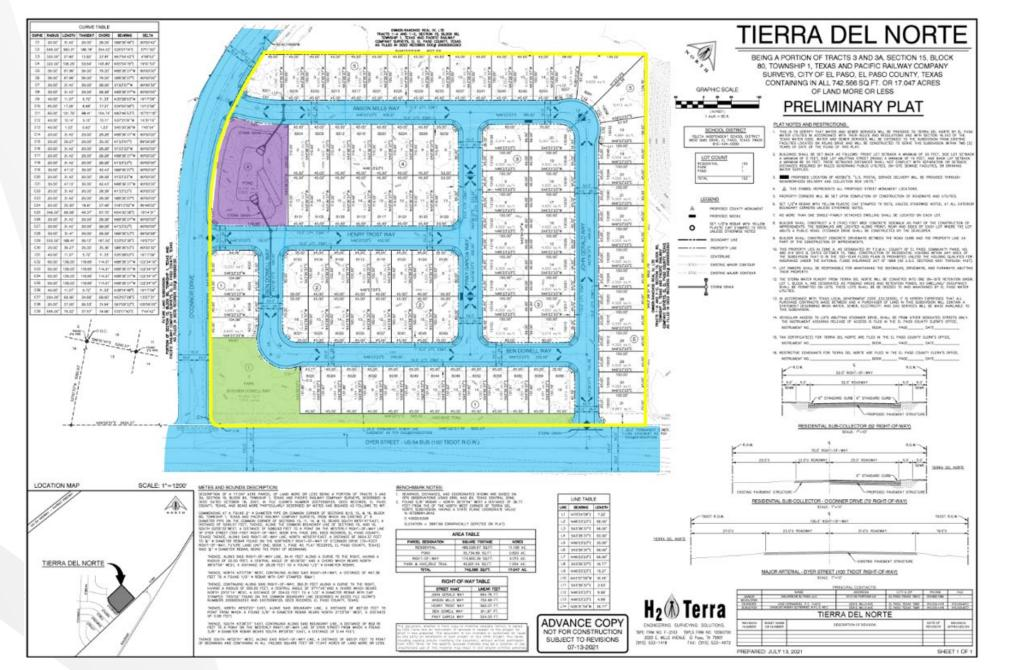


Future Land Use



Inis map is designed for illustrative purposes only. The features depicted here are approximate and more site-specific studies may be required to draw accurate conclusions. Enlargements of this map to scales greater than its ofiginal can induce errors and may lead to misinterpretations of the data. The Planning & Inspections Department Planning Division makes no claim to its accuracy or completeness.







### Conceptual Plan







# Subject Property



# Surrounding Development



W

Ν

S







# Public Input

- Notices were mailed to property owners within 300 feet on August 10, 2021.
- As of August 26, 2021, the Planning Division has received two phone calls of inquiry, but no communication in support/opposition to the rezoning request.





# Recommendation

• Staff recommends approval of the rezoning request.



## **Mission**

Deliver exceptional services to support a high quality of life and place for our community

# Vision

Develop a vibrant regional economy, safe and beautiful neighborhoods and exceptional recreational, cultural and educational opportunities powered by a high performing government

## ☆ Values

Integrity, Respect, Excellence, Accountability, People

