

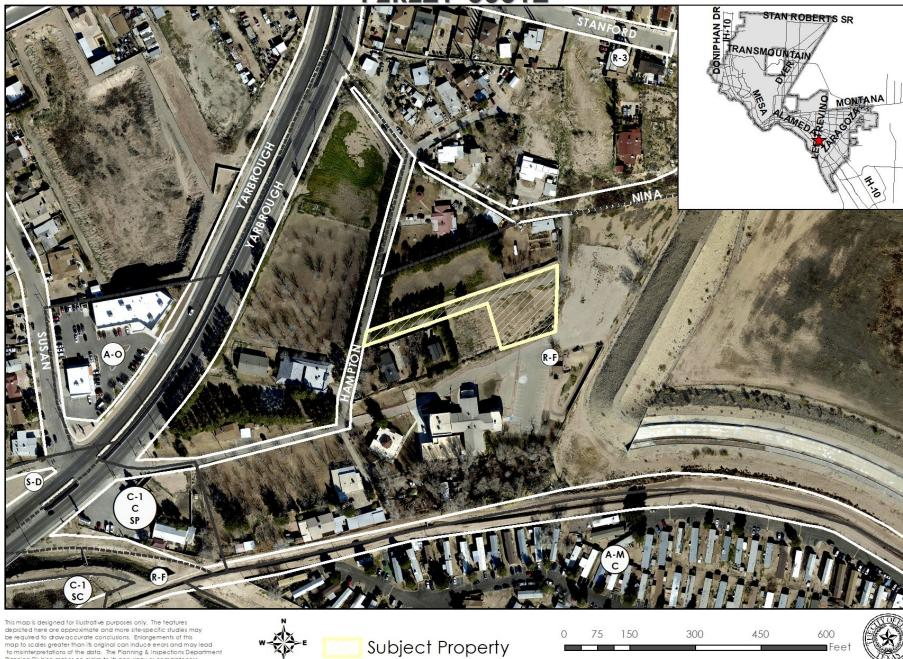
### North of Yarbrough Dr. and East of Hampton Rd. Rezoning

PZRZ21-00012





PZRZ21-00012



The required is a dwalcound controlsions, intergentents of mis-map to scales greater than its original can induce errors and may lead to misinterpretations of the data. The Planning & Inspections Department Planning Division makes no claim to its accuracy or completeness.

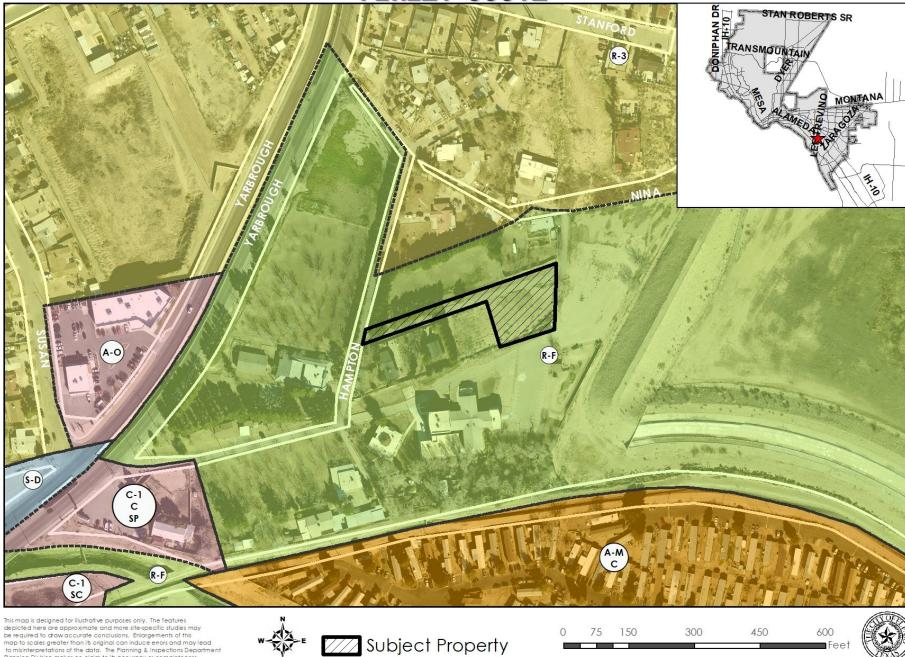
W-



### Aerial



#### PZRZ21-00012



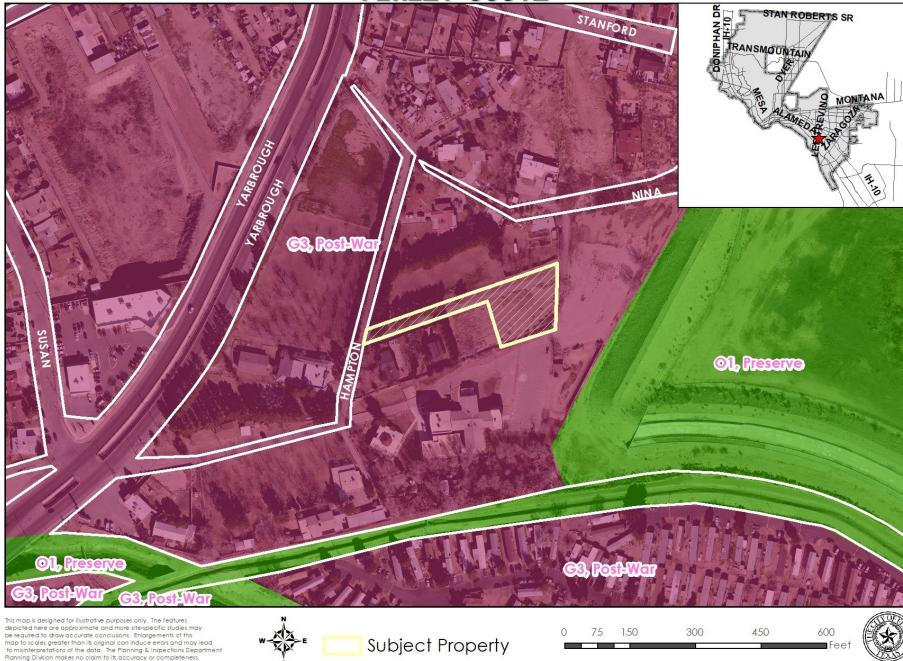
map to scales greater than its original can induce errors and may lead to misinterpretations of the data. The Planning & Inspections Department Planning Division makes no claim to its accuracy or completeness.



# Existing Zoning

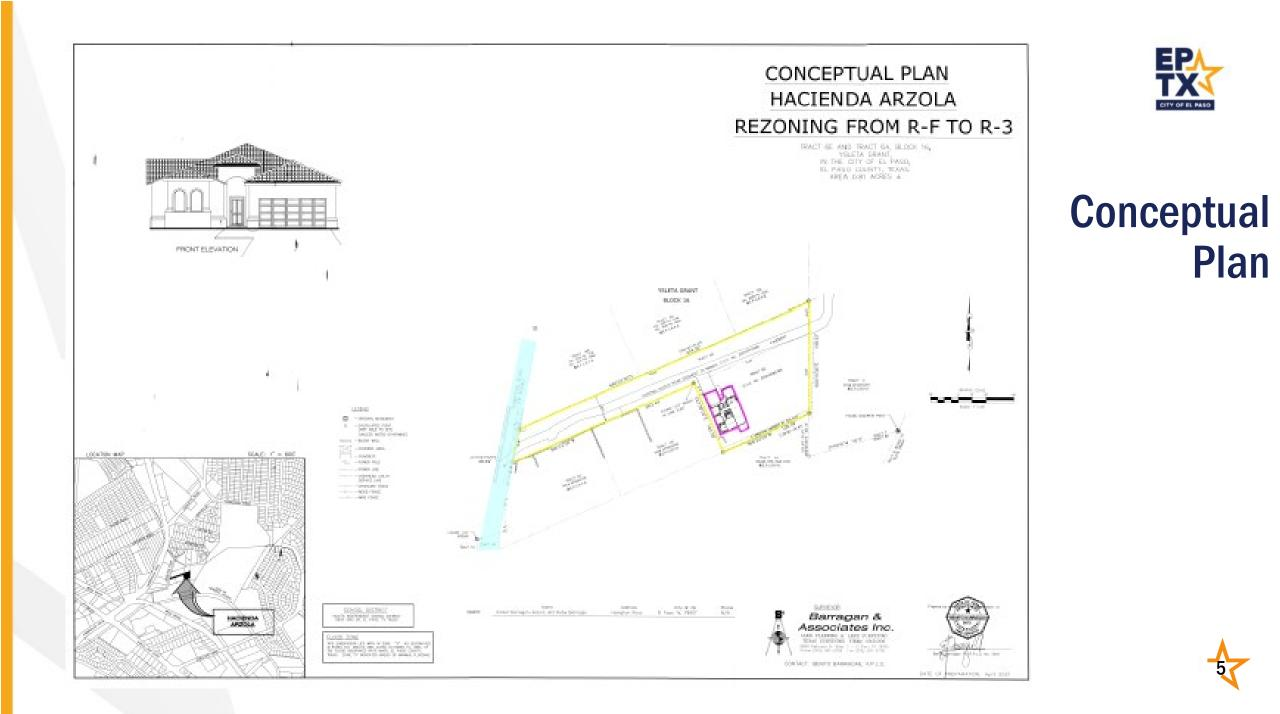


#### PZRZ21-00012





### Future Land Use







## Subject Property



# Surrounding Development



W







S



E

### **Public Input**

- Notices were mailed to property owners within 300-feet on June 17, 2021. As of June 24, 2021.
- Planning has received one email from Lomaland Neighborhood Association and Mission Valley Civic Association in support to the rezoning request.





### Recommendation

• Staff recommend APPROVAL of the rezoning request



### Mission

Deliver exceptional services to support a high quality of life and place for our community

## Vision

Develop a vibrant regional economy, safe and beautiful neighborhoods and exceptional recreational, cultural and educational opportunities powered by a high performing government

### ☆ Values

Integrity, Respect, Excellence, Accountability, People