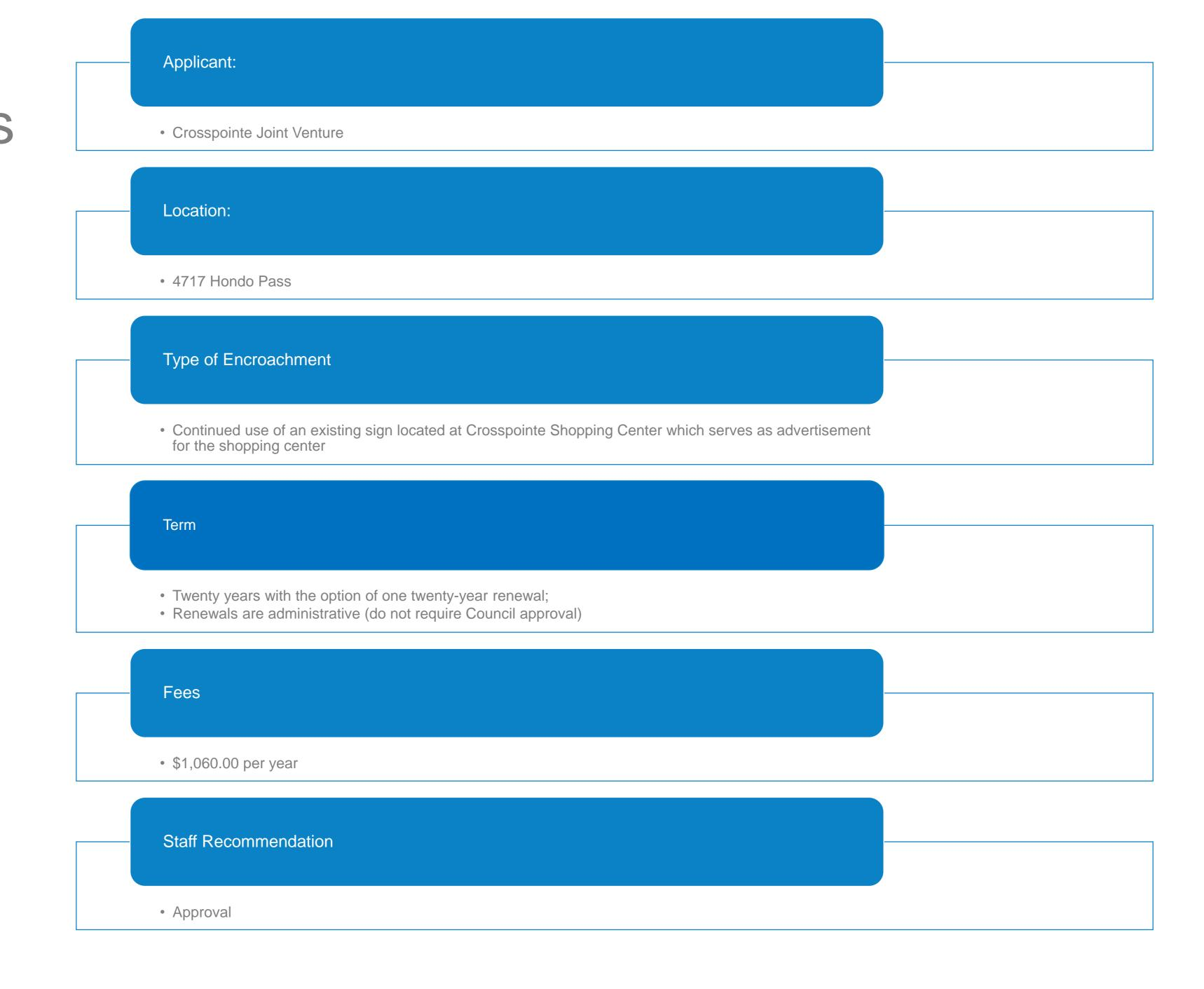
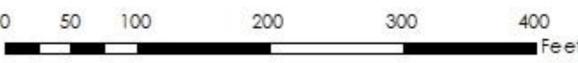


License Details

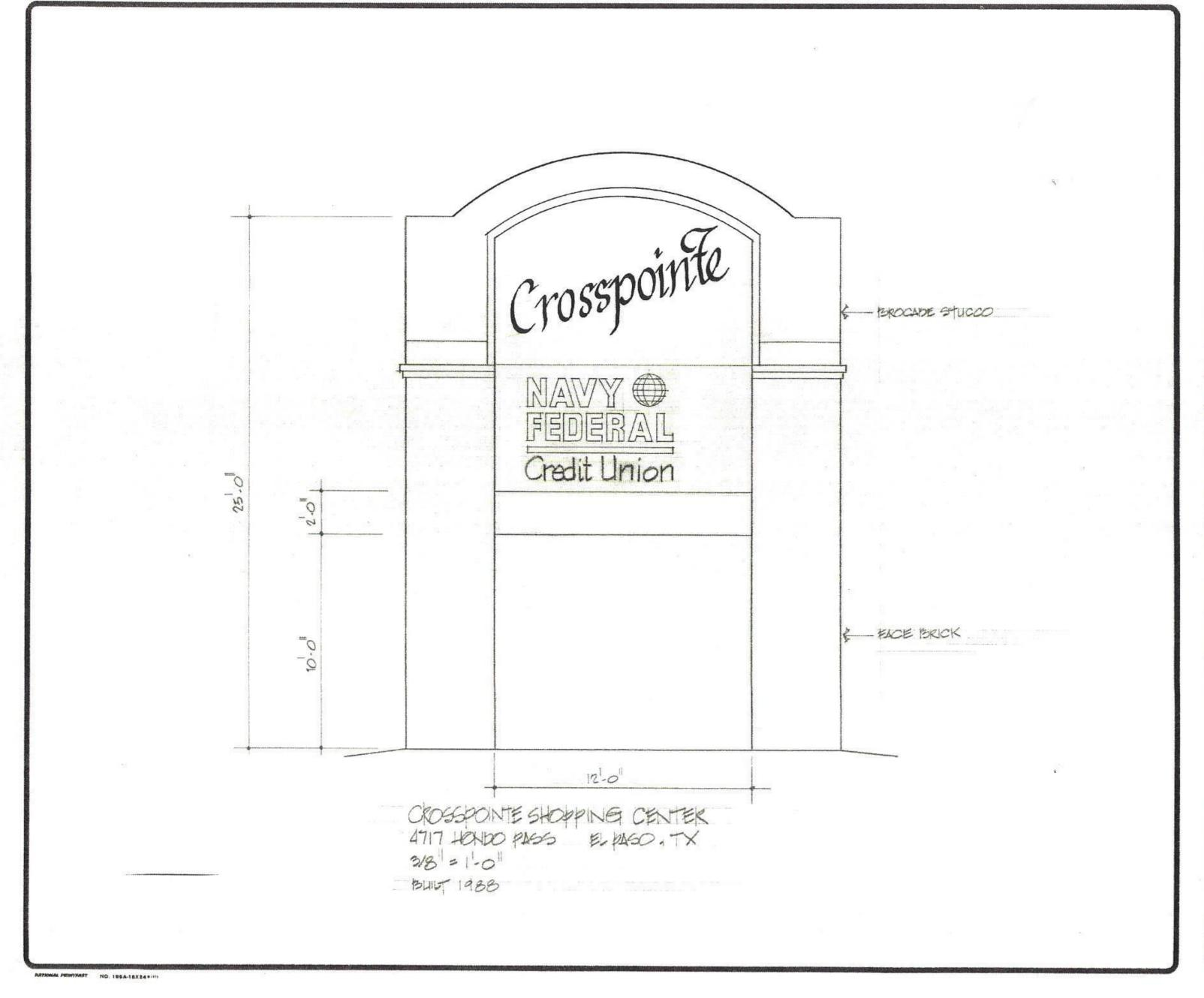



NESV2019-00011 MAUREEN 515 15 at 5 5 a 5 5 5 5 . At 4831 HONDO PASS * * * * * * * This map is designed for Businalive purposes only. The leafures 200 depicted here are approximate and more ste-specific studies may be required to draw accurate conclusions. Enlargements of the

map to scales greater than its original can induce errors and may lead To mainterpretations of the data. The Manning & Impections Department Hanning Division makes no claim to its accuracy or completeness.



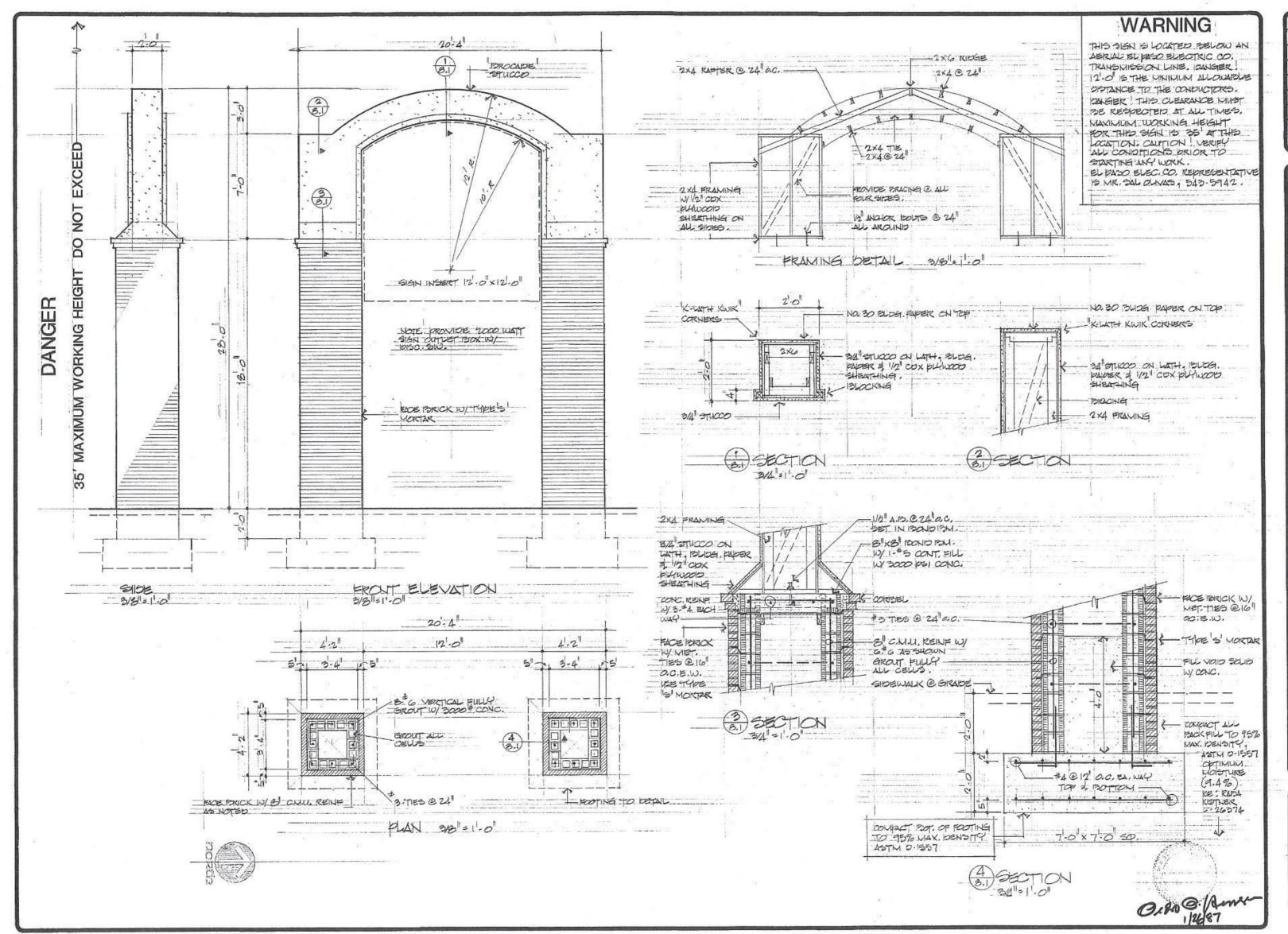






30e m. Jannes

ZAVATEO Z





CHECKED

JAN 1987

AS NO ED



DASSO





Recommendation | Public Input



DCC/Planning Division recommendation:

Approval

Public Input:

N/A

Strategic Goal #3 Promote the Visual Image of El Paso

- 3.1 Provide business friendly permitting and inspection processes
 - 3.2 Improve the visual impression of the community

