# CITY OF EL PASO, TEXAS AGENDA ITEM DEPARTMENT HEAD'S SUMMARY FORM

**DEPARTMENT:** 

Aviation

**AGENDA DATE:** 

January 19, 2021

CONTACT PERSON NAME AND PHONE NUMBER: Samuel Rodriguez, P.E. Aviation Director (915) 212-7301

DISTRICT(S) AFFECTED: 2

CITY STRATEGIC GOAL 1: Create an Environment Conducive to Strong, Sustainable Economic Development.

#### **SUBJECT:**

That the City Manager be authorized to sign the First Amendment to the May 1, 1980 Lease between the City of El Paso ("Lessor") and El Paso Independent School District ("Lessee") for the property described as a portion of Lot 10 and all of 11, Block 2-C, El Paso International Airport Tracts, Unit 4, El Paso, Texas also known as 6531 Boeing Drive, El Paso, Texas.

The legal description is revised to a portion of Lot 10 from all of Lot 10. Additionally, the Rights Upon Expiration are amended to allow the asphalt and landscaping in the excepted area to remain. Improvements outside the excepted area will be removed at expiration of the lease. EPISD is required to perform an environmental site assessment of the removed and excepted areas. If remediation is required, EPISD will remediate the areas.

## BACKGROUND / DISCUSSION:

EPISD is relocating its administrative offices downtown to 1014 North Stanton, El Paso, Texas. The Planetarium has been relocated to Crosby Elementary School and the Transportation operations has moved to the new Delta Operations Center.

#### PRIOR COUNCIL ACTION:

May 1, 1980 - Lease Agreement

## AMOUNT AND SOURCE OF FUNDING:

N/A This is a revenue – generating item.

<b>BOARD / COMMISSION ACTION:</b>	
N/A	

on

**DEPARTMENT HEAD:** 

Samuel Rodriguez, P.E. Aviation Director

(If Department Head Summary Form is initiated by Purchasing, client department should sign also)

Information copy to appropriate Deputy City Manager

# RESOLUTION

# BE IT RESOLVED BY THE CITY COUNCIL OF THE CITY OF EL PASO:

That the City Manager be authorized to sign a First Amendment to May 1, 1980 Lease by and between the City of El Paso ("Lessor") and the El Paso Independent School District ("Lessee") regarding the following described property:

A portion of Lot 10 and all of 11, Block 2 Unit 4, El Paso International Airport, El Pa	
APPROVED this day of	2021.
	CITY OF EL PASO
ATTEST:	Oscar Leeser Mayor
Laura D. Prine City Clerk	
APPROVED AS TO FORM:	APPROVED AS TO CONTENT:
Kristen Lynn Hamilton-Karam Senior Assistant City Attorney	Sam Rodniguez, P.E. Director of Aviation

STATE OF TEXAS	)	FIRST AMENDMENT TO
	)	INDUSTRIAL SITE LEASE DATED
COUNTY OF ELPASO	)	MAY 1, 1980

This First Amendment to the Industrial Site Lease Effective Date May 1, 1980 by and between the City of El Paso ("Lessor") and the El Paso Independent School District ("Lessee") collectively (the "Parties") is entered into this \_\_\_\_\_day of \_\_\_\_\_\_\_\_, 2021.

WHEREAS, effective May 1, 1980, the Lessor entered into an Industrial Site Lease ("Lease") with Lessee covering the following described property:

A portion of Lot 10 and all of 11, Block 2-C, El Paso International Airport Tracts, Unit 4, El Paso, Texas ("Premises").

WHEREAS, Article I, Paragraph A contained an error in the legal description, which did not state that only a portion of Lot 10 was included in the premises demised, and the Parties wish to correct such error, and acknowledge that Exhibit B to the Original Lease contained the correctly described property, which was known to both parties throughout the full term of the Lease to date;

WHEREAS, pursuant to Article IX – Rights Upon Termination, the Lessor shall be entitled to have the leased land returned to Lessor clear of all improvements above ground level, which have been constructed by Lessee;

WHEREAS, the Parties desire to amend Article IX of the Lease to allow certain ground level improvements such as asphalt and landscaping to remain in specified areas in order to reduce cost to the Lessee and reduce the particulate air matter in and around the El Paso International Airport.

**NOW THEREFORE**, in consideration of the mutual covenants contained herein and other good and valuable consideration, the receipt and sufficiency of which is hereby acknowledged, the Parties agree as follows:

1. That Article I, Paragraph A is hereby amended and corrected to read:

A. DESCRIPTION OF PREMISES DEMISED. The premises hereby are:

A portion of Lot 10 and all of Lot 11, Block 2-C, .El Paso International Airport Tracts, Unit 4.

The location of the leased premises is set forth on Exhibits A and B, attached hereto and by this reference made a part hereof.

2. Article IX, Rights Upon Expiration is hereby amended in its entirety as follows:

Article IX, Rights Upon Expiration

Upon the expiration, termination or cessation of this Lease for any reason

18-1003-811/PL#991634v.5/First Amendment to Industrial Site Lease dated May 1, 1980/KLHK

("expiration"), Lessee, at its own cost and expense, shall be responsible for the removal of all improvements from the Premises, except for the asphalt and landscaping identified in Exhibit 1, incorporated herein for all purposes ("Excepted Area from Removal"), and must complete such removal within one hundred eighty (180) days from the expiration of this Lease.

No later than ninety (90) days after the removal of improvements described above, but for the Excepted Area of Removal, Lessee, at its own cost and expense, shall submit to Lessor a written copy of a current certified environmental site assessment of the Premises that complies with all applicable legal requirements, which shall include among other routine components, a soil analysis incorporating borings as may be required by Lessor, including the Excepted Area of Removal. If the environmental site assessment requires remediation, Lessor will notify Lessee within 30 days that the Premises shall require environmental remediation ("Notification"). If remediation is required, Lessee shall complete any work necessary, no later than 180 days after Lessor provides Notification, to cause the Premises to be in compliance with applicable environmental laws. If the environmental site assessment requires remediation of the Excepted Area from Removal, then Lessee shall remove the asphalt and landscaping identified in Exhibit 1 and remediate the subject area within 180 days of Notification. Upon Lessee's completion of the removal of asphalt and landscaping identified in Exhibit 1 and the remediation required by the environmental site assessment, Lessee shall notify Lessor. Lessor shall notify Lessee if remediation is not complete pursuant to Lessor's Notification within 30 days after receipt of Lessee's notice that remediation is complete, and the Parties shall agree to the timeframe to complete any remaining remediation. The City Manager or designee is authorized to agree to the timeframe for such completion on behalf of the Lessor and the Superintendent or designee is authorized to agree to the timeframe for such completion on behalf of the Lessee.

If the environmental site assessment does not require remediation, including the Excepted Area from Removal, then this Lease will automatically terminate 30 days after such notice to Lessor by Lessee, and Lessee shall have no further obligation to Lessor under the Lease.

Excluding the Excepted Area from Removal, any occupancy by Lessee for the purposes of removing the improvements, completing the environmental site assessment and any required remediation of the Premises shall be subject to the Ground Rental due hereunder, not any rental as identified in paragraph Article IV, D, Holding Over, and provided further that the Lessee shall continue to be bound by the terms and conditions of this Lease. Lessee and Lessor agree that this continued tenancy will not be continued as an extension or renewal of the lease term for other than the aforementioned one hundred eighty (180) days. Excluding the Excepted Area from Removal, if Lessee should occupy the Premises beyond the identified one hundred eighty (180) days for purposes of removing the improvements, completing the environmental site assessment and any required

remediation of the Premises or if Lessee should occupy the Premises beyond the identified one hundred eighty (180) day for purposes other than removing the improvements, completing the environmental site assessment and any required remediation of the Premises, Lessee shall be subject to the paragraph Article IV, D, Holding Over. If Lessee fails to provide the environmental site assessment and any required remediation of the Premises, Lessor may provide such at Lessee's expense.

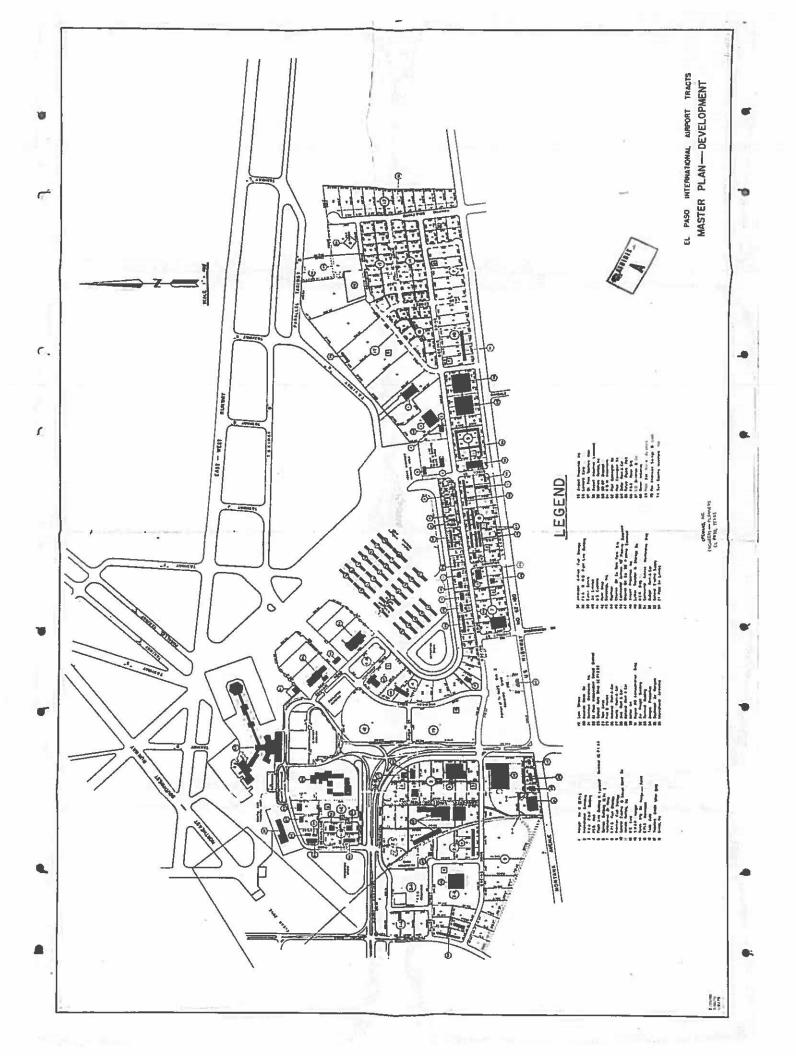
- 3. Except as expressly modified here all other terms and conditions of the Industrial Site Lease effective May 1, 1980, shall remain in full force and effect and shall remain as written.
- 4. Regardless of the date executed, the Effective Date of this First Amendment to the Industrial Site Lease shall be January 19, 2021.

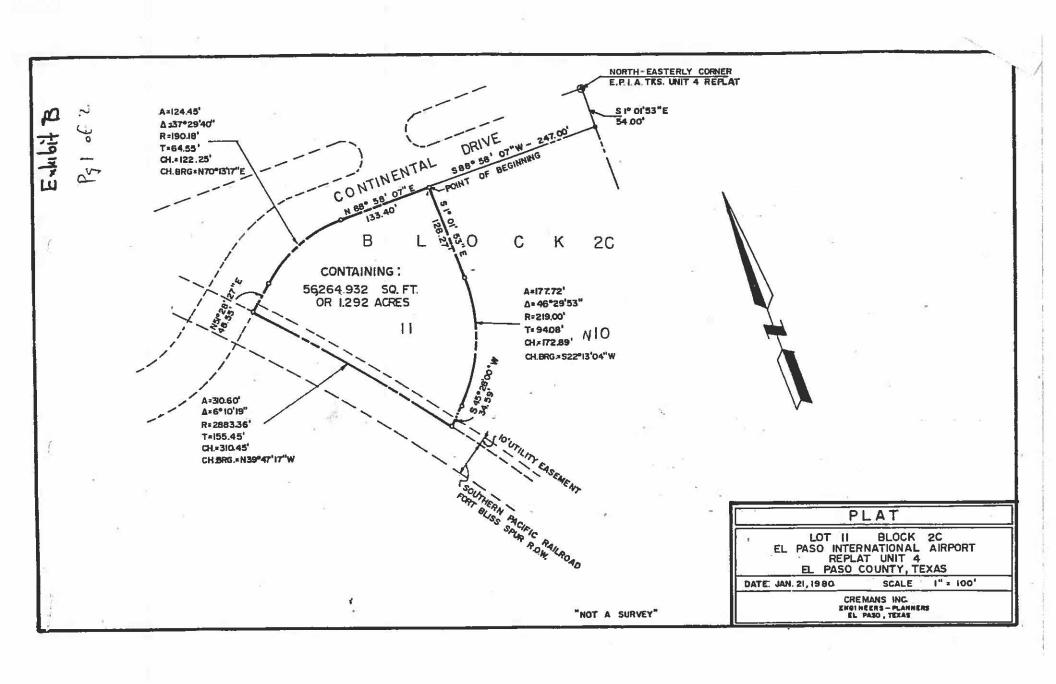
IN WITNESS WHEREOF, this First Amendment to the Industrial Site Lease has been approved by the parties hereto as of the date first noted above.

LESSOR: CITY OF EL PASO Tomás González City Manager APPROVED AS TO FORM: APPROVED AS TO CONTENT: Samuel Rodriguez, P.E. Kristen L. Hamilton-Karam Director of Aviation Senior Assistant City Attorney ACKNOWLEDGMENT THE STATE OF TEXAS ) COUNTY OF EL PASO This instrument was acknowledged before me on this \_\_\_ day of \_\_\_\_\_ by Tomás González, as City Manager of the City of El Paso (Lessor). Notary Public, State of Texas My Commission Expires: [SIGNATURES CONTINUE ON THE FOLLOWING PAGES]

18-1003-811/PL#991634v.5/First Amendment to Industrial Site Lease dated May 1, 1980/KLHK

APPROVED AS TO FORM:	LESSEE: El Paso Independent School District	
Jeanne C. Collins General Counsel El Paso Independent School District	Bob Geske President, Board of Trustee	
ACKNOWLEDGMENT		
THE STATE OF TEXAS )  COUNTY OF EL PASO )		
This instrument was acknowledged before me on this day of 2021 by Bob Geske as President, Board of Trustees of the El Paso Independent School District (Lessee).		
My Commission Expires:	Notary Public, State of Texas	





PREPARED FOR: El Paso International Airport

Lot 11 Block 2C

El Paso International Airport Tracts

Replat Unit 4

El Paso County, Texas

#### PROPERTY DESCRIPTION

Description of a parcel of land being Lot 11, Block 2C, El Paso International Airport Tracts, Unit 4 Replat, El Paso County, Texas and being more particularly described by metes and bounds as follows:

From a point, said point being the northeasterly corner of El Paso International Airport Tracts, Replat Unit 4, said point also lying on the northerly right-of-way line of Continental Drive, thence South 1° 01′ 53″ East a distance of 54.00 feet to a point on the southerly right-of-way line of Continental Drive; thence, along said right-of-way line, South 88° 58′ 07″ West a distance of 247.00 feet to THE POINT OF BEGINNING;

Thence South 1° 01' 53" East a distance of 128.27 feet;

Thence 177.72 feet along the arc of a curve to the right whose interior angle is  $46^\circ$  29' 53", whose radius is 219.00 feet, whose chord bears South 22° 13' 04" West a distance of 172.89 feet;

Thence South 45° 28' 00" West a distance of 34.59 feet to a point lying on the easterly right-of-way line of the Southern Pacific Railroad Fort Bliss Spur Tract;

Thence along said railroad right-of-way line, 310.60 feet along the arc of a curve to the left whose interior angle is 6° 10' 19", whose radius is 2883.36 feet whose chord bears North 39° 47' 17" West a distance of 310.45 feet to a point, said point lying on the southerly right-of-way line of Continental Drive;

Thence North 51° 28' 27" East, along said right-of-way line a distance of 48.55 feet;

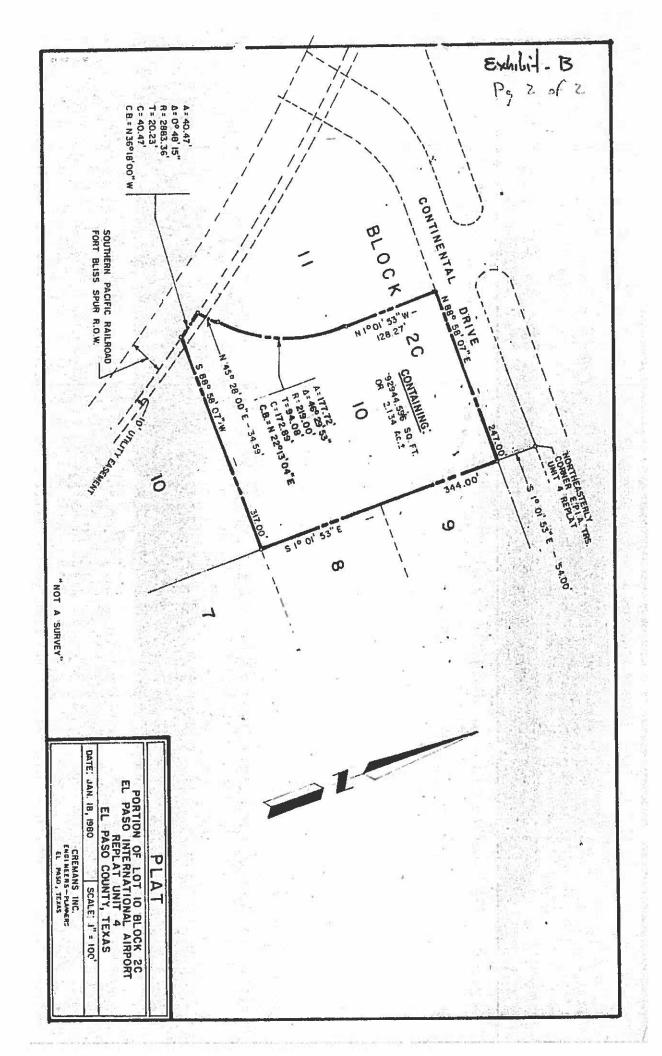
Thence continuing on the said right-of-way line 124.45 feet along the arc of a curve to the right whose interior angle is 37° 29' 40", whose radius is 190.18 feet, whose chord bears North 70° 13' 17" East a distance of 122.25 feet;

Thence along said right-of-way line, North 88° 58' 07" East a distance of 133.40 feet to THE POINT OF BEGINNING and containing in all 56264.932 square feet or 1.292 acres of land more or less.

Ramon E. Lara, P.E.

CREMANS, INC.

January 17, 1980



PREPARED FOR: El Paso International Airport
A Portion of Lot 10 Block 20
El Paso International Airport Tracts
Replat of Unit 4
El Paso County, Texas

#### PROPERTY DESCRIPTION

Description of a parcel of land being a Portion of Lot 10 Block 2C, El Paso International Airport Tracts, Replat Unit 4, El Paso County, Texas and being more particularly rescribed by metes and bounds as follows:

From a point, said point being the northeasterly corner of El Paso International Airport Tract Unit 4, said point also lying on the northerly right-of-way line of Continental Drive, thence South 1° 01' 53" East a distance of 54.00 feet to a point on the southerly right-of-way line of Continental Drive, said point being THE POINT OF BEGINNING;

Thence Eouth  $1^{\circ}$  01' 53" East a distance of 344.00 feet along the easterly boundary line of said tract;

Thence South 88° 58' 07" West a distance of 317.00 feet to a coinglying of the easterly right-of-way line of the Southern Pacific Railros: Fort Bliss Sour Tract;

Theore along said Ral road right-of-way line, 40.47 feet along arc of surve to the left, whose interior angle is 0° 48' 15", whose ruffus is 2883.46 feet whose chord bears North 36° 18' 00" which a discasse of 40.47 feet,

Thence No-th 45° 28' 00" East a distance of 34.59 feet;

Thence 1.72 feet along the arc of a curve to the left whose interior angle is 46° 29' 53", whose radius is 219.00 feet, whose chord bears worth 22° 13' C4" East a distance of 172.89 feet;

Thence North 19 011 53" West a distance of 128.27 feet to a point lying or the southerly right-of-way line of Continental Drives

Thence Morth SS 58' 97" East along said right-of-way line a distance of 247.00 feet to THE POINT OF BEGINNING and containing in all 92944.596 square feet or 2.134 acres of land more or less.

Ramon E. Lara, P. LREMANS, INC.

January 17, 1980

# Exhibit-1



**Key to Buildings:** 1-ADMINISTRATION

2-OPERATIONS

3-MAINTENANCE SHOP

4-DRIVER'S LOUNGE

5-TRANSPORTION HUB

Note: Area highlighted in RED represents the leased area.