

11248 and 11254 Montana Avenue, and 3667 George Dieter Drive Rezoning


PZRZ22-00044

Strategic Goal 3.

Promote the Visual Image of El Paso



PZRZ22-00044



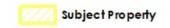


Aerial

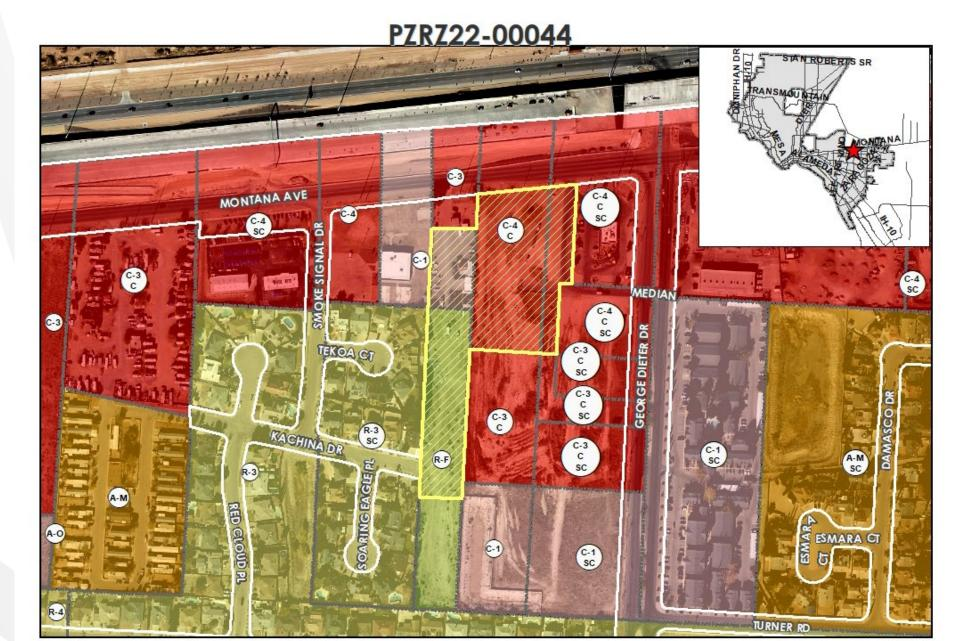


This map is designed for illustrative purposes only. The features depicted here are approximate and more site-specific studies may be required to draw accourate conclusions. Enlargements of this map to scales greater than its original continuous errors and may feat to mainterpretations of the data. The flaming & Inspections Department Harning Briston makes no claim to its accouracy or completiumers.











Existing Zoning



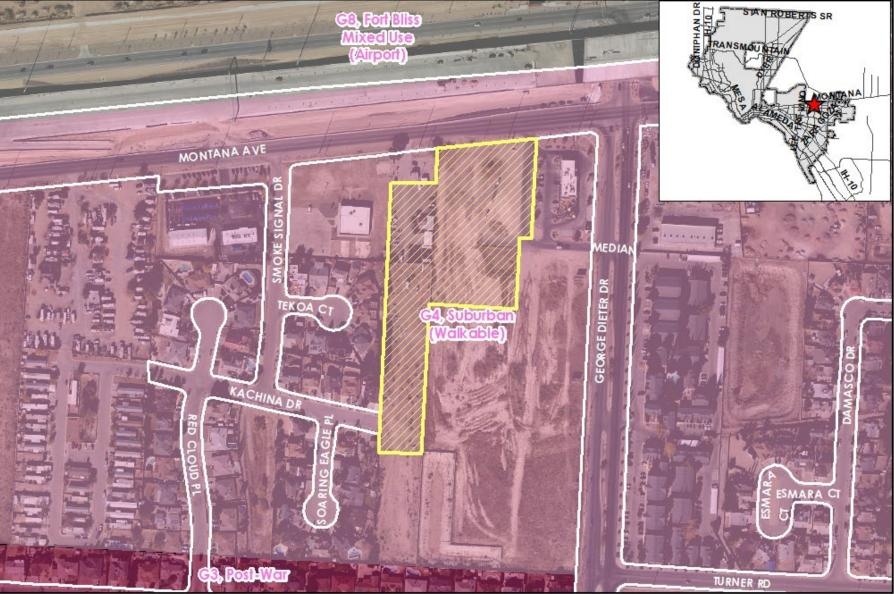
This map is designed for illustrative purposes only. The features depicted here are approved also and more alleage also studies may be required to draw accountile conclusions. Finlangement of this map to scales greater than its original continuous errors and may lead to mainterpretations of the data. The filancing & frepretations Department Planning Division makes no addim to its accountage or complete ress.







PZRZ22-00044

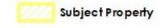




Future Land Use





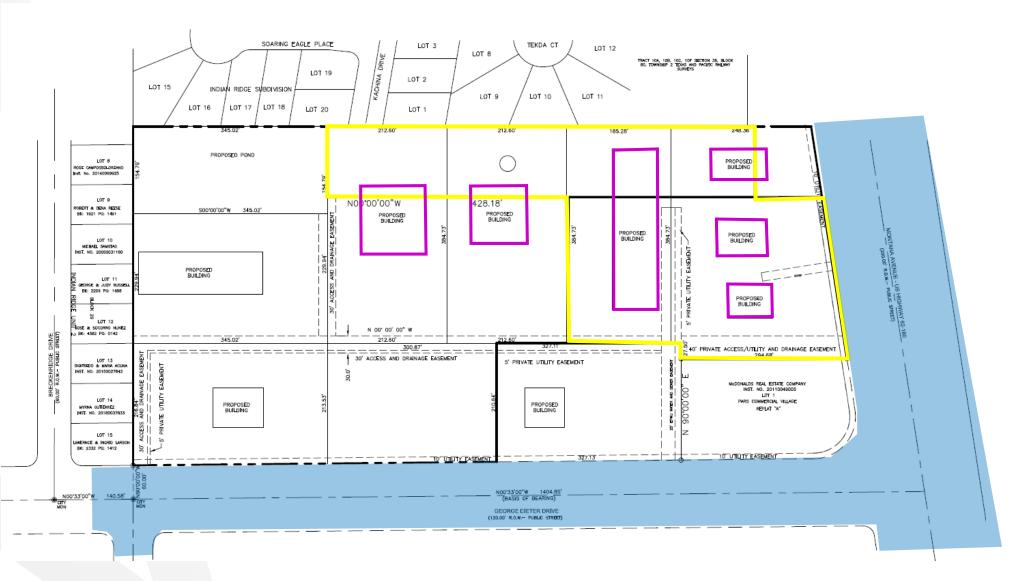












Conceptual Site Plan







Subject Property








Subject Property



Surrounding Development

















Public Input

- Notices were mailed to property owners within 300 feet on March 23, 2023.
- The Planning Division has not received any communications in support or opposition to the request but staff has received 3 phone calls and 2 emails of inquiry.





Recommendation



CPC and Staff recommend approval of the rezoning with the following conditions:

- 1. That a detailed site development plan shall be reviewed and approved per the El Paso City Code prior to the issuance of building permits.
- 2. That a twenty-foot (20') landscaped buffer with high-profile native or naturalized trees of at least two-inch (2") caliper and ten feet (10') in height shall be placed at twenty feet (20') on center along the property lines adjacent to residential zone districts or uses. The landscaped buffer shall be irrigated and maintained by the property owner at all times and shall be installed prior to the issuance of any certificates of occupancy.
- 3. That no building(s) shall be constructed closer than fifty (50) feet to the property lines adjacent to residential zone districts or uses.



Recommendation



- 4. That ingress and egress at Kachina Drive be limited to emergency vehicles through use of a gate.
- 5. That a minimum 500-foot distance be required between any establishments meeting both of the following criteria:
- a. Establishment deriving 51% or more of their income from the sale of alcoholic beverages for on-premise
 - consumption; and
 - b. Providing outdoor amplified sound.
- 6. That within twenty feet (20') from the front property line abutting Montana Avenue, no vehicular storage or display shall be allowed.









Mission

Deliver exceptional services to support a high quality of life and place for our community

Vision

Develop a vibrant regional economy, safe and beautiful neighborhoods and exceptional recreational, cultural and educational opportunities powered by a high performing government

☆ Values

Integrity, Respect, Excellence, Accountability, People