



Transportation Alternative Set-Aside (TASA) Applications



September 27,2022



Program

Transportation Alternatives Set-Aside (TASA) program provides funding for projects and activities defined as **transportation alternatives** including:

- On- and off-road pedestrian and bicycle facilities
- Infrastructure projects for improving non-driver access to public transportation and enhanced mobility
- Community improvement activities
- Environmental mitigation, trails that serve a transportation purpose, and safe routes to school projects

Eligibility

Facilities for Active Transportation (Pedestrians and Bicycles)

Active transportation projects are those that make non-motorized transport safe, convenient, and appealing. Such projects eligible for TA Set-Aside Program funding include the following activities:

- a) Construction, planning, and design of on-road and off-road trail facilities for pedestrians, bicyclists, and other non-motorized forms of transportation, including sidewalks, bicycle infrastructure, pedestrian and bicycle signals, traffic-calming techniques, lighting and other safety-related infrastructure, and transportation projects to achieve compliance with the Americans with Disabilities Act of 1990 (42 U.S.C. 12101 et seq.).
- b) Construction, planning, and design of infrastructure-related projects and systems that will provide **safe routes** for non-drivers, including children, older adults, and individuals with disabilities to access daily needs.
- Conversion and use of abandoned railroad corridors for trails for pedestrians, bicyclists, or other non-motorized transportation users.

Criteria

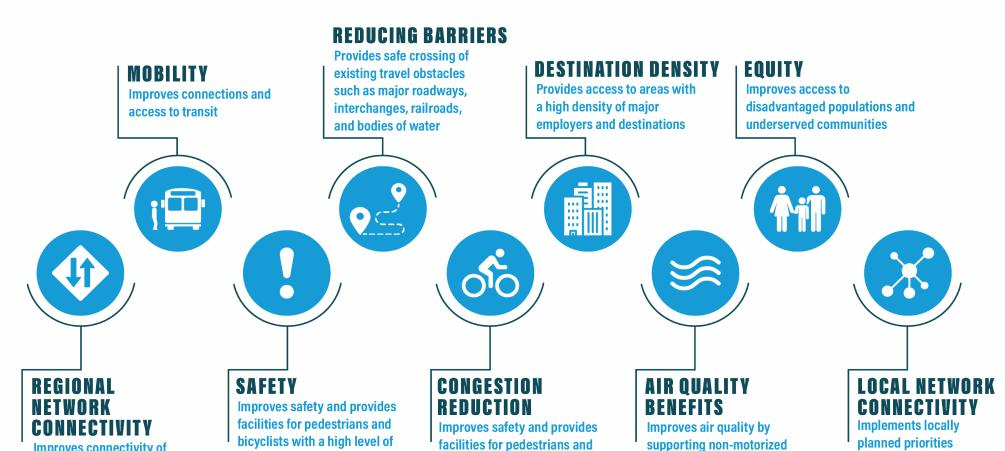
Improves connectivity of

regional paths and bikeways

between cities and counties

comfort and suitable for users

of all ages and abilities



bicyclists with a high level of

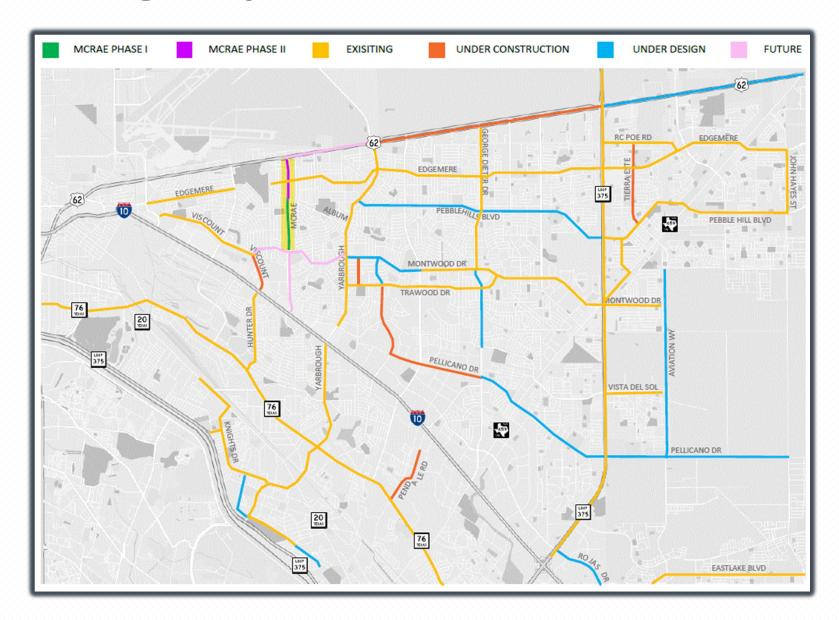
of all ages and abilities

comfort and suitable for users

supporting non-motorized

facility usage

COEP Bike Plan



Current Conditions









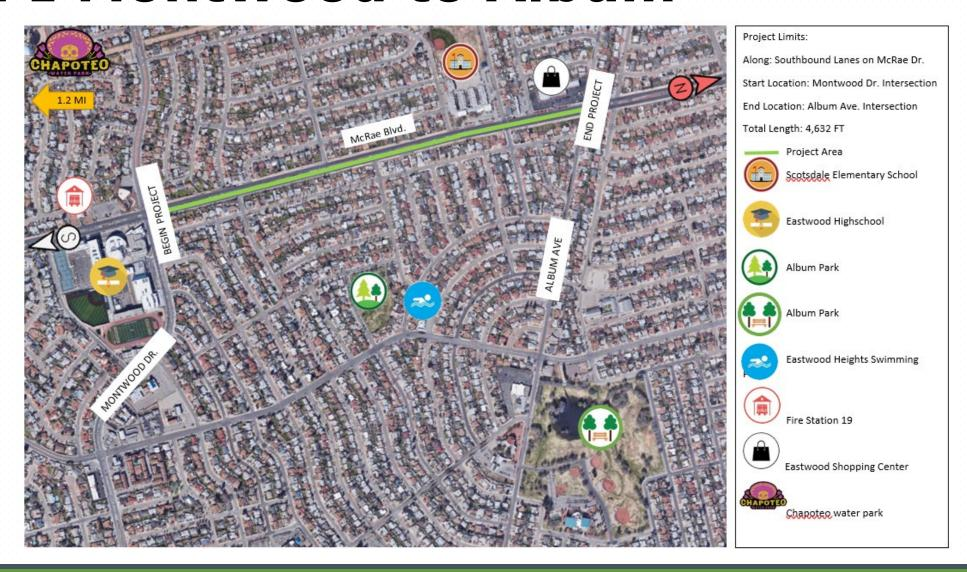








Project Location – Ph I Montwood to Album



Project Location – Ph II Album to Montana



Project Limits: Along: Southbound Lanes on McRae Dr. Start Location: Album Ave. Intersection End Location: Montana Ave. Intersection Total Length: 3,367FT Project Area Scotsdale Elementary School Album Park Cork Park Suffolk Park Tyrone Park Taco Bell Whataburger All Saints Episcopal Church Montwood Shopping Center **Shopping Center** WM Beauty Salon Lone Star Golf Club Sun Metro Transit Operation Center

Project Scope

McRae Shared Use Path

- Projects would include:
 - Pedestrian and bicycle path with signage
 - Landscaping
 - ADA curb ramps
 - Solar powered bollard lighting





Amount and Source of Funding

McRae Shared Use Path Montwood to Album

- Estimated total project cost: \$2.1M
- Estimated Federal participation amount requested \$1.4M
- Estimated City participation amount of \$720,000
- FY 2024

McRae Shared Use Path Album to Montana

- Estimated total project cost: \$1.9M
- Estimated Federal participation amount requested \$1.25M
- Estimated City participation amount of \$650,000
- FY 2025

