

1500 Joe Battle Boulevard Rezoning


PZRZ21-00009

Strategic Goal 3.

Promote the Visual Image of El Paso



PZRZ21-00009





Aerial



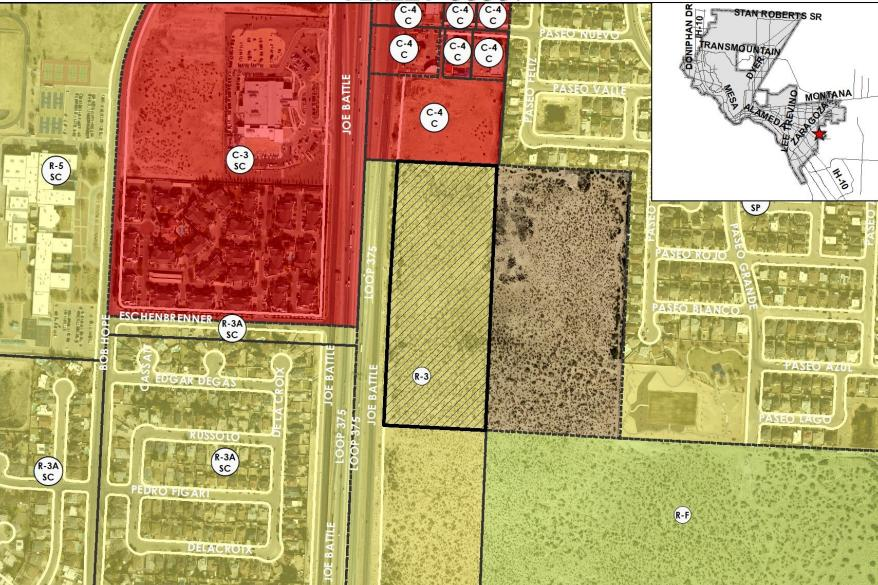
This map is designed for illustrative purposes only. The features depicted here are approximate and more site-specific studies may be required to draw accurate conclusions. Enlargements of this map to scales greater than it original can induce errors and may lead to misinterpretations of the data. The Planning & Inspections Department Planning Division makes no claim to its accuracy or completeness.







PZRZ21-00009



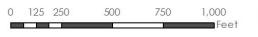


Existing Zoning





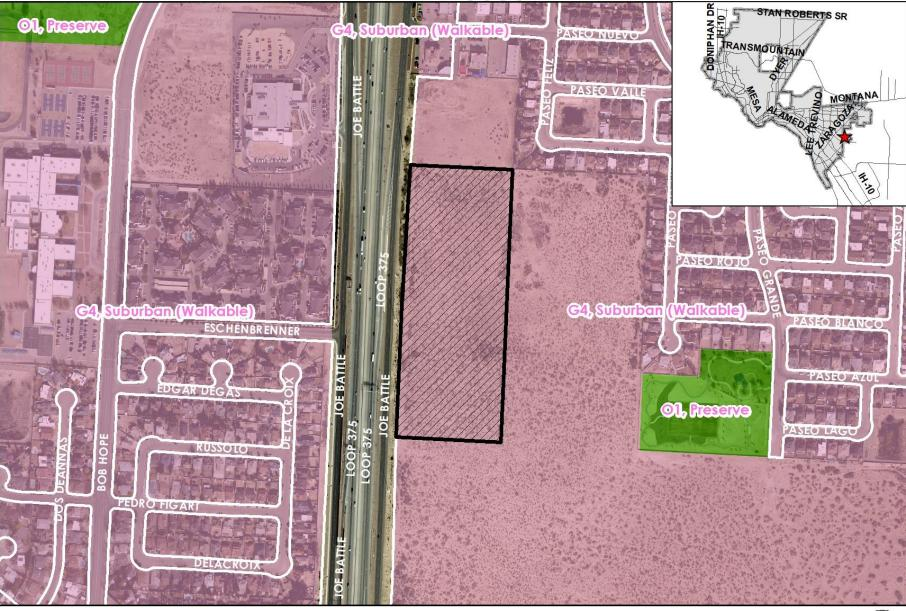








PZRZ21-00009





Future Land Use



This map is designed for illustrative purposes only. The features depicted here are approximate and more site-specific studies may be required to draw accurate conclusions. Enlargements of this map to scales greater than its original can induce errors and may lead to misinterpretations of the data. The Planning & Inspections Department Planning Division makes no claim to its accuracy or completeness.









Conceptual Plan







Subject Property



Surrounding Development















Public Input

- Notices were mailed to property owners within 300 feet on May 19, 2021.
- The Planning Division has received one (1) email communication in opposition to the request.







Recommendation

• Staff recommend APPROVAL of the rezoning request







Mission

Deliver exceptional services to support a high quality of life and place for our community

Vision

Develop a vibrant regional economy, safe and beautiful neighborhoods and exceptional recreational, cultural and educational opportunities powered by a high performing government

☆ Values

Integrity, Respect, Excellence, Accountability, People