

North of Vista del Sol Dr. and West of Joe Battle Blvd.

Rezoning

PZRZ24-00022

Strategic Goal 3.

Promote the Visual Image of El Paso



PZRZ24-00022





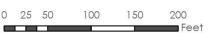




This map is designed for illustrative purposes only. The features depicted here are approximate and more site-specific studies may be required to draw accurate conclusions. Enlargements of this map to scales greater than its original can induce error and may lead to misinterpretations of the data. The Planning & Inspections Department Planning Division makes no claim to its accuracy or completeness.










PZRZ24-00022





Existing Zoning

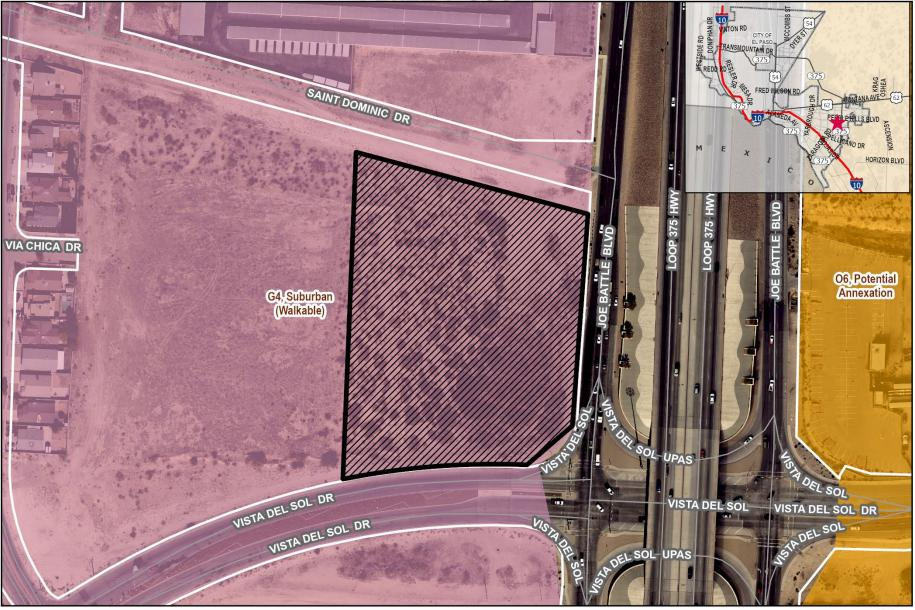








PZRZ24-00022





Future Land Use Map

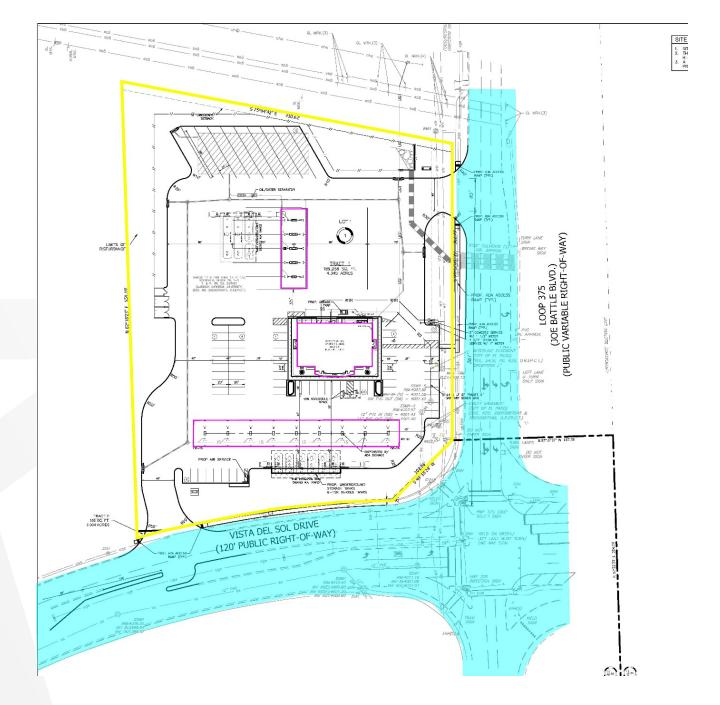


This map is designed for illustrative purposes only. The features depicted here are approximate and more site-specific studies may be required to draw accurate conclusions. Enlargements of this map to scales greater than its original can induce errors and may lead to mishitetpretations of the data. The Planning & Inspections Department Planning Division makes no claim to its accuracy or completeness.











Conceptual Plan







Subject Property



Surrounding Development

















Public Input

- Notices were mailed to property owners within 300 feet on October 23, 2024.
- The Planning Division has not received any communications in support or opposition to the request.







Recommendation

 Staff and CPC recommended approval of the rezoning request.







Mission

Deliver exceptional services to support a high quality of life and place for our community

Vision

Develop a vibrant regional economy, safe and beautiful neighborhoods and exceptional recreational, cultural and educational opportunities powered by a high performing government

☆ Values

Integrity, Respect, Excellence, Accountability, People