

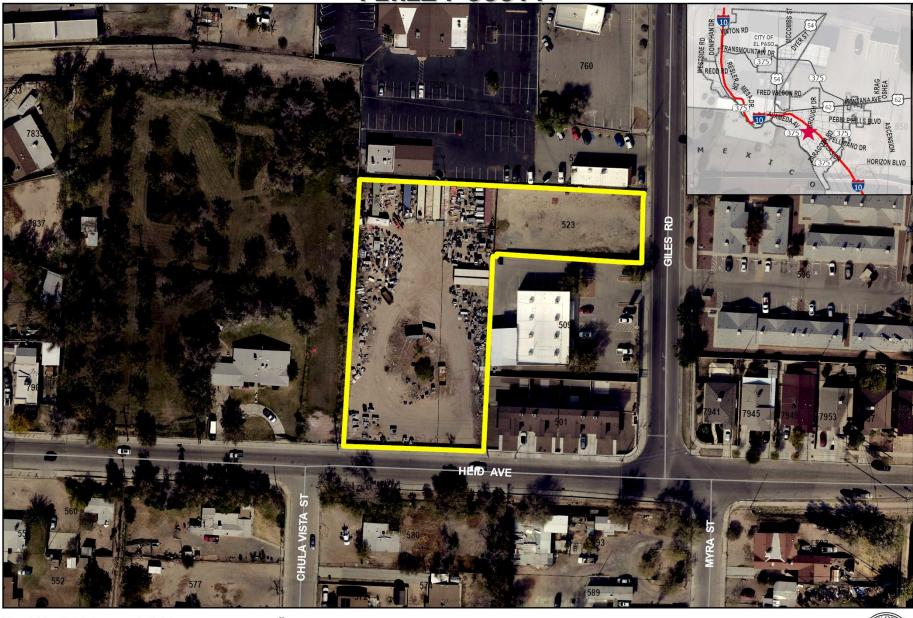
523 Giles Road Rezoning

PZRZ24-00011





PZRZ24-00011





Aerial

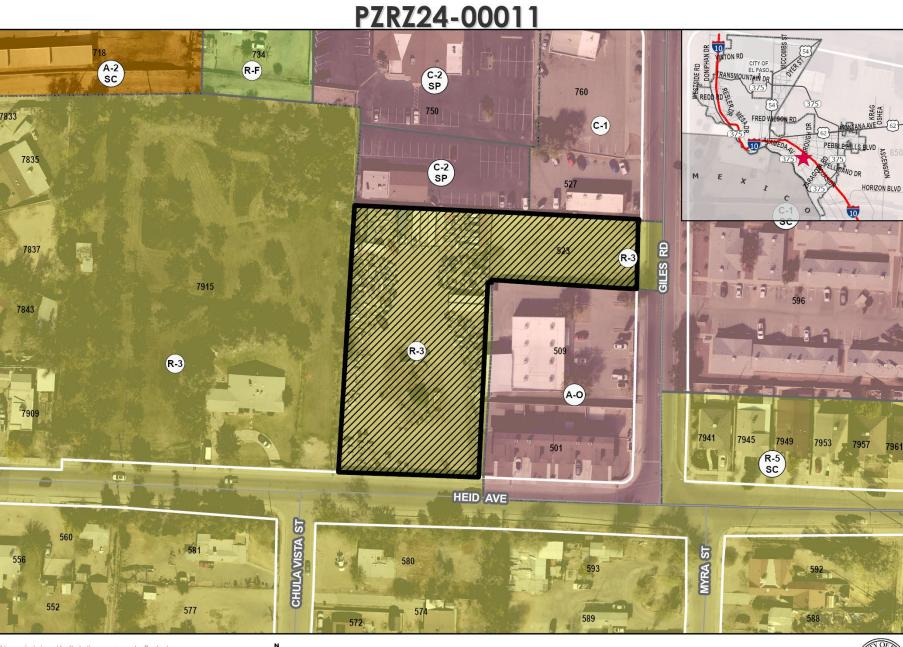


This map is designed for illustrative purposes only. The features depicted here are approximate and more site-specific studies may be required to draw accurate conclusions. Enlargements of this map to scales greater than its original can induce errors and may lead to misinterpretations of the data. The Planning & Inspections Department Planning Division makes no claim to its accuracy or completeness.



Subject Property

0 25 50 100 150 200






Existing Zoning



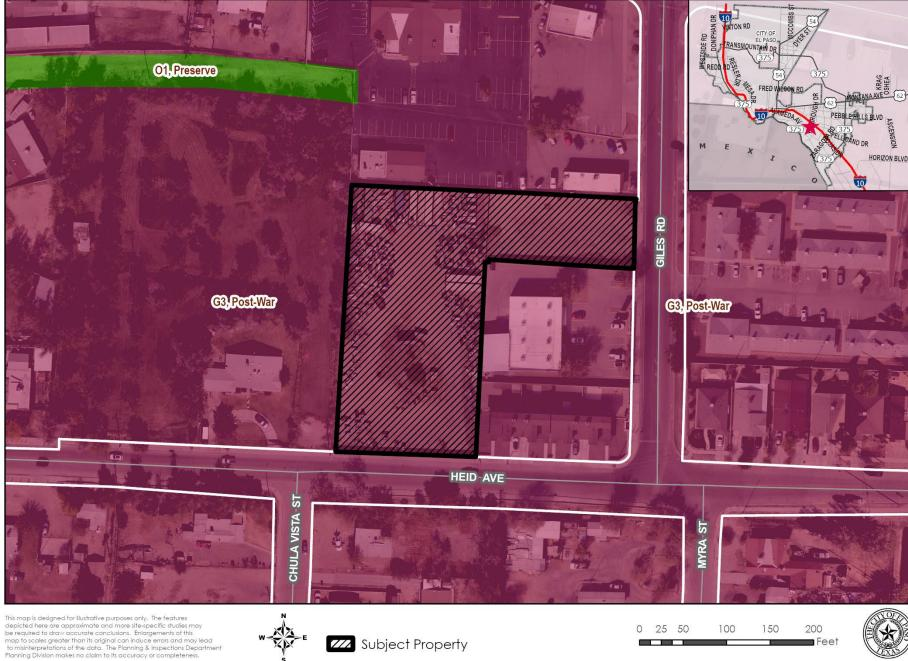
This map is designed for illustrative purposes only. The features depicted here are approximate and more site-specific studies may be required to draw accurate conclusions. Enlargements of this map to scales greater than its original can induce errors and may lead to misinterpretations of the data. The Planning & Inspections Department Planning Division makes no claim to its accuracy or completeness.



Subject Property



PZRZ24-00011




EP CITY OF EL PASO

Future Land Use Map

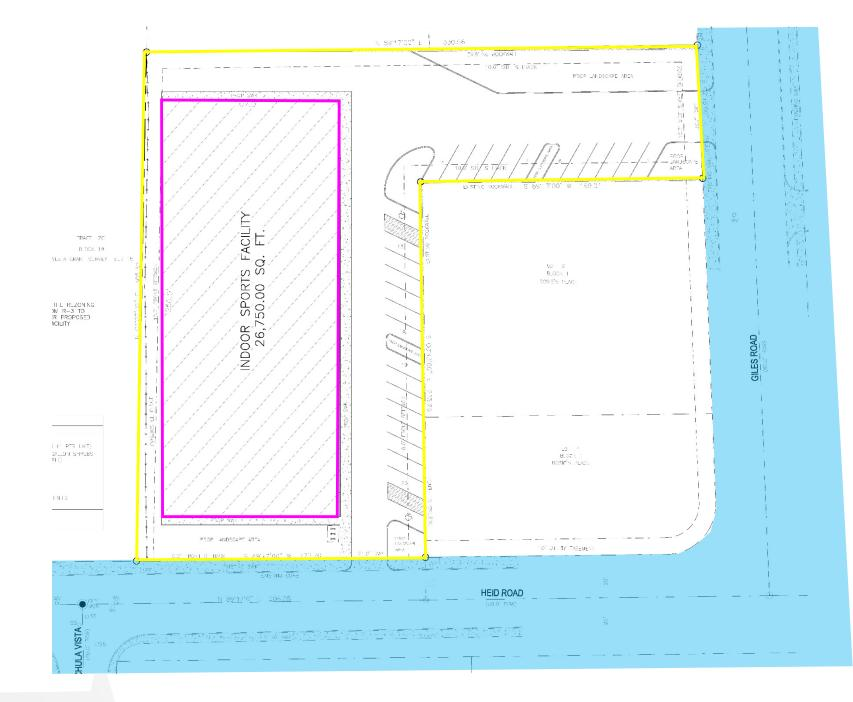


Subject Property





Conceptual Plan









Subject Property



Surrounding Development



۱۸

Ν BRAND BRANK PH SEALST PLY











Public Input

- Notices were mailed to property owners within 300 feet on October 23, 2024.
- The Planning Division has received one (1) phone call in support and one (1) phone call in opposition.







Recommendation

- Staff recommends **Approval with Conditions** of the rezoning request.
- CPC recommends Approval (8-0) with Conditions of the rezoning request



Mission

Deliver exceptional services to support a high quality of life and place for our community

Vision

Develop a vibrant regional economy, safe and beautiful neighborhoods and exceptional recreational, cultural and educational opportunities powered by a high performing government

☆ Values

Integrity, Respect, Excellence, Accountability, People







Subject Property

